Catalogue Indexing Table of Contents

Reference Series Name: PROV FED EA Geographic Series

Province Name: Ontario [A-L]

Census Year: 1931

Federal Electoral District Name	FED Code	Page Start Number	Page Stop Number	EA Numbers within FED
Algoma East	92	1	9	1 – 78
Algoma West also Sudbury Territorial	93	10	19	1 - 48
Brant	94	20	26	1 – 37
Brantford	95	27	35	1 – 49
Bruce North	96	36	41	1 – 34
Bruce South	97	42	48	1 – 55
Carleton – Ottawa	98	49	56	1 – 57
Cochrane also Timiskaming North (South	Refer			
154)	to			
	153			
Dufferin	99	57	64	1 – 70
Durham	100	65	69	1 – 37
Elgin West	101	70	78	1 – 46
Essex East	102	79	91	1 – 58
Essex South	103	92	98	1 – 52
Essex West	104	99	108	1 – 78
Fort William	105	109	116	1 – 45
Frontenac – Addington	106	117	125	1 - 63
Glengarry	107	126	129	1 – 31
Grenville – Dundas	108	130	138	1 - 86
Grey North	109	139	149	1 – 49
Grey South – East	110	150	157	1 - 62
Halimand	111	158	164	1 – 36
Halton	112	165	169	1 – 46
Hamilton East	113	170	185	1 – 72
Hamilton West	114	186	197	1 - 65
Hastings – Peterborough	115	198	204	1 – 55
Hastings South	116	205	217	1 – 53
Huron North	117	218	229	1 – 37
Huron South	118	230	233	1 – 57
Kenora – Rainy River	119	234	247	1 – 52

Kent	120	248	268	1 – 95
Kingston City	121	269	283	1 – 34

ONTARIO

DISTRICT:

92	ALGOMA EAST
93	ALGOMA WEST ALSO SUDBURY TERRITORIAL
94	BRANT
95	BRANTFORD CITY
96 .	BRUCE NORTH
97	BRUCE SOUTH
98	CARLETON ~ OTTAWA
153	COCHRANE ALSO TIMISKAMING
	NORTH (SOUTH 154)
99	DUFFERIN ~ SIMCOE
100	DURHAM
101	ELGIN WEST
102	ESSEX EAST
103	ESSEX SOUTH
104	ESSEX WEST
105	FORT WILLIAM
106	FRONTENAC - ADDINGTON
107	GLENGARRY
108	GRENVILLE - DUNDAS

1931

ONTARIO

DISTRICT:

,

,

109	GREY NORTH
110	GREY, SOUTH - EAST
111	HALDIMAND
112	HALTON
113	HAMILTON EAST
114	HAMILTON WEST
115	HASTINGS - PETERBOROUGH
116	HASTINGS SOUTH
117	HURON NORTH
118	HURON SOUTH
119	KENORA - RAINY RIVER
120	KENT
121	KINGSTON CITY

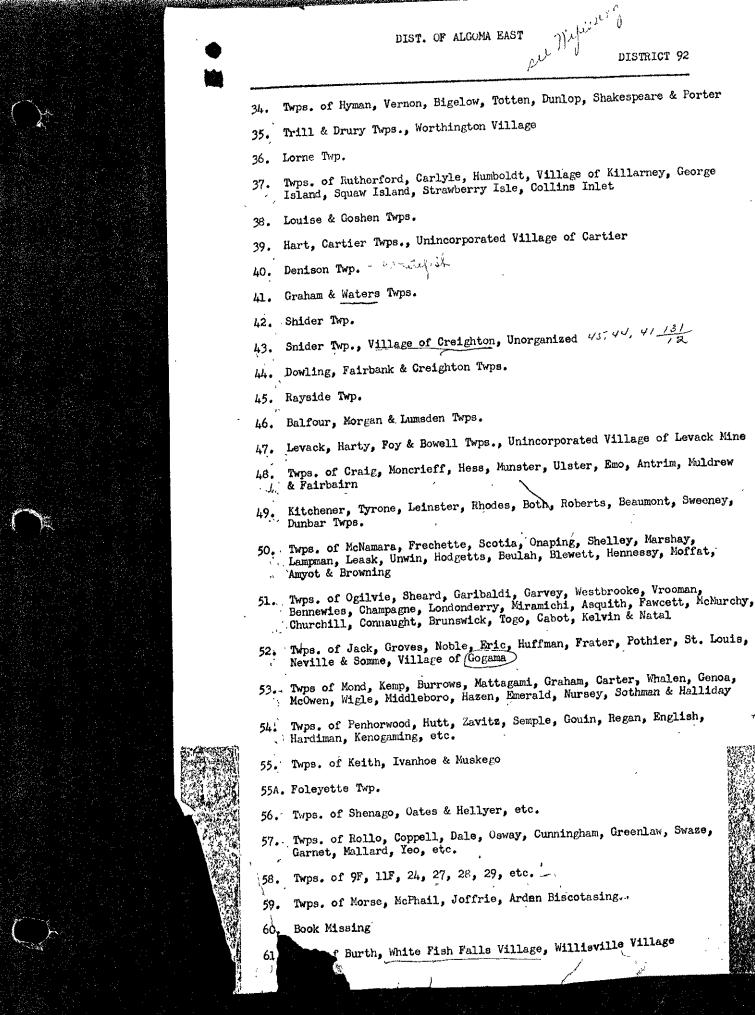
DIST. OF	ALCOMA	EAST
----------	--------	------

, d

1 . con de la sort DISTRICT 92

Assiginack Twp., Manitowaning Vill. 1. Shequindah Twp. & Vill. 21 3.44 Howland Twp. Bidwell Twp. L., Sandfield Twp. 5. Tehlumah Twp., South Baymouth 6. Carnavon Twp., Mindemoya Vill., Providence Bay 7. 8. - Billings Twp., Kagawong Vill. 9.. Campbell Twp., Spring Bay Vill. Allan Twp. 10. Gordon Twp. 11. Mills Twp. 12. 13. Burpee Twp., Elizabeth Bay 14. Earrie Island 15. Robinson & Dawson Twps., Duck Island $\mathbf{x} \in \mathcal{X}$ 16. Cockburn Island, Talsmaville Vill. 17. Lefroy Twp. i Cartan an 18. Rose & Galbraith Twps. i Alexandre 19. Twps of Morin, Otter, Gould, Haughton, Grassett, Wells, Bridgeland 20. Parkinson SAR 21. Twps. of hirkwood (Day) Gladstone, Bright and Bright Additional s ind all " 22. Thessalon East & West Twps., Little Rapids Vill. a king a 23. Nontgomery, Patton and Thompson Twps., Dean Lake Vill. ; Not .24. Twps. of Cobden, Scarfe, Striker, Mark, Long & McGiverin, Algona Mills Vill Same 25. Spragge & Esten Twps. 7 25,27,28 26. Lewis & Proctor Twps., Cutler & Kenabutch Villages 27. Sheddon Twp., Spanish Vill Victoria Twp., Malford Station Vill. 28. ¥ 29. Salter & Tennyson Twps. 4 30. Gough & May Twps. 31. Twps. of Harrow, McKinnon & Hallam \$32. Lerritt Twp., French Town Unincorporated Vill Twps. of Baldwin, Mairne Foster, Vill of Stanley & Nairn Centre

DISTRICT 92



DIST.	OF	ALGOMA	EAST
-------	----	--------	------

DISTRICT 92

۰.

	62.+	24 Book Missing
	(63.4	Blind River Town
(64.	Blind River Town
	65.	Chelmsford Town, 16, 45; 41, 47, 42,43
	66.	Gore Bay Town
	67.	Little Current Town - 3, 2, 4, 4 76
	68.	Town of Massey 29
	69.	Town of Nestorville
	70,	Town of Thessalon. 12, 17, 21
2	71.	Town of Thessalon
	72.	Town of Webbwood ²¹ $34, 27, 27, 30, 37, 33$. Town of Webbwood ²¹ $34, 27, 27, 30, 37, 33$.
	73.	Espanola Village - 32, 31, 33,54
	74.	Book Missing
	75.	Spanish River, Serpent River, Mississagi, Thessalon & Garden Indian reserves
	76. V7 ⁴ 3	Sucker Creek, dittle Current, Killarney, Collins Inlet, Sheguinah & Manitoulin Unceded Reserve
	77.	Whitefish River Reserve, Whitefish Lake
	78	West Bay, Shesbigwaning & Cockburn Island Indian Reserves
		``
t L		
14.54		
Î		
5		/

. 41

PROVINCE OF ONTARIO

92 DISTRICT OF ALGOMA EAST

Enumeration Area	
1	Comprising Assiginack Township.
2	Comprising Shequindah Township.
3	Comprising Howland Township.
4	Comprising Bidwell Township.
5	Comprising Sandfield Township.
6	Comprising Tehkumah Township South Baymouth
7	Comprising Carnarvon Township.
8	Comprising Billings Township.
9	Comprising Campbell Township.
10	Comprising Allan Township.
11	Comprising Gordon Township.
12	Comprising Mills Township.
13	Comprising Burpee Township.
14	Comprising Barrie Island.
15	Comprising Robinson and Dawson Townships and Duck Islands.
16	Comprising Cockburn Island.
17	Comprising Lefroy Township.
18	Comprising Rose and Galbraith Townships.
19	Comprising Morin, Otter, Haughton, Gould, Grassett, Wells and Bridge- land Townships.
20	Comprising Parkinson Township.
21	Comprising Kirkwood, Day, Gladstone and Bright Townships and Bright additional.
22 :	Comprising Thessalon, East and West Townships.
23	Comprising Montgomery, Patton and Thompson Townships.

PROVINCE OF ONTARIO

92 DISTRICT OF ALGOMA BAST

numeration Area	1
24	Comprising Cobden, Soarfe, Striker, Mark, McGiverin and Long Townships.
25	Comprising Spragge and Esten Townships.
26	Comprising Lewis and Proctor Townships.
27	Comprising Sheddon Township Spanish
28	Comprising Victoria Township.
29	Comprising Salter and Tennyson Townships.
30	Comprising Gough and May Townships.
31	Comprising Harrow, McKinnon and Hallam Townships.
32 73	Comprising Merritt Township except the village of Spanish River.
38	Comprising Baldwin, Nairn and Foster Townships except the village of Espancia and Station.
34	Comprising Shakespeare, Dunlop, Bigelow, Vernon, Porter, Hyman and Totten Townships and the territory west of Bigelow and Dunlop Townships in the Territorial District of Sudbury.
35	Comprising Trill and Drury Townships.
36	Comprising Lorne Townships.
37	Comprising Rutherford, Carlyle and Humboldt Townships and all that territory in Manitoulin Territorial District on the Main land together with the Islands East of Algoma Eastern Railroad.
3 8	Comprising Louise and Goshen Townships together with all adjacent unorganized Territory in the Territorial District of Sudbury.
3 9	Comprising Hart, Cartler, Ermatinger and Caseaden Townships and the territory west of these two townships and lying in the Territorial District of Sudbury.
40	Comprising Denison Township.
41	Comprising Graham and Waters Townships.
42	Comprising that part of Snider Township lying southeast of the centre of the C.P.R. Railroad track.

·, (2)

PROVINCE OF ONTARIO

92 DISTRICT OF ALGOMA EAST

Area	1
43,42	Comprising that part of the Snider Township lying northwest of the centre of the C.P.R. Railroad Track.
44	Comprising Dowling, Fairbank and Creighton Townships.
45	Comprising Rayside Township.
46	Comprising Balfour, Morgan and Lamsden Township.
47	Comprising Lovack, Harty, Foy and Bowell Townships.
48	Comprising Craig, Moncrieff, Hess, Munster, Ulster, Emo, Antrim, Muldrew and Fairbairn Townships.
49	Comprising Kitchener, Tyrone, Leinster, Rhodes, Both, Roberts, Beau- mont, Sweeney and Dunbar Townships.
50	Comprising McNamara, Frechette, Scotia, Onaping, Shelley, Marshay, Lampman, Leask, Unwin, Hodgetts, Beulah, Blewett, Hennessy, Moffat, Amyot and Browning Townships.
51	Comprising Ogilvie, Sheard, Garibaldi, Garvey, Westbrooke, Vrooman, Bennewies, Champagne, Londonderry, Miramichi, Asquith, Fawcett, McMurchy, Churchill, Connaught, Brunswick, Togo, Cabot, Kelvin and Natal Townships.
52	Comprising Groves, St. Louis, Neville, Pothier, Huffman, Eric, Frater Somme, Jack and Noble.
53	Comprising Mond, Kemp, Burrows, Mattagami, Stetham, Carter, Whalen, Genca, McOwen, Wigle, Middleboro, Hazen, Emerald, Nursey, Sothman, and Halliday Townships and that territory west of Wigle and Whalen Townships and east of McOwen and Genca Townships.
54	Comprising Hutt, Semple, Moher, Gouin, Roblin, Northrup, Regan, Hardi
	man, Penhorwood, Reeves, Oswald, Melrose, Frey, Kenogaming, Crothers, McBride, Hassard, Beemer, English and Zavitz Townships and also the unnamed Township east of Reeves. (Sewell)
55 %	Comprising Keith, Ivanhoe, and Muskego Townships.
55A	Comprising the Township of Foleyette.
56	Oates, Shenago, Sherlock, Lincoln, Lemoine, Carty, Warren, Paul, Murdock, Evans, Pinogami, Sandy, Hellyer, Biggs, and Whigham Township together with the territory lying immediately south of the above townships and north of the townships of Coppell, Newton and Dale.

(3)

PROVINCE OF ONTARIO

92 DISTRICT OF ALGOMA BAST

Enumeration Area

- 57 Comprising all that territory in the Electoral District of Algoma Rast bounded as follows: On north by the Northern boundaries of Dale. Newton, Coppell, Rollo, Raney and Grockett Townships; on the West by the boundary of the Electoral District of Algoma East and a line drawn due South from the Northwest Corner of the Township of Tooms to the boundary of the Territorial District of Sudbury; on the South by the boundary of the Territorial District of Sudbury, the Northern boundary of Faust and the southern boundaries of the townships of Cavell, Carew, Alcona, Smuts and Invergarry; on the east by the Townships of Hubbard, Faust, Vrooman, Bennewäce, Huffman, Brio, Gence and McOwen.
- 58 Comprising all that Territory in the Federal Electoral District of Algoma East bounded as follows: on the North and West by the boundary of the Federal Electoral District of Algoma East; on the South by the boundary of the Territorial District of Sudbury and on the east by the Township of Tooms and a line drawn due south from the Southwest Corner of the Township of Tooms to the boundary of the Territorial District of Sudbury.
- 59 Comprising all that territory in the Federal Electoral District of Algoma East bounded as follows: on the North by the Northern boundary of the Township of Faust and the southern boundary of the Townships of Cavell, Carew, Alcona, Smuts, Invermay, Vrooman and Westbrook; on the east by the western boundary of the Township of Hennessy, Blewett, Shelley, Onaping, Muldrew, Antrim, Ulster and Craig; on the South by the boundary of the Territorial District of Sudbury and a line drawn due west from the Southwestern Corner of the Township of Craig to the boundary of the Territorial District of Sudbury and on the West by the boundary of the Territorial District of Sudbury and the Western Boundaries of Faust and Hubbard.
- 60 Comprising all that territory in the Federal Electoral District of Algoma East bounded as follows: On the North and east by the boundaries of the Territorial District of Algoma; on the West by the boundary of the Federal Electoral District of Algoma East and on the South by Morin, Otter, Gould, Grassett, Montgomery, Scarfe, Mark, McGiverin, Esten, Proctor, Shedden, Victoria and Tennyson Townships.
- 61 Comprising all that territory along the Algoma and Eastern Railway from the Southern Limit of Merritt Township up to but not including Little Current Town.
- 62 Comprising John and Aird Islands and all the small Islands north of Manitoulin Island.

(4)

CENSUS 195

PROVINCE OF ONTARIO

92 DISTRICT OF ALGOMA EAST

Enumeration Area	
∫ 63 }24	BLIND RIVER TOWN. Comprising all that part of the Town of Blind River lying north of of the C.P.R. tracks.
64	Comprising all that part of the Town of Blind River lying south of the C.P.R. tracks.
65	CHELMSFORD Comprising the Town of Chelmsford.
66,11	GORE BAY Comprising the Town of Gore Bay.
67	LITTLE CURRENT Comprising the Town of Little Current
68	TOWN OF MASSEY Comprising the Town of Massey.
69	TOWN OF NESTORVILLE Comprising the town of Nestorville.
70	THESSALON TOWN Comprising that part of the Town of Thessalon lying west of the River.
71	Comprising that part of the Town of Thesselon lying east of the River.
72,31	WEBBWOOD TOWN Comprising the Town of Webbwood.
73,32,33	ESPANOLA VILLAGE Comprising the Village of Espanola. (Including station.)
74	SPANISH RIVER. Comprising the Village of Spanish River.
75	INDIAN RESERVES. Spanish River Indian Reserve Spanish River Serpent River Mississagi Thessalon Part of Garden River (Algoma Territorial, Algoma W.)
76	Sucker Creek Listle Current Killarney Sheg uindele Collins Inlet Manitoulin Unceded Reserve

(5)


PROVINCE OF ONTARIO

92 DISTRICT OF ALGOMA RAST

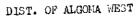
Enumeration Area	
	INDIAN RESERVES (Con.)
77	Whitefish River Reserve
78	West Bay Indian Reserve Shes beg waning Indian Reserve Corkburn Island Indian Reserve








 Nanitowik Lake & Dam Perry, Anjigami, Tabor, Hawk Jeth., Goudread, Walth Alden, Otter, Carry, Missanabie, Dalton Nills, Dalton, Lochalsh, Sand Hudson Bay Post, Wawa Lake, Head & Station GRHEEM, Sonire Per, Marce Norman Per Andre, Otter Winke, Pickellink L, Kimer, Marce K, Warde Fishon Mithom of Wards, Philice Lines Control Mark, Chapleau North, Strathean Nicholson Vill. EASTER 22. Town of Chapleau 21, Ways. 35, 36, 38, 41, 42 & Delmadge, BHLKCh 24. Twps. 35, 36, 38, 41, 42 & Delmadge, BHLKCh 25. Twp. Irving, Dana, Carney, Talnall, Price, Simpson, Sculley, Hilda Marker, Willer, Marker, Marker, Marker, New York, Will, 40, Coderrea, Mctan, Windert, Marker, Bisson, Grassett & Franz Vill., 40, Coderrea, Mctan, Windert, Marker, Bisson, Kagate Vill, 40, Coderrea, Poterbell Vill., Hayward, Fire River Vill. & Argolis Vill., Lougheed, Oatland Vill. I Stinko Toh, K. Kirker H. TR, Vanner Mctan, Karker, Chaplean Oatland Vill. Larkin, Parcuhar, Hacduff Vill. & Penthurst Vill., Marking, Franz Langdon Vill., Larkin, Parcuhar, Hacduff Vill. & Penthurst Vill., Marking, Januar, Sanguhar, Hacduff Vill. & Penthurst Vill., Marking, Januar, Sanguhar, Hacduff Vill. & Penthurst Vill., Marking, Januar, Januar	1.	Hilton Twp.
 Flummer Additional Twp. Flummer Twp. (Avdal Eank) Johnson Twp. (Desbarate) Twps. Tarbutt & Tarbutt. Additional, Maclennon Vill. Laird Twp. Nacdonald Twp., Echo Eay Vill., Sylvan Valley, Ear River Twps. Aberdeen, Kehce, Meredith, Aberdeen. Additional, Twps. Aberdeen, Kehce, Meredith, Aberdeen. Additional, Twps. Aberdeen, Kehce, Meredith, Aberdeen. Additional, Twps. Tarentorus & St. Mary's, Hiohland Firk Korah Twp. Twps. Jarvis, Pennefather & Aweres, Twps. Curtis, Whitman & Hodgins Twps. Thiley, Fisher & Herrick Unorganized Agawa, Agawa Bay - Hubwr, Algonna bentled y of the Maritowik Lake & Baa Perry, Ajdgami, Tabor, Hawk Jotn., Coudres, Want Mitter & States (States), States, States), States, States,	2.	Jocalyn Twp.
 Flurmer Twp. (Avdal Bank) Johnson Twp. (Desbarats) Twps. Tarbutt & Tarbutt, Additional, Maclennon Vill. Laird Twp. Nacdonald Twp., Echo Eay Vill., Sylvan Valley, Ear River Twps. Aberdeen, Kehoe, Meredith, Aberdeen. Additional, Twps. Aberdeen, Kehoe, Meredith, Aberdeen. Additional, Twps. Aberdeen, Kehoe, Meredith, Aberdeen. Additional, Twps. Tarentorus & St. Mary's, Hiohland Firk Korah Twp. Twps. Jarvis, Pennefather & Aweres, Twps. Curtis, Whitman & Hodgins Twps. Thiley, Fisher & Herrick Unorganized Agawa, Agawa Bay - Hubbur, Algo-max tuntlet , W.B.P. Midson Bay Post, Wawa Lake, Head & Station Challe Scatter, New York, Market Mar	3.	St. Joseph Twp., Richards Laning Vill.
 Johnson Twp. (Desbarats) Twps. Tarbutt & Tarbutt, Additional, Maclennon Vill. Laird Twp. Kaodonald Twp., Echo Eay Vill., Sylvan Valley, Ear River Twps. Aberdeen, Kehoe, Herodith, Aberdeen. Additional, Twps. Aberdeen, Kehoe, Herodith, Aberdeen. Additional, Twps. Tarentorus & St. Mary's, Hiohland Fork Korah Twp. Twps. Jarvis, Pennofather & Aweres, Twps. Prince, Parke & Awence Twps. Curtis, Whitman & Hodgins Twps. Curtis, Whitman & Hodgins Twps. Curtis, Whitman & Hodgins Twps. Thiley, Fisher & Herrick Twps. Thiley, Fisher & Herrick Unorganized, Steep Hill Falls, Napte Jotn., Nichipicoten River, 9 for Nantovik Lake & Dea Perry, Anjdami, Tabor, Mawk Stat., South States, Name Adden, Otter, Carry, Missanabie, Estate Maria, Maria Maria, Maria	4.	Plummer Additional Twp.
 Twps. Tarbutt & Tarbutt. Additional, Maclennon Vill. Laird Twp. Macdonald Twp., Echo Day Vill., Sylvan Valley, Far River Twps. Aberdeen, Kehoe, Meredith, Aberdeen. Additional, Twps. Aberdeen, Kehoe, Meredith, Aberdeen. Additional, Twps. Tarentorus & St. Mary's, Hichland Fork Korah Twp. Twps. Jarvis, Pennefather & Aweres, Twps. Prince, Parke & Awence Twps. Curtis, Whitman & Hodgins Twps. VanKoughnet, Fenwick, Haviland & Tupper Twps. Thley, Fisher & Herrick Unorganized Agawa, Agawa Bay - Houbork, Alg-max footled y of the Mail Science of the Science of t	5.	Plumer Tup. Rydal Bank)
 Laird Twp. Nacdonald Twp., Echo Eay Vill., Sylvan Valley, Ear River Twps. Aberdeen, Kehoe, Meredith, Aberdeen. Additional, Twps. Aberdeen, Kehoe, Meredith, Aberdeen. Additional, Twps. Tarentorus & St. Hary's, Hichland Firk Korah Twp. Twps. Jarvis, Pennofather & Aweres, Twps. Durvis, Vennofather & Aweres, Twps. Ourtis, Whitman & Hodgins Twps. Curtis, Whitman & Hodgins Twps. Tilley, Fisher & Herrick Unorganized Agawa, Agawa Eay - Hubbul, Alg-max burtlel y M.B.A. Maitowik Lake & Dai: Pervy, Anjigami, Tabor, Hawk Jotn., Coudreau, Wam Alden, Otter, Carry, Missanable, Daiton Mills, Daiton, Loodnah, Sand I Hudson Eay Post, Wawa Lake, Head & Station Childs and Schward Mark June, 199, 33, 35, 36, 37, Gailagher, Chapleau North, Strathean Michelson Vill. & 205 Fish Town of Chapleau 21 (344 V) Twps. 35, 36, 38, 41, 42 & Delmadge, BULAC M. Twp. Jrving, Dana, Carney, Tahall, Price, Simpson, Sculley, Hilds The Michelson, June, Carney, Tahall, Price, Simpson, Sculley, Hilds The Michelson, June, Carney, Tahall, Price, Simpson, Sculley, Hilds The Michelson, Happerstein Michelson, Mille, East VIII, et Michelson, Mark Mark Mark Mark Michelson, June, Carney, Tahall, Price, Simpson, Sculley, Hilds The Michelson, Happerstein Michelson, Michelson, Mille, Michelson, Mark Mark Michelson, Mark Michelson, Kapperstein Michelson, Michelso	6.	Johnson Twp. (Desbarats)
 Nacdonald Twp., Echo Eav Vill., Sylvan Valley, Ear River Twps. Aberdeen, Kehoe, Meredith, Aberdeen. Additional, Twps. Tarentorus & St. Hary's, Hichland Firk Korah Twp. Twps. Jarvis, Pennofather & Aweres, Twps. Prince, Parke & Awence Twps. Curtis, Whitman & Hodgins Twps. VanKoughnet, Fenwick, Haviland & Tupper Twps. Tilley, Fisher & Herrick Unorganized Agawa, Agawa Bay - Hubert, Alg-max bentist v Mtl. f. Maritowik Lake & Daw Perry, Anjigani, Tabor, Hawk Jotn., Coudreau, Wan Aden, Otter, Carry, Missanabie, Dalton, While Mc. Maritowik Lake & Daw Perry, Missanabie, Dalton, While W. Saward Prost, Wawa Lake, Head & Station (MHEE m., South Constant, Stander Marker Mark	7•	Twps. Tarbutt & Tarbutt, Additional, Maclennon Vill.
 Twps. Aberdeen, Kehce, Meredith, Aberdeen. Additional, Twps Tarentorus & St. Mary's, Hichland Firk Korah Twp. Twps. Jarvis, Pennefather & Aweres, Twps. Curtis, Whitman & Hodgins Twps. VanKoughnet, Fenwick, Haviland & Tupper Twps. Tilley, Fisher & Merrick Unorganized Agawa, Agawa Bay - Hubber, Alganna benteal y d. B. A. Maitowik Lake & Dan Ferry Anjigrani, Tabor, Hawk Jotn., Goudreau, Wanc Alden Otter, Garry, Missanabie, Dalton Wills, Balton, Lochalsh, Sand T. Hudon Bay Pott, Maya Lake, Head & Station of Smith Kerry, Wassanabie, Dalton Wills, Balton, Lochalsh, Sand T. Hudon Bay Pott, Maya Lake, Head & Station of Smith Kerry, Wassanabie, Dalton Wills, Balton, Lochalsh, Sand T. Hudon Bay Pott, Maya Lake, Head & Station of Smith Kerry, Wassanabie, Dalton Wills, Balton, Lochalsh, Sand T. Hudon Bay Pott, Maya Lake, Head & Station of Smith Kerry, Wassanabie, Dalton Wills, Balton, Lochalsh, Sand T. Hudon Bay Pott, Maya Lake, Head & Station of Smith Kerry, Wassanabie, Dalton Wills, Kalton Condrem, Ward Maya Maya, Maya Lake, Head & Station of Smith Kerry, Wassanabie, Dalton Wills, Jaket Maya Maya, Jaket Maya Jake, Head & Station of Smith Kerry, Wassanabie, Market Maya Jake, Head & Station of Smith Kerry, Wassanabie, Market Maya Jake, Head & Station of Smith Kerry, Wassanabie, Market Maya Jaket, Maya Jaket, Maya Jaket, Maya Jaket, Maya Jaket, Head & Station of Smith Kerry, Wassanabie, Jaket Maya Jaket, Head & Station of Chapleau North, Stratheau Nicholson Vill. & EASTFR Town of Chapleau 21, Jaket Maya Jaket, Market Maya Jaket, Maya Jaket, Head & Station, Kerry, Market, Jaket Maya Jaket, Head Maya Jaket, Heada Jaket, Ja	8.	Laird Twp.
 Twps. Aberdeen, Kehce, Meredith, Aberdeen. Additional, Twps Tarentorus & St. Mary's, Hichland Firk Korah Twp. Twps. Jarvis, Pennefather & Aweres, Twps. Curtis, Whitman & Hodgins Twps. VanKoughnet, Fenwick, Haviland & Tupper Twps. Tilley, Fisher & Merrick Unorganized Agawa, Agawa Bay - Hubber, Alganna benteal y d. B. A. Maitowik Lake & Dan Ferry Anjigrani, Tabor, Hawk Jotn., Goudreau, Wanc Alden Otter, Garry, Missanabie, Dalton Wills, Balton, Lochalsh, Sand T. Hudon Bay Pott, Maya Lake, Head & Station of Smith Kerry, Wassanabie, Dalton Wills, Balton, Lochalsh, Sand T. Hudon Bay Pott, Maya Lake, Head & Station of Smith Kerry, Wassanabie, Dalton Wills, Balton, Lochalsh, Sand T. Hudon Bay Pott, Maya Lake, Head & Station of Smith Kerry, Wassanabie, Dalton Wills, Balton, Lochalsh, Sand T. Hudon Bay Pott, Maya Lake, Head & Station of Smith Kerry, Wassanabie, Dalton Wills, Balton, Lochalsh, Sand T. Hudon Bay Pott, Maya Lake, Head & Station of Smith Kerry, Wassanabie, Dalton Wills, Kalton Condrem, Ward Maya Maya, Maya Lake, Head & Station of Smith Kerry, Wassanabie, Dalton Wills, Jaket Maya Maya, Jaket Maya Jake, Head & Station of Smith Kerry, Wassanabie, Market Maya Jake, Head & Station of Smith Kerry, Wassanabie, Market Maya Jake, Head & Station of Smith Kerry, Wassanabie, Market Maya Jaket, Maya Jaket, Maya Jaket, Maya Jaket, Maya Jaket, Head & Station of Smith Kerry, Wassanabie, Jaket Maya Jaket, Head & Station of Chapleau North, Stratheau Nicholson Vill. & EASTFR Town of Chapleau 21, Jaket Maya Jaket, Market Maya Jaket, Maya Jaket, Head & Station, Kerry, Market, Jaket Maya Jaket, Head Maya Jaket, Heada Jaket, Ja	, 9• ,	Macdonald Twp., Echo Bay Vill., Sylvan Valley, Bar River
 Korah Twp. Twps. Jarvis, Pennefather & Aweres, Twps. Prince, Parke & Awence Twps. Curtis, Whitman & Hodgins Twps. Curtis, Whitman & Hodgins Twps. Curtis, Whitman & Hodgins Twps. Caudét, Deroche, Shields & Marne Twps. Vankoughnet, Fenwick, Haviland & Tupper Twps. Vankoughnet, Fenwick, Haviland & Tupper Twps. Tilley, Fisher & Herrick Unorganized Agawa, Agawa Bay - Hubbert, Algennes bentled y M. B. M. Mill 2012 Unorganized, Steep Hill Falls, Naopie Jetn., Nichipicoten River, y F. M. Nanttowik Lake & Das. Perry, Anjigani, Tabor, Hawk Jotn., Goudreau, Wang Alden, Otter, Carry, Missenabie, Dalton Nills, Dalton, Lochalsh, Sand I Hudson Bay Post, Wawa Lake, Head & Station CHIEFEN., Sourt Primer Print Physeum Phile 2012, 1998 (2012) Unorganized, Twps. 33, 35, 36, 37, Vallagher, Chapters Phile Lission Phile Philes (2012) Unorganized, Twps. 33, 35, 36, 37, Vallagher, Chapters Phile Lission Phile Philes (2012) Unorganized, Twps. 33, 55, 36, 37, Vallagher, Chapters (2012) Unorganized, Twps. 33, 55, 36, 37, Vallagher, Chapters (2012) Unorganized, Twps. 33, 55, 36, 37, Vallagher, Chapters (2012) Unorganized, Twps. 33, 55, 36, 37, Vallagher, Chapters (2012) Unorganized, Twps. 33, 55, 36, 37, Vallagher, Chapters (2012) Unorganized, Twps. 74, 1000, Carasett & Franz Vill 26, Station (2012) Unorganized, Phile Phile Phile Phile Philes (2012) Twps. 35, 36, 38, 41, 42 & Delnadge, BUAACC h Twp. Irving, Dana, Carney, Talnall, Price, Simpson, Sculley, Hilda Tanti, Proceenridge, 60, Oxenson, Crassett & Franz Vill 26, Station (2012) Twp. Annadom, Lapuskasing, Chase Munder, Miller (2012) Twp. Annadom, Lapuskasing, Chase Vill & Agate Vill., 40, Coderrei, Fotter (2011) Twp. Franz, Oa Vill., Norris Vill.,		
 Twps. Jarvis, Pennefather & Aweres, Twps. Prince, Parke & Awence Twps. Curtis, Whitman & Hodgins Twps. Curtis, Whitman & Hodgins Twps. Gaudét, Deroche, Shields & Marne Twps. VanKoughnet, Fenwick, Haviland & Tupper Twps. Tilley, Fisher & Herrick Unorganized Agawa, Agawa Bay - Hubbat, Algennas bentled y St. B. A. Mark 2020. Unorganized, Steep Hill Falls, Nacpie Jotn., Michipicoten River, 97 F. M. Battovik Lake & Daw Perry, Anjigani, Tabor, Hawk Jotn., Goudreau, Wand Alden, Otter, Carry, Missanabie, Dalton Mills, Dalton, Lochalsh, Sand I. Hudson Bay Post, Wawa Lake, Head & Station Conferm, Science J. Marker, Michipicoten River, 97 F. Marker, Michipicoten, Karry, Missanabie, Dalton Mills, Dalton, Lochalsh, Sand I. Hudeon Bay Post, Wawa Lake, Head & Station Conferm, Goudreau, Wand Alden, Otter, Carry, Missanabie, Dalton Mills, Dalton, Lochalsh, Sand I. Moorganized, Twps. 35, 35, 36, 37, Jailagher, Chapleau North, Strathear Nicholson Vill. EMSTER Town of Chapleau 21, 3344 Twps. 35, 36, 38, 41, 42 & Delmadge, BD448 h Twps. 35, 36, 38, 41, 42 & Delmadge, BD448 h Twps. 35, 36, 38, 41, 42 & Delmadge, BD448 h Twp. Irving, Dana, Carney, Talnall, Price, Simpson, Sculley, Hilda Televille, Wildoff, Willage, Songer, Sculley, Hilda Televille, Willage, Mille, Mille, Colerrely, Peterbell Vill., Mayard, Pirce River, Wille, Argolis Vill., Alameta, Mille, 2000, Swanson, Grassett & Franz Vill, 40, Coderrely, Peterbell, Vill, Margard, Pirce River VIll. & Argolis Vill., Lougheed, Catland Vill., Larkin, Parquhar, Kachurat, TR, Waakhamata, Mille, 2000, Swanson, Chassett & Argolis Vill., Coderrely, Catland, Vill., Larkin, Parquhar, Kachurat, TR, Waakhamata, Mille, 2000, Swanson, Grassett & Franz Vill., 40, Coderrely, Peterbell, Vill., Kachurat, K. Micharder L.	ш.`\	Twps Tarentorus & St. Mary's, Hichland Fark
 14. Twps. Prince, Parke & Awence 15. Twps. Curtis, Whitman & Hodgins 16. Twps. Gaudét, Deroche, Shields & Marne 17. Twps. VanKoughnet, Fenwick, Haviland & Tupper 18. Twps. Tilley, Fisher & Herrick 19. Unorganized Agawa, Agawa Bay - Hubert, Algonos butted i M.B.A. will start 20. Unorganized, Steep Hill Falls, Macpie Jotn., Michipicoten River, 9 F M Nanitowik Lake & Daw Perry, Anjigami, Tabor, Hawk Jotn., Coudreau, Wan Alden, Otter, Carry, Missanabie, Dalton Nills, Dalton, Lochalsh, Sand I Hudson Bay Post, Mawa Lake, Head & Station & Ander, Smirk M. Swirk M. States (M. Start, J. Weith, K. K. K. States and States a	12.	, Korah Twp.
 Twps. Curtis, Whitman & Hodgins Twps. Gaudét, Deroche, Shields & Marne Twps. VanKoughnet, Fenwick, Haviland & Tupper Twps. VanKoughnet, Fenwick, Haviland & Tupper Twps. Tilley, Fisher & Herrick Unorganized Agawa, Agawa Bay - Hubert, Algernas bentled y H.B.M. wile 8522 Unorganized, Steep Hill Falls, Nacpie Jotn., Michipicoten River, 9 F.M. Manitovik Lake & Dan Perry Anjigami, Tabor, Hawk Jotn., Goudreau, Wand Alden, Otter, Carry, Missanabie, Dalton Mills, Dalton, Lochalsh, Sand I Hudson Bay Post, Wawa Lake, Head & Station Smith M. M. Mart Hawre Mark and M. S. 35, 35, 36, 37, Jallagher, Chapleau North, Strathean Nicholson Vill. EMS TER Town of Chapleau 21 (1998) Twps. 35, 36, 38, 41, 42 & Delmadge, BMLKC M Twps. 35, 36, 38, 41, 42 & Delmadge, BMLKC M Twp. Irving, Dana, Carney, Talnall, Price, Simpson, Sculley, Hilda Prockenridge, 60, Swanson, Grassett & Franz Vill. 426 (Support, 14) (1000, Miller, 1998 Twp. Anondson, Inaugasing, Chassett & Franz Vill. 426 (Support, 14) (1000, Miller, Mille	13.	Twps. Jarvis, Pennefather & Aweres,
 Twps. Gaudét, Deroche, Shields & Marne Twps. VanKoughnet, Fenwick, Haviland & Tupper Twps. Tilley, Fisher & Herrick Unorganized Agawa, Agawa Bay - Hubert, alg-max bentual y H.B.R. with Estantiation of the standard state of the state	14.	Twps. Prince, Parke & Awence
 Twps. Vankoughnet, Fenwick, Haviland & Tupper Twps. Tilley, Fisher & Herrick	15.	Twps. Curtis, Whitman & Hodgins
 Twps. Tilley, Fisher & Herrick	16.	Twps. Gaudét, Deroche, Shields & Marne
 Unorganized Agawa, Agawa Bay - Hubert, algomas bented y M.B.A. mile 8522 Unorganized, Steep Hill Falls, Nacpie Jotn., Nichipicoten River, 9 F.M. Nanitowik Lake & Dam Perry, Anjigami, Tabor, Hawk Jotn., Goudreau, Wann Alden, Otter, Carry, Missanabie, Dalton Nills, Dalton, Lochalsh, Sand I Hudson Bay Post, Wawa Lake, Head & Station, CRHEE M., Source R., Marker, Marker, Marker, Missanabie, Jakton, CRHEE M., Shire R., Marker, Ma	17.	Twps. Vankoughnet, Fenwick, Haviland & Tupper
 Unorganized, Steep Hill Falls, Nacpie Jotn., Michipicoten River, 9 F Manitowik Lake & Daw Perry, Anjigami, Tabor, Hawk Jotn., Goudreau, Wand Alden, Otter, Carry, Missanabie, Dalton Mills, Dalton, Lochalsh, Sand H Hudson Bay Post, Wawa Lake, Head & Station GRNEE M., Smirk Province Provide Action of the Mile Station of Chapter and Net Mile Station of Chapter and the Mile State of the Mile State and the Mile State of the State of the State of the Mile State of the Mile State of the Mile State of the Mile State of the State of the Mile State of the	18	Twps. Tilley, Fisher & Herrick
 Unorganized, Steep Hill Falls, Nacpie Jotn., Michipicoten River, 9 F Manitowik Lake & Daw Perry, Anjigami, Tabor, Hawk Jotn., Goudreau, Wand Alden, Otter, Carry, Missanabie, Dalton Mills, Dalton, Lochalsh, Sand H Hudson Bay Post, Wawa Lake, Head & Station GRNEE M., Smirk Province Provide Action of the Mile Station of Chapter and Net Mile Station of Chapter and the Mile State of the Mile State and the Mile State of the State of the State of the Mile State of the Mile State of the Mile State of the Mile State of the State of the Mile State of the	19.	Unorganized Agawa, Agawa Bay - Hubert, alg-mas bential y H. B. Aly
 Town of Chapleau 2! ^{34A4} Twps. 35, 36, 38, 41, 42 & Delmadge, BHLKeh Twp. Irving, Dana, Carney, Talnall, Price, Simpson, Sculley, Hilda Treckenridge, 60, Swanson, Grassett & Franz Vill. 426 G. R. D. 100, 7.3 Trockenridge, 60, Swanson, Grassett & Franz Vill. 426 G. R. D. 100, 7.3 Twp. Amundson, hapuskasing, Eleas Vill & Agate Vill., 40, Coderres, Peterbell Vill., Hayward, Fire River Vill. & Argolis Vill., Lougheed, Oatland Vill. I SLING TOALK, M. RIKKMILL 7R, VERHAMETA, C. Twp. Franz, Oba Vill., Norris Vill., Albany Forks Vill., Talbot, Haith Langdon Vill., Larkin, Parguhar, Hacduff Vill. & Penthurst Vill., Malls, Heswabin Vill., Lascelles, Hair, Templeton, Horsey Vill. & Haith 	20.	Unorganized, Steep Hill Falls, Macpie John., Michipicoten River, 9 F ALLS Manitowik Lake & Dam Perry, Anjigami, Tabor, Hawk John., Goudreau, Wanda, Alden, Otter, Carry, Missanabie, Dalton Mills, Dalton, Lochalsh, Sand Lake, Hudson Bay Post, Wawa Lake, Head & Station, CRHEET, Smith Physical Annate John More new on peochastic Station, CRHEET, Smith Physical John More new of Market, Philippic Station, Station Chapter, Market Data Market Market, Market Min, Fricket Hable, Kimit R, Builty Ersk Option, Market Bart, The State Station, Station Chapter, Chapter Market, Station Market, Twps. 33, 35, 36, 37, Jallagher, Chapleau North, Strathearn &
 Twps. 35, 36, 38, 41, 42 & Delmadge, BHLKeh Twp. Irving, Dana, Carney, Talnall, Price, Simpson, Sculley, Hilda Tree Brockenridge, 60, Swanson, Grassett & Franz Vill. 4-26 G. R. Durach, T. J. M. 1666, M. 1997, 123, Matheward, T. J. M. 1666, Mathematical Mathematical Science, N. 1907 123, Mathematical NANA Case J. Twp. Amundson, hapuskasing, Eleas Vill, & Agate Vill., 40, Coderres, Peterbell Vill., Hayward, Fire River Vill. & Argolis Vill., Lougheed, Oatland Vill. I SLING TOAL N., KIRKWALL TR, VERHAMMETA, C. 1997, 200, Franz, Oba Vill., Norris Vill., Albany Forks Vill., Talbot, Haith Langdon Vill., Larkin, Parguhar, Hacduff Vill. & Penthurst Vill., Mathematical Science, Hair, Templeton, Horsey Vill. & Haith Cardina Science, Hair, Templeton, Horsey Vill. & Haith Cardina Science, Market Market, New York, Science, Market, Science, Science, Science, Science, Science, Science, Market, J. Science, Market, Science, Kardet, Science, Kardet, Science, Scie	22	
 Twp. Irving, Dana, Carney, Talnall, Price, Simpson, Sculley, Hilda Tree Brockenridge, 50, Swanson, Grassett & Franz Vill. 4-26 G. R. Diroch, F. M. 1986, Moth Marser, N. 1967 14.5, Middale A. NHN Call, Mc Ted., Wildele Middele, Moth Marser, N. 1967 14.5, Middale A. NHN Call, Mc Ted., Wildele Marser, R. 1967 14.5, Middale A. NHN Call, Mc Ted., Wildele Marser, R. 1967 14.5, Middale A. NHN Call, Mc Ted., Will, Raymard, Fire River Vill. & Agate Vill., 40, Coderres, Peterbell Vill., Hayward, Fire River Vill. & Argolis Vill., Lougheed, Oatland Vill. I SLING TOALK, W. RICKMALL, TR., WAARH MARTAL C. Twp. Franz, Oba Vill., Norris Vill., Albany Forks Vill., Talbot, Haith Langdon Vill., Larkin, Parguhar, Hacduff Vill. & Penthurst Vill., Marser, Malls, Meswabin Vill., Lascelles, Hair, Tenpleton, Horsey Vill. & Haith C. S. Dung, Vince M. S. 1, 974 	6	40 ⁴¹
 Twp. Amendson, Lapuskasing, <u>Elsas Vill</u> & Agate Vill., 40, Coderre, Peterbell Vill., Hayward, Fire River Vill. & Argolis Vill., Lougheed, Oatland Vill. I SLING TON N. NIRICMALL TR. DEMERIMPIN C. Twp. Franz, Oba Vill., Norris Vill., Albany Porks Vill., Talbot, Harkin Langdon Vill., Larkin, Parquhar, Hacduff Vill. & Penthurst Vill., Harkin Malls, Heswabin Vill., Lascelles, Hair, Templeton, Horsey Vill. & Harkin 	24.	Twp. Irving, Dana, Carney, Talnall, Price, Simpson, Sculley, Hilda
Langdon Vill., Larkin, Parguhar, Hacduff Vill. & Penthurst Vill., Main Malls, Heswabin Vill., Lascelles, Hair, Templeton, Horsey Vill. & Here		Twp. Amendson, hapuskasing, Elsas Vill, & Agate Vill., 40, Coderrey, Peterbell Vill., Hawward, Fire River Vill. & Argolis Vill., Lougheed, Fire
Malls, Meswabin Vill., Lascelles, Hair, Templeton, Horsey Vill. & Harr	26.	Twp. Franz, the Vill., Norris Vill., Albany Forks Vill., Talbot, Harting,
27. Town of Bruce Lines, 4, 5, 6, 97 28. 45, 12, Sault Ste Larie City Hard One, 46, 47, 14,11,13 X (Brother 29. Sault Ste. Marie City Hard One		Langdon Vill., Larkin, Farguhar, Hacduff Vill. & Penthurst Vill., 1998, Malls, Heswabin Vill., Lascelles, Hair, Templeton, Horsey Vill. & Hare Vill
28.45, 12, Sault Ste Larie City Hard One, 46, 47, 14,11,13 X (Photothe 29. Sault Ste. Marie City Hard One	27.	Town of Bruce Lines, 4, 5, 6, 92
29. Sault Ste. Harie City Hard One	28	-45, 12, Sault Ste Larie City Ward One, 16, 47, 14,11,13 X (7)
	29.	Sault Ste. Marie City Mard One



3	0. S	ault	Ste.	Marie	e Citj	y Ward	1 One
3	1. S	ault	Stø	Marie	City	Ward	Тио
3	2. S	ault	Ste	Marie	City	Ward	Тwo
3	3. S	ault	Ste	harie	City	Ward	Two
3	4. S	ault	Ste	Marie	City	hard	Three
3	5. S	ault	Ste	Marie	City	Ward	Three
3	6. S	ault	Ste	Harie	City	Ward	Three
3	7. S	ault	Ste	liarie	City	ward	Four
3	8. S	ault	3te	barie	City	ward	Four
3	9. S	ault	Ste	Marie	City	Ward	Four
4	0. S	ault	Ste	Farie	City	Ward	Four
4	1. S	Sault	Ste	Marie	City	ward	Five
4	2. S	ault	Ste	Narie	City	Ward	Five
4	3. S	Bault	Ste	Marie	City	Ward	Five
4	4. '8	Sault	Ste	Marie	City	ward	Six
4	.5. S	ault	Ste	Marie	City	Ward	Six
4	.6, 0	larder	n Riv	ver.Ind	lian I	leser	ve, Goulais Bay Heserve, Batchawana Reserve
4	- W , C	hite Logana	Rive 1, El 1ne,	ar, Fol Lsas, Na T <u>in</u> min	Leyet	, Woma a. Loi	hapleau Indian Agency, Missanabi, Nipigon, an Hiver, Oba, Feterbell, Franz, Biscotasing, ry Lac, Grassett, Montzambet, Smooth Rock Falls, Sturgeon Falls, Amyot, Tatnas, Nicholsons,
4	8. F	filtor	ı Bea	ach Vi	11.		, ,



PROVINCE OF ONTARIO

93 DISTRICT OF ALGONA WEST

Enumeration Area	
1	Comprising Hilton Township and adjacent islands.
2	Comprising Jocelyn Township and adjacent islands.
3	Comprising St. Joseph's Township.
4	Comprising Plummer Additional Township and adjacent islands.
5	Comprising Plummer Township.
6	Comprising Johnson Township and adjacent islands.
7	Comprising Tarbutt and Tarbutt additional Townships and adjacent islands.
8	Comprising Laird Township.
9	Comprising MacDonald Township.
10	Comprising Meredith, Aberdeen, McMahon, Chesley Additional and Kehoe Townships.
11	Comprising Tarentorus and St. Mary's Townships.
12	Comprising Korah Township.
15	Comprising Chesley, Gilmour, Anderson, Jarvis, Duncan, Aweres and Pennefather Townships.
14	Comprising Dennis, Prince, Parke and Awenge Townships.
15	Comprising Curtis, Whitman and Hodgins Townships.
	Comprising Gaudette, Deroche, Shields, and Marne Townships and all the territory east of the Township of Marne and Gaudette and lying in the Electoral District of Algoma West.
17	Comprising Vankoughnet, Fenwick, Kars, Ley, Haviland, Tupper and Archibald Townships.
18	Comprising Tilley, Fisher, Herrick, Ryan and Palmer Townships.
	Comprising all the points on the Algoma Central and Hudson Bay Railway from the northern boundary of the Township of Marne to and including Agawa. Also including all the territory east and west of the Railway lying in the Federal Electoral District of Algoma West.

PROVINCE OF ONTARIO

93 DISTRICT OF ALGOMA WEST

Enumeration

Area

- 20 Comprising points on the Algoma Central and Hudson Bay Railway from but not including Agawa to a line drawn due west from the northwest corner of the Township of Rennie to the western boundary of the Federal Electoral District of Algoma West, also including all the territory east and west of the said Railway lying in the Territorial District of Algoma and the Federal Electoral District of Algoma West, also points on the Canadian Pacific Railway in this enumeration area.
- 21 Comprising all the territory south of the Townships of Collins, Pattison, Raoine, Mageau, Ramsden, Buckland, Delmage and the unmamed township west of Delmage, lying in the Territorial District of Sudbury and the Federal Electoral District of Algoma West excepting the Town of Chapleau. Nicholson
- 22 Comprising the town of Chapleau.
- 23 Comprising all that territory lying in the Territorial District of Sudbury and the Federal Electoral District of Algoma West, north of a line drawn due west from the southeast corner of the Township of Collins to the Western boundary of said Territorial District of Sudbury.
- 24 Comprising all that territory north of Townships of Baltic, Leeson, Rennie, Meath, Glasgow and a line drawn due west from the northwest corner of the Township of Glasgow to the boundary of the Federal Electoral District of Algona West; West of the townships of Kildare, Conking, Hayward and Puskuti; south of the Townships of Beaton, Lipton, Derry Hawkins, Walls and Minnipuka.
- 25 Comprising all that territory in the Federal Electoral District of Algoma West bounded as follows: On the north and east by the boundaries of Federal Electoral District of Algoma West; on the south by the boundary of the Territorial District of Algoma and on the west by the Townships of Abigo, Neboatick, Hook, Legge, Minnipuka and Felletier.
- 26 Comprising all that territory in the Federal Electoral District of Algoma West bounded as follows: On the West, north and east by the boundary of the Federal Electoral District of Algoma West and the townships of Doherty and Byng and on the south by the southern boundaries of the Townships of Minnipuka, Walls, Hawkins, Derry, Lipton and Beaton, FRANZ TWR. OBA VILLAGE
- 27 Comprising the Town of Bruce Mines.







PROVINCE OF ONTARIO

93 DISTRICT OF ALGOMA WEST

Enumeration Area

SAULT STE MARIE CITY

WARD ONE.

- 28-45 12 Polling Division No. 1:-Bounded on the south by the S. Mary's River; bounded on the east by the easterly limits of the City of Sault Ste Marie; bounded on the west by the easterly limits of Upton Road, thence northerly from Edward Street between lots 89 and 90 Upton Subdivision and crossing Wellington Street between lots 7 and 8, Township St. Mary's Concession 2, to the southerly limit of the Canadian Pacific Railway Company's right-of-way, thence easterly slows the said right-of-way to the easterly limit of Pine Street, thence north on Pine Street to McNabb Street; bounded on the north by the northerly limits of the City of Sault Ste. Marie. Polling Division No. 2:-Bounded on the south by the St. Mary's River; bounded on the east by the westerly limit of Upton Road to Edward Street, thence between lots 89 and 90 Upton Subdivision and crossing Wellington Street between lots 7 and 8, Township of St. Mary's, Concession 2, to the southerly limit of the Canadian Pacific Railway Company's right-of-way; bounded on the west by the easterly boundary of Lucy Terrace, Kohler Street and the dividing line between lots 8 and 9, Concession 2, Township of St. Mary's bounded on the north by the southerly limit of the Canadian Pacific Railway Company's right-of-way.
 - Polling Division No. 3:-Bounded on the south by the St. Mary's River; bounded on the east by the westerly limit of Lucy Terrace, Kohler Street, and the dividing line between lots 8 and 9, Concession 2, Township Sto Mary's; bounded on the north by the southerly limit of the Canadian Pacific Railway Company's right-of-way; bounded on the west by the easterly limit of Woodward Avenue and Church Street (North of Wellington Street.) Polling Division No 4:-Bounded on the south by the St. Mary's River; bounded on the north and east by the westerly limit of Woodward Avenue and Church Street (North of Wellington Street) bounded on the west by the easterly limit of Pim Street.
- Polling Division No. 5:-Bounded on the south by the northerly limit of the right-of-way of the Canadian Pacific Railway Company, bounded on the east by the westerly limit Pine Street; bounded on the north by the northerly limits of the City of Sault Ste Marie; bounded on the west by the easterly limits of Pim Street.

29

30

(3)

PROVINCE OF ONTARIO

93 DISTRICT OF ALGOMA WEST

Enumeration

Area

SAULT STE MARIE CITY

WARD TWO

- S1 Polling Division No. 6:-Bounded on the south by the southerly limit of the right-of-way of the Canadian Pacific Railway Company; bounded on the east by the easterly limit of Pim Street; bounded on the north and west as follows: Commencing at the intersection of the easterly limit of Pim Street with the northerly limit of MoNabb Street, thence westerly and along the northerly limit of MoNabb Street to the easterly limit of Gladstone Avenue to the northerly limit of MoDonald Street, thence westerly and along the northerly limit of MoDonald Street to the easterly limit of Fauquier Avenue to the southerly limit of the High School grounds, thence westerly and along the southerly limit of the High School grounds to the easterly limit of Trelawne Avenue, thence southerly and along the easterly limit of Trelawne Avenue and Trelawne Avenue produced southerly to the southerly limit of the right-of-way of the Canadian Pacific Railway Company.
- 32 Polling Division No. 7:-Bounded on the south by the northerly limit of Queen Street; bounded on the east by the westerly limit of Pim Street; bounded on the north by the southerly boundary of the C.P.Ry. right-of-way; bounded on the west by the easterly limit of Fauguier Averue thence along the southerly limit of Wellington Street to the westerly limit of Lot 26 First Concession of Park Lots, thence southerly to the northerly limit of Queen Street along the said westerly limit of Lot 26. Polling Division No. 8.-Bounded on the south by St. Mary's River; bounded on the east by the westerly limit of Pin Street, northerly to Queen Street, thence along the northerly limit of Queen Street to the westerly limit of lot 26, First Concession of Park lots, thence northerly to the southerly limit of Wellington Street; bounded on the north by the southerly limit of Wellington Street; bounded on the west by the easterly limit of East Street.
- 33 Polling Division No. 9:-Bounded on the south by the Mary's River; bounded on the east by the westerly limit of East Street and Fauquier Avenue, bounded on the north by the southerly limit of the Canadian Pacific Railway Company's right-of-way; bounded on the west by the easterly limit of Trelawne Avenue and Brock Street. Folling Division No. 10.-Bounded on the south by St. Mary's River; bounded on the east by the westerly limit of Brock Street and Trelawne Avenue; bounded on the north by the southerly limit of Wellington Street; bounded on the west by the easterly limit of Spring Street.



(4)

PROVINCE OF ONTARIO

93 DISTRICT OF ALGOMA WEST

Enumeration Area

SAULT STE MARIE CITY

WARD THREE

34

Polling Division No. 11:-Bounded on the north by the southerly limit of McNabb Street; bounded on the east by the westerly limit of Gladstone Avenue; bounded on the south and west as follows: Commencing at the intersection of the southerly boundary of McNabb Street and the easterly boundary of Wilson Street, thence southerly along the easterly boundary of Wilson Street.

to the southerly limit of Trelawne Avenue, thence easterly along the southerly limit of Trelawne Avenue to the southeasterly limit of Lot 7, Block 19, Plummer Subdivision, thence northeasterly along the southeasterly limit to the southwesterly limit of Lansdowne Avenue, thence along the southwesterly limit of Lansdowne Avenue to the northwesterly corner of Lot 15, Block 21, Plummer Subdivision, thence along the westerly boundary of Lot 15, and Lot 7 to the southerly boundary of McDonald Street, to the easterly limit of Gladstone Avenue. Polling Division No. 12:-Bounded on the south by the northerly limit of the Canadian Facific Railway Company's rightof-way; bounded on the north and east by the southerly limit of Trelawne Avenue, thence easterly along the northerly limit of Trelawne Avenue to the southeasterly limit of Lot 7, Plummer Block 19, thence northeasterly along the southwesterly limit of the southerly boundary of Lansdowne Avenue, thence along the southwesterly boundary of Lansdowne Avenue to the northwesterly corner of lot 15, Block 21, Plummer Subdivision, thence along the westerly boundary of lot 15, and lot 7. to the southerly boundary of McDonald Street to the easterly boundary of Gladstone Avenue; bounded on the west by the easterly limit of Wilson Street.

Polling Division No. 13:-Bounded on the north by the southerly limit of the Canadian Pacific Railway Company's right-of-way; bounded on the east by the westerly limit of Trelawne Avenue and Spring Street; bounded on the west by the easterly limit of Elgin Street; bounded on the south by the northerly limit of Queen Street. Polling Division No. 14:-Bounded on the north by the southerly limit of the Canadian Pacific Railway Company's right-of-way and the southerly limit of Wilson Street; bounded on the east by the westerly limit of Elgin Street, bounded on the south by the northerly limit of Queen Street; bounded on the south by the northerly limit of Street; bounded

36 Polling Division No. 15:-Bounded on the south by St. Mary's River; on the north by the southerly boundary of Queen Street; bounded on the east by the westerly limit of Spring Street, bounded on the west by the easterly limit of Bruce Street. Polling Division No. 16:-Bounded on the South by St. Mary's River; bounded on the east by the westerly limit of Bruce Street; bounded on the west by the easterly limit of Dennis Street; bounded on the north by the southerly limit of the Canadian Pacific Railway Company's right-of-way. Polling Division

(5)

PROVINCE OF ONTARIO

93 DISTRICT OF ALGOMA WEST

Enumeration

Area

SAULT STE MARIE CITY

WARD THREE (Con.)

36 (Con.)

No. 17:-Bounded on the South by the St. Mary's River; bounded on the east by the westerly limit of Dennis Street, bounded on the west by the easterly limit of Tancred Street, bounded on the north by the southerly limit of the Canadian Pacific Railway Company's right-ofway.

WARD FOUR

- 37 Polling Division No. 18:-Bounded on the south by the northerly limit of the Canadian Pacific Railway Company's right-of-way; bounded on the east by the westerly limit of Wilson Street; bounded on the west by the easterly limit of North Street; bounded on the North by the southerly limit of St. George's Avenue. Polling Division No. 19:-Bounded on the south by the northerly limit of St. George's Avenue; bounded on the east by the westerly limit of Wilson Street; bounded on the west by the easterly limit of North Street; bounded on the northerly limit of North Street; bounded on the north by the northerly limits of the City of Sault Ste Marie.
- 38 Polling Division No. 20:-Bounded on the south by the northerly limit of Albert Street; bounded on the east by the westerly limit of Tanored Street; bounded on the west by the easterly limit of Gore and North Streets; bounded on the north by the southerly limit of the Canadian Pacific Company's right-of-way. Polling Division Nc. 21:-Bounded on the south by the St. Mary's River; bounded on the east by the westerly limit of Tancred Street; bounded on the west by the easterly limit of John Street; bounded on the north by the southerly limit of Albert Street.
- 39 Polling Division No. 22:-Bounded on the south by the northerly limit of Albert Street, bounded on east by the westerly limit of Gore Street, bounded on the west by the easterly limit of John Street; bounded on the north by the southerly limit of Cathcart Street. Polling Division No. 23:-Bounded on the south by the St. Mary's River; bounded on the east by the westerly limit of John Street; bounded on the west by the easterly limit of Hudson Street; bounded on the north by the southerly limit of Albert Street.
- 40 Polling Division No. 24:-Bounded on the south by the northerly limit of Albert Street; bounded on the east by the westerly limit of John Street; bounded on the west by the easterly limit of Hudson Street; bounded on the north by the southerly limit of Cathcart Street. Polling Division No. 25:-Bounded on the south by St. Mary's River; bounded on the east by the westerly limit of Hudson Street, bounded on the west by the easterly limit of James Street; bounded on the north by the southerly limit of Cathcart Street. Polling Division No. 26:-Bounded

(6)

PROVINCE OF ONTARIO

93 DISTRICT OF ALGOMA WEST

Enumeration

Area

SAULT STE MARIE CITY

WARD FOUR (Con.)

40

on the south by St. Mary's River; bounded on the east by the westerly limit of James Street; bounded on the north by the northerly limit of Cathcart Street; bounded on the west by the easterly limit of West Street.

WARD FIVE

(Con.)

- 41 Polling Division No. 27:-Bounded on the south by the northerly limit of Cathcart Street; bounded on the east by the westerly limit of North Street; bounded on the west by the easterly limit of John Street; bounded on the north by the southerly limit of the Canadian Pacific Railway Company's right-of-way. Polling Division No. 28:-Bounded on the south by the northerly limit of Cathcart Street; bounded on the east by the westerly limit of John Street; bounded on the east by the westerly limit of John Street; bounded on the west by the easterly limit of Hudson Street; bounded on the north by the southerly limit of the Canadian Pacific Railway Company's right-of-way.
- 42 Polling Division No. 29:-Bounded on the south by the northerly limit of the C.P.R. right-of-way; on the east by the westerly limit of North Street; on the west by the easterly limit of Hudson Street, on the north by the southerly limit of St. George's Avenue. Polling Division No. 30:-Bounded on the south by the northerly limit of St. George's Avenue; on the east by the westerly limit of North Street; on the west by the easterly limit of John Street; on the north by the southerly limit of Bloor Street.
- 43 Polling Division No. 31:-Bounded on the south by the northerly limit of St. George's Avenue; on the east by the westerly limit of John Street; on the west by the easterly limit of Hudson Street; on the north by the southerly limit of Bloor Street. Polling Division No. 32:-Bounded on the south by the northerly limit of Bloor Street; on the east by the westerly limit of North Street; on the west by the easterly limit of Hudson Street and the A.C.R. right-of-way; on the north by the northerly limits of the City.

WARD SIX

44 Polling Division No. 33:-Bounded on the south by the northerly limit of Cathcart Street; on the east by the westerly limit of the A.C.R. right-of-way and Hudson Street; on the west by the easterly limit of Wellington Street, thence westerly along the northerly limit of Bloor Street, thence along the easterly limit of St. Patrick Street; on the north by the northerly limit of the City. Polling Division No. 34:-Bounded on the south by the northerly limit of Cathcart Street; on the east by the westerly limit of St. Patrick Street, thence westerly

PROVINCE OF ONTARIO

93 DISTRICT OF ALGONA WEST

Enumeration

Area

SAULT STE MARIE CITY

WARD SIX (Con.)

44 (Con.) along the northerly limit of Bloor Street, thence northerly along the westerly limit of Wellington Street; on the north by the City limits; on the west by the easterly limit of Farwell Terrace.

45 Polling Division No. 35:-Bounded on the south by the northerly limit of Wallace Terrace; on the east by the westerly limit of Farwell Terrace; on the north and west by the limits of the City of Sault Ste Marie. Polling Division No. 36:-Bounded on the south by St. Mary's River, on the east by the westerly limit of Farwell Terrace, on the north and on the west by the limits of the City of Sault Ste Marie.

46 Garden River Indian Reserve. Goulas Bay, BArcHAWANA

47 Indian Reserve, Kildare. FRANZ, OBA, CHAPLEAU

48 Hilton Beach.

(8)

PROVINCE OF ONTARIO

94. DISTRICT OF BRANT

Enumeration Area

- BRANTFORD TOWNSHIP See 95/1-7
- 1-9 Polling Sub-Division No. 8.~ Comprising that part of the 1st and 2nd Concessions of the said township lying to the east of the Grand River and to the west of the Dumfries road and to that part of the 3rd Comcession lying to the east of the Grand River and to the West of the line between Lots 24 and 25.
- 2 Polling Sub-Division No. 9.- Commencing where Fulton Street. if produced southerly, in a straight line, would intersect St. George Street, thence northerly in a straight line, along centre of Fulton Street to Charing Cross Street, from the centre of St. George Road where Charing Cross St. intersects thence northerly along St. George Road to the concession line, thence westerly along said mentioned Concession Line to the Highway between Lots No. 24 and 25 in the 3rd concession of the said township of Brantford, thence southerly along the line between said lots 24 and 25 to the Grand River thence easterly and southerly down the stream of the Grand River to the northwesterly limit of the City of Brantford, thence easterly and northeasterly along the northerly and westerly limits of the City of Brantford to the North-easterly limit of Brant Avenue, thence northerly along Abigail Avenue and along the westerly limit of the City of Brantford to Sto Paul's Avenue, thence southerly along St. Paul's Ave. to St. George Street, thence Easterly along St. George Street to the place of beginning.
- 3 Polling Sub-Division No. 10.- Commencing where Fulton Street, if produced southerly, in a straight line, would intersect St. George Street, thence northerly along centre of Fulton Street to Charing Cross Street at West Street, where Charing Cross St. intersects, thence south-westerly to a point where St. George Street would intersect the westerly limit of West St. if produced easterly in a straight line along the northerly limit of the City of Brantford thence westerly along the northerly limit of the City of Brantford to St. George St., thence continuing westerly along St. George Street to the place of beginning. Polling Sub-Division No. 11.-Commencing at Charing Cross Street, where Fulton Street intersects, thence westerly along centre of Charing Cross Street to St. George Road, thence northerly along St. George Road to 3rd Concession Line, thence easterly along said Concession to West St., thence south-westerly along West Street to Charing Cross Street, thence westerly along Charing Cross Street to the place of beginning. Both sides Charing Cross Street east and west included in boundaries of No. 11.

Polling Sub-Division No. 12.- Comprising that part of the First Concession lying to the east of Dumfries Road, and that part of the Second Concession lying between the Dumfries Road and the road allowance between Lots 48 and 49, and that part of the Third Concession line between the road running from the Third Concession line in to Brantford at West-Street and the road allowance between Lots 42 and 43.

4

OENSUS 1931 PROVINCE OF ONTARIO 94. DISTRICT OF BRANT

Enumeration

ij,

Area

Polling Sub-Division No. 13 - Shall consist of thet part of the Tewnship of Brantford bounded as follows: Commencing at the intersection of the production westerly of the centre line of Baldwin Avenue with the centre of the Grand River; thence easterly and nottheasterly down the stream following the centre of the Grand River to a point where the canel enters it; thence westerly up the canal against the stream to the southeastern limit of the City of Brantford, thence westerly and southwesterly along the southeastern limit of the City of Brantford to its intersection with the centre line of Mehewk Read; thence southeasterly along the centre line of Mohiek Read to its production northeasterly of the centre line of Fifth Avenue; thence southwesterly elong the production northeasterly of the centre line of Fifth Avenue and along the said centre line of Fifth Avenue and its production southwesterly to the centre line of Cockshutt Read; to the production easterly of the centre line of Baldwin Avenue; thence westerly along the production easterly of the centre line of Baldwin Avenue and along the said centre line of Baldwin Avenue and its production westerly to the paint of commoncement.

Polling Sub-Division No. 14 - Comprising that part of Brantford township commencing at the easterly limit of the City of Brantford at the southerly end of Stanley Street, going northerly along Stanley Street to the City limits; thence westerly along the limits to Rawdon Street, to a road allowance between Third and Fourth Concessions, thence easterly along said road allowance to a linebetween Third and Fourth Concessions, thence easterly along said road allowance to a line between lots 37 and 38, thence southerly in a straight line to Hamilton Road at the centre of Robinson Avenue, thence southerly along centre of Robinson Avenue to the canal, thence westerly to the eastern limit of the City of Brantford, thence northerly along the eastern limit of the City of Brantford to the Hamilton Road, thence westerly along the Hamilton Road to the place of beginning

- Polling Sub-Division No. 15 Comprising that part of the Township of Brantford commencing at the point on road allowance between Concessions 3 and 4 at a line dividing lots 37 and 38, thence easterly along said road allowance to Garden Avenue, thence southerly along centre of Garden Avenue to Hamilton Road, thence southerly to Grand River, thence westerly up stream to the Canal, thence westerly along Canal to a point directly south of Robinson Avenue, thence northerly along centre of Robinson Avenue, to Hamilton Road, thence northerly in a direct line to place of beginning.
- Polling Sub-Division No. 16 Comprising that part of Brantford Township commencing at the point between 3rd and 4th Concessions, thence northerly along road allowance between lots 42 and 43 to the allowance for road between 2nd and 3rd Concessions, thence easterly along said last mentioned Concession road to a road allowance running through lot 45 in the said 3rd Concession, thence southerly and easterly along said mentioned road allowance to a road allowance running northerly to Fairchild's Creek, thence

6

Echo Plice

(ansulle

8

7

(T) Cainsville

PROVINCE OF ONTARIO

94. DISTRICT OF BRANT

Enumeration
Area

- 8 (Con.)
 - following the Creek down stream to the Hamilton road thence easterly along Hamilton Road to the Road running southerly between Lots Nos. 13 and 14 in the first range south of Hamilton Road, thence southerly and westerly following said last mentioned road to Fairchild's Creek, thence following the Creek down stream to the Town line between the Townships of Brantford and Onandaga. thence northwesterly along said line to the Grand River; thence following Grand River up stream to a point directly south of the centre of Garden Avenue, thence northerly to Garden Avenue, thence along the centre of Garden Avenue to the place of beginning. Polling Sub-Division No. 18 .- Comprising the following described lands: Commencing at the Incaster Town line at the northerly limit of the first range of lots north of the Hamilton Road, thence southeasterly along said line to Onandaga Town line, thence westerly along said line to Fairchild's Creek, thence up stream to a road allowance running easterly and northerly to the Hamilton Road, dividing the properties of Edward Vanderlip and George Barton, thence along said road to the Hamilton Road, thence westerly along the Hamilton Read to Fairchild's Creek, thenes up stream to the northerly limit of the Storey farm; thence along the mortherly and easterly limit of the McLaren farm to the northerly limit of the first range of Lots north of the Hamilton Road, thence easterly along the said limit to the place of beginning.
 - 9 Polling Sub-Division No. 17.- Comprising the following described lands: Commencing at the point of the front of Lot 44 in the Third Concession, where a road allowance runs southeasterly through the property of Ensign Buck, thence along the front of the said Concession to the allowance for road between Lots 48 and 49; thence northerly along the said road allowance to the front of the Second Concession, thence easterly along the front of said Town line to the road allowance to the northerly limit of the first range of Lots north of the Hamilton Road, thence westerly along the said road to the southerly limit of the McLaren farm, and easterly and northerly limits of Storey Farm to Fairchild's Creek, thence up stream to an allowance for road leading to Gainsville thence southerly along said road to an allowance for road running to the front of the Third Concession through the property of Ensign Buck, thence following said road allowance northwesterly to the place of beginning.

BURFORD TOWNSHIP

- 10-18 Polling Sub-Division No. 1.- Comprising lots 1 to 12 inclusive, in the first, Second, Third and Fourth Concessions.
- 11 Polling Sub-Division No. 2.- Comprising lots 1 to 12 inclusive, in the Fifth and Sixth Concessions.

(3)

PROVINCE OF ONTARIO

94. DISTRICT OF BRANT

Enumeration

Area

- Polling Sub-Division No. 3.- Comprising that part of Burford Township 12 commencing at Bishop Gate Town Line situated in the 7th Concession at the centre of London and Hamilton Stone Road, passing westerly along said road through Village of Burford as far as the corner of the stone road at Alexander Street, situated in Lot No. 4 then southerly along Alexander Street to the southerly limit of Alexander Street, to the same line southerly parallel to Maple Avenue, until it meets the junction of the 8th Concession Line, thence easterly on the middle of the said road, known as the 8th Concession Line to the Bishop Gate Town Line, thence northerly along Bishop Gate Town Line to the place of beginning. Polling Sub-Division No. 10 .- Comprising that part of the Burford Township commencing at the Junction of the Centre of Alexander St., and the London and Hamilton Stone Road, thence southerly along the centre of Alexander Street to the southerly limits of Alexander Street and continuing in the same direction parallel with Maple Avenue to the junction of the said projected line with centre of the 8th Concession Line thence westerly along the 8th Concession to the westerly boundary of Lot No. 12 thence mortherly along middle Town Line of Burford Township to the 7th Concession Line, thence easterly along 7th Concession Line to and through Burford Village as far as the junction of Alexander Street and the London and Hamilton Stone Road.
- 13 Polling Sub-Division No. 4.- Comprising Lets 1 to 12 inclusive, in the Eighth, Ninth, Tenth and Eleventh Concessions.
- 14 Polling Sub-Division No. 5.- Comprising lots 1 to 12 inclusive, in the Twelfth, Thirteenth and Fourteenth Concessions. Scotland, Keluin
- 15 Polling Sub-Division No. 6.- Comprising Lots Nos. 13 to 24 inclusive in the Eleventh, Twelfth, Thirteenth and Fourteenth Concessions.
- 16 Polling Sub-Division No. 7.- Comprising Lots Nos. 13 to 24 inclusive in the Eighth, Ninth and Tenth Concessions. Harley, New Durham
- 17 Polling Sub-Division No. 8.- Comprising lots 13 to 24 inclusive, in the Fifth, Sixth and Seventh Concessions. Catheart
- 18 Polling Sub-Division No. 9.- Comprising Lots 13 to 24 inclusive, in the First, Second, Third and Fourth Concessions.

(4)

PROVINCE OF ONTARIO (5)

94. DISTRICT OF BRANT

Enumeration Area

٠١,

SOUTH DUMFRIES TOWNSHIP

- 19-25 Polling Sub-District No. 1.- Comprising Lots 7 to 24 inclusive in Coneession 1; south half of Lots 9 and 10 and all of Lot 11 to Grand River in Concession 2 and south half of Lots 11 to 16 inclusive in Concession 5.
- 20 Polling Sub-Division No. 2.- Comprising north half of lots 1 to 5 and 9 to 12 inclusive in Concession 3 and all of Lots 1 to 12 inclusive in Concessions 4, 5, and 6.
- 21 Polling Sub-District No. 3.- Comprising north half of Lots 13 to 16 inclusive and all of Lots 17 to Grand River in Concession 3; all of lots 13 to Grand River and north half of Lots west of Grand River to a line between lots 25 and 28 in Concession 4; and all of lots 13 to 25 inclusive in Concessions 5 and 6. Glass Morris
- 22 Polling Sub-District No. 4. Comprising north half of lots 26 to 38 inclusive in Concession 3 and all of lots 26 to 38 inclusive in Concessions 4, 5 and 6.
- 23 Polling Sub-Division No. 5.- Comprising the south half of lots 6, 7 and 8 and north half of Lots 6 to 10 inclusive in Concession 2; south half of lots 1 to 10 inclusive and north half of lots 6, 7 and 8 in Concession 3 and including the Police Village of St. George. 5+.60090
- 24 Polling Sub-Division No. 6.- Comprising lots 25 to 38 inclusive, also gore in Concessions; all lots west of Grand River in Concession 2; south half of lots west of Grand River in Concession 3, also sub-division lots west of Grand River south of centre of Concession.
- 25 Polling Sub-Division No. 7.- Comprising lots 1 to 6 inclusive in Concession 1 and Lots 1 to 5 inclusive in Concession 2. Harrisburg

ONONDAGA TOWNSHIP

- 26-28 Polling Sub-Division No. 1.- Comprising all that part of the Township lying west of the line dividing Lots Nos. 48 and 49, River Range, east of Fairchild's Creek, and running north between Lots Nos. 9 and 10, through the 3rd and 2nd Concessions to the Township boundary.
- 27 Polling Sub-Division No. 2.- Comprising all that part of the Township lying east of the line dividing Lots Nos. 48 and 49, River Range, east of Fairchild's Creek, and running north between Lots Nos. 9 and 10 through the 3rd and 2nd Concessions to the Township boundary. Middleport

PROVINCE OF ONTARIO

94. DISTRICT OF BRANT

(6)

Enumeration Area

28 Polling Sub-Division No. 3.- Comprising that part of the Township north of the line between the north half and south half of all the Lots in Concession 2, east of the line running between Lots 9 and 10 to the Township boundary.- Polling Sub-Division No. 4.- Comprising that part of the Township lying west of the line between river, Lots 32 and 33 west of Fairchild's Greek and running north to the line between 1st and 2nd Concessions west of Fairchild's Greek and excepting those living on said line.

BRANTFORD CITY

Polling Sub-Division No. 6.- Comprising that portion of Ward Nos. 5 in the City of Brantford, bounded on the North by a straight line from River Road to Erie Avenue, following a lane midway between Strathcona and Aberdeen Avenue, on the east by Erie Avenue, on the west by Grand River, on the south by Baldwin Avenue City Limits. Polling Sub-Division No. 8.- Comprising that portion of Ward No. 5 in the City of Brantford, commencing at the intersection of Erie Avenue and Mintern Avenue. From the centre of this intersection southerly along centre of Erie Avenue to the City Limits, thence easterly and north-easterly along City Limits to Mohawk Street, thence northerly along centre of Mohawk Street to a point where centre of Mintern Avenue meets, thence westerly along Mintern Avenue to place of beginning.

30 Polling Sub-Division No. 7.- Comprising that pertion of Ward No. 5 in the City of Brantford, bounded on the north by Emilie Street to Webling Street, continued by a straight line to Bishop Street; thence to Mohawk Street, on the East side by Mohawk Street, on the west by Erie Avenue, on the south by Walter Street and Bishop Street.- Polling Sub-Division No. 9.- Comprising that portion of Ward V. in the City of Brantford, commencing at the centre of Erie Avenue and Mintern Avenue, along the centre of Mintern Avenue easterly to the centre of Mohawk Street, thence mortherly along centre of Mohawk Street to Bishop Street, thence along centre of Bishop Street westerly to Walter Street, continuing westerly along Walter Street to the centre of Erie Avenue, thence southerly along centre of Erie Avenue to the place of beginning.

PARIS TOWN

31-34 Polling Sub-Division No. 1.- Comprising all that part of the North Ward lying north of the Paris and St. George line of the Canadian National Railway.- Polling Sub-Division No. 2.- Comprising all that part of the North Ward lying between the Paris and St. George line of the Canadian National Railways and the centre line of Alexander Street Produced easterly and westerly to the Town limits.

95/10-47

PROVINCE OF ONTARIO

(7)

94. DISTRICT OF BRANT

- 32 Polling Sub-Division No. 3.- Comprising all that part of the North Ward lying between the centre line of Alexander Street produced easterly and westerly to the Town limits and the main line of the Canadian National Railways. Polling Sub-Division No. 4.- Comprising all that part of the North Ward lying south of the Canadian National Railways Main Line, excepting that part included in No. 3.
- 33 Polling Sub-Division No. 5.- Comprising all that part of King's Ward lying west of the Grand River and north of William Street.- Polling Sub-Division No. 6.- Comprising all that part of King's Ward lying west of the Grand River and South of William Street.
- 34 Polling Sub-Division No. 7.- Comprising all that part of King's Ward lying east of the Grand River and north of William Street.- Polling Sub-Division No. 8.- Comprising all that part of King's Ward lying east of the Grand River and South of William Street.
- 35 Pelling Sub-Division No. 9.- Comprising all that part of Queen's Ward lying east of Dumfries Street.- Polling Sub-Division No. 10.- Comprising all that part of Queen's Ward lying west of Dumfries Street.
- 36 Polling Sub-Division No. 11.- Comprising all that part of South Ward lying north of Catherine Street and the production of the northerly limit thereof to the Town limits.- Polling Sub-Division No. 12.~ Comprising all that part of the south Ward lying south of Catherine Street and the production of the northerly limit thereof to the Town Limits.

TUSCARORA

- 37A Polling Sub-Division No. 1.- Comprising all the Reserve, which is included in the Riding of Brant.and Oneida (Haldimand) See Summary / 111.
- 37B Tuscarora (Brant) and Oneida (Haldimand) See Summary # 111.
- 37C Tuscarora (Brant) and Oneida (Haldimand) See Summary / 111.

Also S. D. 36 Haldimand in Tuscarora.

PROVINCE OF ONTARIO

95. DISTRICT OF BRANTFORD CITY

Enumeration Area

6

BRANTFORD TOWNSHIP - Sec 94/1-9

- 1-7
 - Polling Division No. 78 .- Consisting of those parts of Concessions Number One and Two in the said township lying to the west of the Grand River, and that part of Concession Number Three lying on the north of Whiteman's Creek, from its confluence with the Grand River to its intersection of the road lying between lots ten and eleven in the said Third Concession from the intersection by the said Creek till it meets the road, and lying west of the road between the said lots ten and eleven lying north of the said road between the Third and Fourth Concessions from the South-west Corner of lot number ten in the Third Concession to the Burford Town line.
- 2 Polling Division No. 79 .- Consisting of the ands in the said Township lying south of the road between the Third and Fourth Concessions and west of the road running between lots numbers ten and eleven in the Fourth and Fifth Concessions and west of the roads bounding the lands of John and Jonas Shepard and north of a line extending therefrom parallel to the southerly boundary to the Kerr Tract to the Oakland Town Line.
- 5 Polling Division No. 80 .- Consisting of all those portions of Ward One not descrifed or included in the said Polling Sub-Divisions Numbers One and Two.
- 4. Polling Division No. 81.- Consisting of all that portion of the said Township bounded by the Oakland Town Line, the road allowance between the Ranges The and two east of the Mount Pleasant Road, the southerly, easterly and northerly boundaries of the lands of George Gammon, the south easterly limits of the lands of J. Rutherford, continued to the south-easterly angle of the lands of Dougal McEwen, the north-east limit of the lands of Dougal McEwen and the southerly limit of the Mair Tract.
- 5 Polling Division No. 82 .- Consisting of all that portion of the said Township bounded by the Gakland and Tuscarora Town Lines, the road allowance running northwesterly through the lands of James Hunter to the land of George Gammon, easterly and southerly limits of the lands of George Gammon and the road allowance between Ranges one and two east of the Mount Pleasant Road.
 - Polling Division No. 83 .- Consisting of all that part of the Township of Brantford bounded as follows: Commencing where the southerly limits of the Mair Tract intersects the westerly boundary of the City of Brantford, thence easterly and northerly along the southerly and easterly boundary of the City of Brantford to the Grand River, thence down the Stream of the Grand River to where the easterly limits of the Farningdon

PROVINCE OF ONTARIO

95. DISTRICT OF BRANTFORD CITY

Emmeration

Area

- 6 (Cont'd) Stewart and Ruggles Tract, Af produced northerly, would intersect the south bank of the Grand River, thence southerly along the said easterly limit of the Stewart and Ruggles Tract to the highway running through Mair Tract, thence westerly along the said highway to the lands of one George Gammon, thence along the easterly and mertherly limit ef James Rutherford's lands, continued to the mortheast angle of the lands of one Beugal McEwen thence along the mortheast limits of the lands of the said Deugal McEwen to the southerly limits of the Mair Tract, thence mortherly along the southerly limits of the Mair Tract to the place of beginning.
 - 7 Pelling Division No. 84.- Consisting of all that part of the Township of Brantford bounded as follows: Commencing where the Tuscarora Town Line intersects the southerly limit of the Grand River, thence southerly along the Tuscarora Town Line to the road allowance running westerly through let thirty-seven and continuing along said road allowance to the easterly limit of the Stewart and Ruggles Tract, thence northerly along the casterly limits of the Stewart and Ruggles Tract to the Grand River, thence fellowing the Grand River down the stringthe the place of beginning.

OAKLAND TOWNSHIP

- 8 Polling Division No. 85.- Consisting of that portion of the Tewnship of Oakland lying west of the line separating lots five and six in each Concession.
- 9 Pelling Division No. 86.- Consisting of all that pertion of the Tewnship of Oakland lying east of the line separating lots five and six is each Concession.

BRANTFORD CITY

- 10-47 Polling Division No. 1.- Consisting of that portion of Ward One bounded on the east by St. Paul's Avenue, on the north by Brant Avenue and Ava Boad, and on the south by Burwell Street, and on the west by the City Limits.- Polling Division No. 2.- Consisting of that portion of Ward One bounded on the east by St. Paul's Avenue and River Lane, on the north by Burwell Street, on the south and west by the Grand River.
 - 11 Pelling Division No. 3.- Consisting of that portion of Ward One bounded on the east by Chestnut Avenue, on the north by Brant Avenue, from Palmersten Avenue to St. Paul's Avenue, on the west by St. Paul's Avenue from Brant Avenue to Dufferin Avenue, and on the south by Dufferin Avenue from St. Paul's Avenue to Chestnut Avenue and Palmerston Avenue from Chestnut Avenue to Brant Avenue. Polling Division No. 4.- Consisting of that portion of Ward One bounded on the west by Chestnut

94/29,30

(2)

PROVINCE OF ONTARIO

(3)

95. DISTRICT OF BRANTFORD CITY

Enumeration Area

- 11 (Cont'd) Avenue, on the morth by Palmerston Avenue from Chestnut Avenue to Brant Avenue, on the east by Brant Avenue from Palmerston Avenue to north Lorne Crescent and north Lorne Crescent from Brant Avenue to Dufferin Avenue, and on the south by Dufferin Avenue from morth Lorne Crescent to Chestnut Avenue.
 - 12 Pelling Division No. 5 .- Consisting of that portion of Ward One bounded on the west by St. Paul's Avenue, on the north by Dufferin Avenue from St. Paul's Avenue to north Lorne Crescent, then following southerly and easterly along the centre of Lorno Gressent to Faris Street, then southerly along the centre of Jarvis Street to the intersection of Spring Street, then westerly along the centre of Spring Street to the intersection of St. Paul's Avenue. Polling Division No. 6 .- Consisting of that portion of Ward One bounded on the east by Waterloo Street, on the south by the Grand River to the line of Jarvis Street, on the west by Jarvis Street to the intersection of the southerly part of Lorne Crescent, thence westerly and northerly following the centre line of Lorne Crescent to the intersection of Brant Avenue by the northerly portion of Lorne Crescent, and on the north by Brant Avenue from the intersection of the north portion of Lorne Crescent to Waterloo Street.
 - 13 Polling Division No. 7.- Consisting of that portion of Ward One bounded on the north by Spring Street, on the east by Edwin Street and Yorkshire, on the south by the Grand River, on the west by River Lane and St. Paul's Avenue. Polling Division No. 8.- Consisting of that portion of Ward One bounded on the north by Spring Street, on the east by Jarvis Street produced to the Grand River, on the south by the Grand River, on the west by Yorkshire Street and Edwin Street.
 - 14 Pelling Division No. 9.- Consisting of that pertion of Ward One bounded on the east by Market Street, on the north by Colborne Street and Brant Avenue, on the west by Waterloo Street, and on the south by the Canal and Grand River. Pelling Division No. 10.- Consisting of that portion of Ward One bounded on the south by Colborne Street West, on the west by Grant Street and Catharine Street, on the north and east by the Grand River. Pelling Division No. 11.- Consisting of that portion of ward one bounded on the south by Celborne Street West to a point where Celborne Street West, if extended westerly, would intersect the City Limits, on the east by Grant Street and Catharine Street, and on the north and west by the City Limits.
 - 15 Polling Division No. 12.- Consisting of that portion of Ward One bounded on the north by Celborne Street West, on the west by Grant Street from Colborne Street West to Balfour Street and Oak Street, from Balfour Street to Richardson Street, on the south by Balfour Street from Grant Street to Oak Street and by Richardson Street from Oak Street, and on

PROVINCE OF ONTARIO

95. DISTRICT OF BRANTFORD CITY

Enumeration Area

- 15 (Cont'd) the east by the Grand River. Polling Division No. 13.- Consisting of that portion of Ward One bounded on the north by Colborne Street West as far east as Grant Street and by Balfour Street from Grant Street to Oak Street, on the east by Grant Street from Colborne Street West to Balfour Street and Oak Street from Balfour Street to Richardson Street, on the south by Richardson Street and Mount Pleasant Street to Richardson Street and the City Limits, and on the west by the City Limits.
 - 16 Polling Division No. 14.- Consisting of that portion of Ward One bounded on the north by Richardson Street, on the west by Oak Street from Richardson Street to Brunswick Street and Wade Avenue from Brunswick Street to City Limits, and an the south by the Oity Limits, end on the cest by theograph. River: Polying Division No. 15. On Street of the portion of Ward One buinded on the morth by Michardson Street, on the cast by Oak Street from Richardson Street to Brunswick Streetand Wade Avenue from Brunswick Street to the Oity Limits, on the south by the City Limits, end on the west by Mount Pleasent Street.
 - 17 Polling Division No. 16.- Consisting of that portion of Ward Two bounded on the West by Brant Avenue, on the north by the C.N.R., on the south by Richmond St., on the east by William Street.- Polling Division No. 17.- Consisting of that portion of Ward Two bounded on the north by Richmond Street, on the west by Brant Avenue, on the south by West Street, and on the east by William Street.
 - 18 Polling Division No. 18.- Consisting of that portion of Ward Two bounded on the west by William Street, on the north by the C.N.R., on the south by Richmond Street, on the east by Albion Street.- Polling Division No. 19.- Consisting of that portion of Ward Two bounded on the north by Richmond Street, on the west by William Street, on the south by West Street, on the east by Albion Street.
 - 19 Polling Division No. 20.- Consisting of that portion of Ward Two bounded on the west by Albion Street, on the south by Palace Street, on the north by the C.N.R. and on the east by Pearl Street. Polling Division No. 21.- Consisting of that portion of Ward Two bounded on the west by Albion Street and West Street, on the south by Darling Street, on the east by Queen Street and Pearl Street and including all of the Gore between Queen Street and West Street north of Darling Street, and on the north by Palace Street.
 - 20 Polling Division No. 22.- Consisting of that portion of Ward Two bounded on the west by Pearl Street, on the north by the C.N.R., on the east by West Street, on the south by Duke Street and Richmond Street. Polling Division No. 23.- Consisting of that portion of Ward Two bounded on the west by Pearl Street on the north by Duke Street and Richmond Street, on the south and east by West Street.

PROVINCE OF ONTARIO

(5)

95. DISTRICT OF BRANTFORD CITY

Enumeration	
21	Polling Division No. 24 Consisting of that portion of Ward Two bounded on the south by Colborne Street, on the west by Brant Avenue and West Street, on the east by Queen Street, on the north by Darling Street.
22	Polling Division No. 25 Consisting of that portion of Ward Two bounded on the south by Dundas Street, on the west by St. Paul's Avenue, on the morth by St. George Street, and on the east by Grand Street. Polling Division No. 26 Consisting of that portion of Ward Two bounded on the south by Dundas Street, on the west by Grand Street, on the north by St. George Street and City Limits, and on the east by West Street.
23	Polling Division No. 27 Consisting of that pertion of Ward Two bounded on the east by St. Paul's Avenue to Lawrence Street, on the south by Lawrence Street, on the west by Abigail Avenue, on the north by the City Limits. Polling Division No. 28 Consisting of that portion of Ward Two bounded on the north by Terrace Hill Street and Lawrence Street from St. Paul's Avenue to the City Limits, on the west by St. Paul's Avenue from Lawrence Street to Terrace Hill Street, and Abigail Avenue from Lawrence Street to the C.N.R., on the south by the C.N.R. and on the east by McMurray Street.
24	Polling Division No. 29 Consisting of that portion of Ward Two bounded on the east by Wells Avenue, Broad Street and Bond Street, on the south by the C.N.R., and Terrace Hill Street from McMurray Street to St. Paul's Avenue on the west by McMurray Street and St. Paul's Avenue from Terrace Hill Street to Dundas Street, and on the north by Dundas Street, from St. Paul's Avenue to Wells Avenue and Terrace Hill Street from Wells Avenue to Broad Street. Polling Division No. 30 Consisting of that portion of Ward Two bounded on the north by Dundas Street, on the east by Sydenham Street, on the south by the C.N.R. and Terrace Hill Street from Broad Street to Wells Avenue, on the west by Bond Street, Broad

25 Polling Division No. 31.- Consisting of that portion of Ward Two lying on Terrace Hill bounded on the west by Sydenham Street, on the north by Dundas Street, on the east by West Street, and on the south by a line sufficiently south to take in both sides of Terrace Hill Street from Sydenham Street easterly to West Street. Polling Division No. 32.-Consisting of that portion of Ward Two bounded on the south by the C.N.R. on the east by West St. on the west by Sydenham Street, and on the north by a line sufficiently south to exclude the south side of Terrace Hill Street from Sydenham Street easterly to West Street.

Street and Wells Avenue.

26 Polling Division No. 33.- Consisting of that portion of Ward Three bounded on the west by West Street, on the south by Sheridan Street, on the east by George Street, on the north by the C.N.R. Polling Division No. 34.- Consisting of that portion of Ward Three bounded on the west by George Street, on the south by Sheridan Street, on the east by Clarence Street, on the north by C.N.R.

PROVINCE OF ONTARIO

95. DISTRICT OF BRANTFORD CITY

Enumeration Area

- 27 Polling Division No. 35.- Consisting of that portion of Ward Three bounded on the south by Nelson Street, on the Nest by Queen Street, on the north by Sheridan Street, on the east by George Street. Polling Division No. 36.- Consisting of that portion of Ward Three bounded on the south by Nelson St., on the west by George St., on the north by Sheridan St., on the east by Clarence.St.
- 28 Polling Division No. 57.- Consisting of that portion of Ward Three bounded on the south by Darling Street from Queen Street to Market Street, by Dalhousie Street from Market Street to George Street, on the east by George Street, on the north by Nelson Street, on the west by Queen Street from Nelson Street to Darling Street. Polling Division No. 38.- Consisting of that portion of Ward Three bounded on the south by Dalhousie Street, on the east by Clarence St., on the north by Nelson Street and on the west by George St.
- 29 Polling Division No. 39.- Consisting of that portion of Ward Three bounded on the south by Colborne Street, on the west by Queen Street, on the east by Clarence Street, on the north by Darling Street from Queen Street to Market Street, by Dalhousie Street from Market Street to Clarence Street.
- 50 Polling Division No. 40.- Consisting of that portion of Ward Three bounded on the south by Dundas Street and Elgin Street, on the west by West Street, on the east by Murray Street, and on the no h by Hem Street from the C.N.R. to West Street, and lice Street on Murray Street to the C.N.R. Polling Division No. - Consistin of that portion of Ward Three bounded on the south by Elgin Street, on the west by Murray Street and the C.N.R. and on the north by Henry Street and the City Limits, and on the east by the City Limits.
- 31 Polling Division No. 42.- Consisting of that portion of Ward Three bounded on the south by the C.N.R., on the west by West Street, on the east by Murray Street, on the north by Dundas Street and Elgin Street. Polling Division No. 43.- Consisting of that portion of Ward Three bounded on the south by the C.N.R., on the west by Murray Street, on the north by Elgin Street, on the east by the City Limits.
- 52 Polling Division No. 44.- Consisting of that portion of Ward Three bounded on the south by Marlboro Street, on the west by Clarence Street, on the north by the C.N.R., and on the east by Murray Street. Polling Division No. 45.- Consisting of that portion of Ward Three bounded on the south by Marlboro Street, on the west by Murray Street, on the north by the C.N.R. and on the east by the City Limits.

(6)

PROVINCE OF ONTARIO

(7)

95. DISTRICT OF BRANTFORD CITY

Enumeration	
Area	

- 33 Polling Division No. 46.- Consisting of that portion of Ward Three bounded on the south by a line through the centre of the block between Chatham and Sheridan Streets on the west by Clarence Street, on the north by Marlboro St., on the east by Murray St. Polling Division No. 47.- Consisting of that portion of Ward Three bounded on the south by a line through the centre of the blocks between Chatham and Sheridan Street. on the east by Murray Street, on the north by Marlboro Street, on the south by a line through the centre of the blocks between Chatham and Sheridan Street. on the east by Murray Street, on the north by Marlboro Street, on the east by the City Limits.
- 34 Polling Division No. 48.- Consisting of that portion of Ward Three bounded on the south by Nelson Street, on the west by Clarence Street, on the north by a line through the centre of the blocks between Chatham and Sheridan Streets, on the east by Murray Street. Polling Division No. 49.- Consisting of that portion of Ward Three bounded on the south by Nelson Street, on the west by Murray Street, on the north by a line through the centre of the blocks between Chatham and Shreet, on the west by Murray Street, on the north by a line through the centre of the blocks between Chatham and Sheridan Streets, on the east by the City Limits.
- 35 Polling Division No. 50.- Consisting of that portion of Ward Four bounded on the north by Nelson Street, on the west by Clarence Street, on the east by Murray Street, on the south by Wellington Street. Polling Division No. 51.- Consisting of that portion of Ward Four bounded on the north by Nelson Street, on the west by Murray Street, on the south by Wellington Street, on the east by Stanley St.
- 36 Polling Division No. 52.- Consisting of that portion of Ward Four bounded on the north by Wellington Street, on the east by Murray Street, on the south by Darling Street, on the west by Clarence Street. Polling Division No. 53.- Consisting of that portion of Ward Four bounded on the south by Darling St., on the west by Murray Street, on the north by Wellington Street, on the east by Stanley Street.
- 37 Polling Division No. 54.- Consisting of that portion of Ward Four bounded on the north by Darling Street, on the west by Clarence Street, on the south by Dalhousie Street, on the east by Murray Street. Polling Division No. 55.- Consisting of that portion of Ward Four bounded on the north by Darling Street, on the west by Murray Street, on the south by Dalhousie Street, on the east by Stanley Street.
- 38 Polling Division No. 56.- Consisting of that portion of Ward Four bounded ed on the north by Dalhousie Street, on the west by Clarence Street, on the south by Colborne Street, on the east by Murray Street. Polling Division No. 57.- Consisting of that portion of Ward Four bounded on the north by Dalhousie St., on the west by Murray Street, on the south by Colborne St., on the east by Stanley Street.

PROVINCE OF ONTARIO

(8)

95. DISTRICT OF BRANTFORD CITY

Enumeration

Area

- 39 Polling Division No. 58.- Consisting of that portion of Ward Four bounded on the north by Colborne Street, on the west by Market Street, on the south by East Avenue, on the east by Murray Street. Polling Division No. 59.- Consisting of that portion of Ward Four bounded on the north by Colborne Street, on the west by Murray Street, on the south by East Avenue, on the east by the Glebe Lands.
- 40 Polling Division No. 60.- Consisting of that portion of Ward Four bounded on the north by East Avenue, on the west by Alfred Street, on the south by a line running through the centre of the blocks between Victoria and Arthur Streets, and on the east by Murray Street. Polling Division No. 61.- Consisting of that portion of Ward Four bounded on the north by East Avenue, on the west by Murray Street, on the south by a line running through the centre of the blocks between Victoria and Arthur Streets, on the east by the Glebe Lands.
- 41 Polling Division No. 62.- Consisting of that portion of Ward Four bounded on the north by a line running through the centre of the blocks between Victoria and Arthur Streets, on the west by Alfred Street, on the south by Mary Street, on the east by Murray Street. Polling Division No. 63.- Consisting of that portion of Ward Four bounded on the north by a line running through the centre of the blocks between Victoria and Arthur Streets, on the west by Murray St., on the south by Mary Street, on the east by the Glebe Lands.
- 42 Polling Division No. 64.- Consisting of that portion of Ward Four bounded on the north by Mary Street, on the west by Park Avenue, on the south by Park Avenue, on the east by Brock Street. Polling Division No. 65.- Consisting of that portion of Ward Four bounded on the north by Mary Street, on the west by Brock Street, on the south by Park Avenue, on the east by the Glebe Lands.
- 43 Polling Division No. 66.- Consisting of that portion of Ward Four bounded on the north by East Avenue to Alfred Street by Mary Street from Alfred Street to Park Avenue, and by Park Avenue from Mary Street to Murray Street, on the west by the Canal, and on the south by the Canal, and on the east by Murray St., and Alfred St. from East Avenue to Mary St. Polling Division No. 67.- Consisting of that portion of Ward Four bounded on the north by Park Avenue, on the west by Murray Street, on the south by the Canal, on the east by the easterly City Limits and including the Glebe Lands.
- 44 Polling Division No. 68.- Consisting of that portion of Ward Five bounded on the north and east by the Canal, on the west by South Market Street and Erie Ave. to Eagle Ave. on the south by Eagle Avenue to Rose Avenue, on the west by Rose Avenue to Port Street and Port Street from Rose Avenue to the Canal. Polling Division No. 74.- Consisting of that portion of Ward Five bounded on the north by the canal, on the east by South Market Street and Erie Avenue, on the west by the Grand River, on the south by Eagle Avenue. Polling Division No. 69.- Consisting of that portion of Ward Five bounded on the north by Eagle Avenue, on the west by Erie Avenue, on the south by Port Street, on the east by Rose Avenue.

PROVINCE OF ONTARIO

95. DISTRICT OF BRANTFORD CITY

Enumeration

Area

- 45 Polling Division No. 70.- Consisting of that portion of Ward Five bounded on the north by Port Street, on the west by Erie Avenue, on the south by Brighton Avenue, on the east by Superior Street. Polling Division No. 71.- Consisting of that portion of Ward Five bounded on the north by Port Street, on the west by Superior Street, on the south by Brighton Avenue, on the east by Mohawk Street and the Canal.
- 46 Polling Division No. 72.- Consisting of that portion of Ward Five bounded on the north by Brighton Avenue, on the west by Erie Avenue, on the south by Emilie Street, on the east by a line running through the centre of the blocks between Gordon and Superior Streets. Polling Division No. 73.- Consisting of that portion of Ward Five bounded on the north by Brighton Avenue, on the west by a line running through the centre of the blocks between Gordon and Superior Streets, on the south by Emilie Street to Welling Street, continued by a straight line to Bishop Street, thence to Mohawk Street, on the east and including all that portion lying east or north of Mohawk Street.
- 47 Polling Division No. 75.- Consisting of that portion of Ward Five bounded on the north by Eagle Avenue, on the west by Foster Street, on the south by Cayuga Street, on the east by Erie Avenue. Polling Division No. 76.- Consisting of that portion of Ward Five bounded on the north by Eagle Avenue, on the south and west by a line running through the centre of the Blocks between Strathcona Avenue and Aberdeen Avenue, on the east by Tecumseh Street and Foster Street. Polling Division No. 77.- Consisting of that portion of Ward Five bounded on the north by Cayuga Street, on the west by Tecumseh Street, and on the south by a line running through the cayuga Street, on the west by Tecumseh Street, and on the south by a line running through the centre of the blocks between Strathcona Avenue and Aberdeen Avenue, and on the east by Erie Avenue.
- 48 ONTARIO SCHOOL FOR THE BLIND
- 49 HOUSE OF REFUGE

(9)

PROVINCE OF ONTARIO

96 DISTRICT OF BRUCE NORTH

Enumeration Area

1

4

TOWNSHIP OF ALBEMARLE

Polling Sub-division No. 1:-Comprising all lots on the 2d, 3d, 4th, 5th and 6th Cons., W.B.R. Polling Sub-division No. 2:-Comprising all Lots on the 1st Concession, W.B.R. and the 1st, 2d, and 3d Cons., E.B.R., and Lots 1 to 25, both inclusive on the 4th Con., also small islands, known as Fishing Islands of the west coast of Albemarle Township and forming part of said Township.

Polling Sub-division No. 3:-Comprising Lots 26 to 34 on the 4th Con., E.B.R.; 21 to 35 on the 5th, 7th and 8th Cons.; E.B.R. 28 to 34 on the 10th Con. E.B.R. all inclusive and West part of 27, 10th Con. Polling Sub-division No. 4:-Comprising lots 1 to 20, on the 5th, 6th, 7th, 8th and 9th Cons. E.B.R. and Lots 1 to 12, inclusive on the 10th and 11th Con. E.B.R. Polling Sub-division No. 5:-Comprising all Lots 13 to 26, all inclusive, and E part 27, Con. 10; 13 to 32 on the 11th Con; 4 to 31 on the 12th Con; 7 to 30 on the 13 Con. 11 to 29 on the 14th Con; and 15 to 28 on the 15th Con., E.B.R. and Hay Island.

TOWNSHIP OF AMABEL

5.5. Polling Sub-division No. 1:-Comprising all that part of the Township lying between the line dividing Lots No. 17 and 18, Cons. A., B., 1, 2, 3, 4, and 5, and the boundary between Cons. 5 and 6, and the line between Lots No. 15 and 16; Cons. C. and D., including H.M.S. Polling Sub-division No. 4:-Comprising that part of the Township, namely; Cons. C. and D., from Lots 16 to 35 inclusive; Con. 6, Lets 10 to 20 inclusive; Cons. 7 and 8, Lots 6 to 20 inclusive; Cons. 9 and 10 from Lots 6 to 20 inclusive; Cons. 11 and 12, from Lots 11 to 20 inclusive; Cons. 13 and 14 in their entirety and Lots 1 to 5 both inclusive; Concessions 9 and 10; Lots 5 to 10 both inclusive Concession 11, Lots 7 to 10 both inclusive Concession 12; all lots in the 1st and 2d Concessions south of the centre diagonal.

Polling Sub-division No. 2:-Comprising all parts of the Township South, commencing at the County Line, at the Bline Line between Cons. 2 and 3, thence West to the line between Lots 8 and 9, thence North to Con. Line between 3 and 4, thence West to the line between Lots 13 and 14, thence North to the dividing line between Cons. 5 and 6; thence West to Lot 18, thence South on the Line between Lots 17 and 18, to Arran boundary, thence East to the County Line. Polling Subdivision No. 3:-Comprising all that portion of the Township South of a line running along the rear or North side of Con. 8 from the County line to the 5th sideline, thence South to the blind line between Cons. 6 and 7, thence West to the line between lots 9 and 10; thence south to the line between Cons. 5 and 6, thence West to the line between Lots 14 and 13, thence South to the line between Cons. 3 and 4, thence east to the line between lots 2 and 9, thence south to the line between lots 2 and 4, thence east to the line between lots 2 and 4, thence east to the line between lots 2 and 4, thence east to the line between lots 2 and 4, thence east to the line between lots 2 and 4, thence east to the line between lots 2 and 4, thence east to the line between lots 2 and 4, thence

PROVINCE OF ONTARIO

96 DISTRICT OF BRUCE NORTH

Enomeration Area

TOWN OF AMABEL

5 Polling Sub-division No. 5:-Comprising that part of the Township North of the C.D., and West to the Rankin River, Boat Lake, Piles River to the Town Line, Albemarle. Polling Sub-Division No. 6:-Comprising that part of the Township West of the Pike River, Boat Lake and Rankin River and including the Sauble Mill Plot, and small Islands of West coast and forming part of the Township of Amabel.

TOWNSHIP OF ARRAN

- 8-2 Polling Sub-division No. 1:-Comprising the Southwestern portion as far East as the 10th Sidercad except Lots 9 and 10 in the 9th Con., and the 10th Con. and North as far as the 11th Con. and Con. A and Con. B. as far North as Lot 28. Polling Sub-division No. 2:-Comprising Lots 11 to 21 inclusive, from the 1st to the 11th Con., and Lots 9 and 10 in the 9th and 10th Cons.
- 7 Polling Sub-division No. 3:-Comprising the Southeastern portion of the Township as far West at Lot 22 inclusive, and from the 1st to the 7th Cons. including Invermay. Polling Sub-division No.4:-Comprising Cons. 8, 9, 10, and 11 from Lots 22 to 37 inclusive, Con. 12 from Lot 26 to 37, and Con. 13 from Lot 27 to Lot 37 inclusive, exclusive of the Village of Tara.
- 8 Polling Sub-division No. 5:-Comprising Lots 29 to 35_n Con. B; Lots 1 to 17, Con. 12; Lots 1 to 20, Con. 13; Lots 35 to 47, H.M.S. and Elsinore. Polling Sub-division No. 6:-Comprising Lots 21 to 34 in the Half Mile Strip and Allenford in Arran, Lots 18 to 25, Con. 12; Lots 21 to 26, Con. 13

TOWNSHIP OF BRUCE

- 9-// Polling Sub-division No. 1:-Consisting of Inverturen, Con. 1, 2 and 3 West of Sideline 10, Con. 4 and 5 West of Base Line and Lake Range South of and including Lot 30. Polling Sub-division No. 6:-Comprising Cons. 1, 2 and 3, East of side line 10; and Cons. 4 and 5, East of side line 15.
- 10 Polling Sub-division No. 2:-Comprising Cons. 4 and 7, Lot 1 to 15, both inclusive; Con. 6 and 7, West of side line 15; Con. 8, West of side line 5, and Lake Shore Range, Lots 31 to 40 inclusive. Polling Sub-division No. 5:-Comprising Cons. 6 and 7, east of side line 15; and Cons. 8 and 9, East of sideline 10.
- 11 Polling Sub-division No. 3:-Comprising of Con. 8, Lots 6 to 10 inclusive; Cons. 9, 12, 13 and 14 West of side line 10; Cons. 10, 11, West of side line 15, and Lake Range, North from Lot 40, Polling Subdivision No. 4:-Comprising Cons. 10 and 11, East of side line 15, and Cons. 12, 13 and 14, East of side line 10.

γ

PROVINCE OF ONTARIO

96 DISTRICT OF BRUCE NORTH

Enumeration Area

TOWNSHIP OF EASTNOR

- 12 Polling Sub-division No. 1:-Comprising Cons. 2, 3, 4, 5, 6, 7, 8, 9 and 10 E., N. of the 20th sideroad; Polling Sub-division No. 3:-Comprising Lots 1 to 5, Cons. 4, 5, 6, and 7 and Lots 1 to 15, Cons. 8, 9, 10, 11, 12, 13 and 14 E. and Lots 16, 17 and 18 Con. 8 and Lot 16, Concession 9 E.B.R. Polling Sub-division No. 4:-Comprising Lots 1 to 20, Cons. 2, 3, 4 and 5 E., and Lots 6 to 20, Cons. 6 and 7 E. also Barrier Island.
- 13 Polling Sub-division No. 2:-Comprising Con. 1 E to Lake Huron, Lots 1 to 30. Polling Sub-division No. 5:-Consisting of Lots 30 to Town Line of Lindsay, Con. 1 E to Lake Huron. Also Lyal Islands and other small Islands off the west Coast of Eastnor Township.

TOWNSHIP OF KINCARDINE

- 14-/6 Polling Sub-division No. 1:-Comprising Lots 16 to 30, Con. A; Lots 1 to 15, Cons; 4 and 5; Lots 1 to 30, Cons. 1 and 2, and 3 North and South of Durham Road. Polling Sub-division No. 5:-Consisting of Lots 31 to 70 Cons. A, B, C; and Lots 5 to 1, Cons. 6, 7, 8, 9, 10, 11, and 12.
- 15 Polling Sub-division No. 2:-Comprising of Lots 31 to 70, Cons. 1, 2 and 3, North and South of Durham Road, and Lots 16 to 35, Cons. 4 and 5.
- Polling Sub-division No. 3:-Comprising Lots 21 to 35, Cons. 6,7,8,9,
 10, 11 and 12. Polling Sub-division No. 4:-Comprising Lots 6 to 20,
 Cons. 6, 7, 8, 9, 10, 11 and 12.

TOWNSHIP OF LINDSAY

17 Polling Sub-division No. 1, 2, 3 and 4:-Comprising all of the Township of Lindsay.

TOWNSHIP OF SAUGUEN

18,19 Polling Sub-division No. 1:-Comprising lots 9 to 18 inclusive, Gores A and B Con. 10; Lots 9 to 13 inclusive, Gore 17, Con. 11; Lots 9 to 13 inclusive, Cons. 12, 13, 14, 15, 16; Lots 1 to 4 inclusive, R.R.A. Lots 1, 2, 3, R.R.B.; Lots 34 to 39 inclusive, Range West Elora Road; Lots 46 to 60 inclusive, Lake Range, Polling Sub-division No. 5:-Comprising Lots 1 to 33 inclusive, Range West Elora Road, and Saugeen Road, all River Range C; Lots 18 to 26 inclusive, Con. 7; Lots 15 to 23 inclusive, Con. 8; Lots 15 to 21 and A, Con. 9, and Lot 19, Con. 10, and Lots 5 to 14 inclusive, River Range A, also Chanty Island.

PROVINCE OF ONTARIO

96 DISTRICT OF BRUCE NORTH

Enumeration

Area

TOWNSHIP OF SAUGBEN (Con.)

/8,19 Polling Sub-division No. 2:-Comprising Lots 6 to 20 inclusive, Con. 5; Lots 8 to 20 inclusive, Con. 6, Lots 9 to 17 inclusive, and A. Con. 7; Lots 9 to 14 inclusive, Con. 8; Lots 9 to 14 inclusive, Con. 9; Lots 21 to 38 inclusive and 43, 44, 45, Lake Range. Folling Sub-division No. 3:-Comprising Lots 1 to 20 inclusive, Cons. 1, 2, 3; Lots 5 to 20, Con. 4; Lots 1 to 20 inclusive, Lake Range. Folling Sub-division No. 4:-Comprising Lots 21 to 39 inclusive, Con. 1; Lots 21 to 35 inclusive, Con. 2; Lots 21 to 33 inclusive, Con. 5; Lots 21 to 30 inclusive Cons. 4 and 5; Lots 21 to 28 inclusive, Con. 6.

TOWNSHIP OF ST. EDMUNDS

20 Polling Sub-division No. 1:-Comprising that part of the Township of St. Edmunds lying south of 50th Sideroad. Polling Sub-division No. 2:-Comprising that part of the Township lying North of the 50th Sideroad; including Tobermory and the Islands adjacent to the Township of St. Edmunds forming part thereof.

TOWN OF KINCARDINE

- 21,22, Polling Sub-division No. 1:-Comprising all that portion of the Town of Kincardine situated on the East side of Queen Street, and on the South 14,16 side of Wellington Street and of a line of said street produced to Queen Street. Polling Sub-division No. 2:-Comprising all that portion of said Town of Kincardine lying East of Queen Street from Wellington Street to Lampton Street, and south of Lampton Street from Queen Street to Victoria Street and East of Victoria Street from Lampton Street to Durham Street and south of Durham Street from Victoria Street to Goderich Street and Saugeen Road. Polling Sub-division No. 3:-Comprising that part of the said Town of Kincardine lying East of Queen Street from the South side of Broadway Street to Lampton Street, from Queen Street East, to Victoria Street and West of Victoria Street from Lampton Street to Durham Street and north of Durham Street from Victoria Street Goderich Street and Saugeen Road.
- 22 Polling Sub-division No. 4:-Comprising that part of the said Town of Kincardine situated on the east side of Queen Street and North of Broadway Street East. Polling Sub-division No. 5:-Comprising that part of the said Town of Kincardine lying West of Queen Street and North of Broadway Street:-Polling Sub-division No. 6:-Comprising that portion of the said Town of Kincardine lying West of Queen Street and South of Broadway Street and North of Harbour Street. Polling Sub-division No. 7:-Comprising that part of the said Town of Kincardine lying West of Queen Street and South of Harbour Street.

(4)

PROVINCE OF ONTARIO

96 DISTRICT OF BRUCE NORTH

Enumeration Area

TOWN OF SOUTHAMPTON

- 23,18,19 Polling Sub-division No. 1:-Comprising that area of the Town of Southampton situated on the South side of High Street and on the West side of Albert Street. Polling Sub-division No. 2:-Comprising that area of the Town of Southampton situated on the South side of High Street and on the East side of Albert Street
- 24 Polling Sub-division No. 3:-Comprising that area of the Town of Southampton on the North Side of High Street and on the east side of Albert Street, and all that portion of said Town of Southampton situated on the North side of the Saugeen. Polling Sub-division No. 4:- Comprising that area of the Town of Southampton situated on the West side of Albert Street and on the North side of High Street to the South bank of the Saugeen River.

TOWN OF WIARTON

- Polling Sub-division No. 1:-Comprising that portion of the Town of Wiarton lying North of William Street from the westerly limits to
 Berford Street, and North of Division Street from Berford Street Easterly to Colpoy's Bay. Polling Sub-division No. 4:-Comprising that portion of the Town of Wiarton lying west of Berford Street and south of William Street.
- 26 Polling Sub-division No. 2:-Comprising that portion of the Town of Wiarton South of Division Street and the extension of the boundary line between Lots Nos. 1 and 2, E.B.N.D. into Colpoy's Bay and between Berford Street and Brown Street and its extension into Colpoy's Bay. Polling Sub-division No. 3:-Comprising that portion of the Town of Wiarton lying east of Brown Street.

VILLAGE OF HEPWORTH

27,3,5 Polling Sub-division No. 1:-Consisting of all the village of Hepworth.

VILLAGE OF LIONS' HEAD

28,12,13 Polling Sub-division No. 1:-Consisting of all the Village of Lions' Head.

VILLAGE OF PORT ELGIN

29,18,19 Polling Sub-division No. 1:-Comprising that area of the village of Port Elgin on that East side of Goderich Street and on the North Side of Green Street. Polling Sub-division No. 3:-Comprising that area of the Village of Port Elgin on the Mest side of Goderich Street and on the South Side of Green Street.

(5)

PROVINCE OF ONTARIO

96 DISTRICT OF BRUCE NORTH

Enumeration

Area

VILLAGE OF PORT ELGIN (Con.)

29, 50,18,19 Polling Sub-division No. 2:-Comprising that area of the Village of Port Elgin on the East Side of Goderich Street and on the South Side of Green Street. Polling Sub-division No. 4:-Comprising that area of the Village of Port Elgin on the West Side of Goderich Street, and on the North Side of Green Street.

VILLAGE OF TARA

- 51 Polling Sub-division No. 1:-Comprising that part of the village of
- G-8 Tara lying East of the centre of Young Street. Polling Division No. 2:-Comprising that part of the Village of Tara lying West of the centre of Young Street.

VILLAGE OF TIVERTON

52 Polling Sub-division No. 1:-Comprising all the said Village of Tiverton.

INDIAN RESERVES

- 33 CAPE CROKER RESERVE Consisting of all Cape Croker Reserve.
- 54 SAUGEEN RESERVE & CHIEF POINT RESERVE. Consisting of all Saugeen Reserve.

PROVINCE OF ONTARIO

97 DISTRICT OF BRUCE SOUTH

Enumeration Area

2

- · .

BRANT TOWNSHIP

1-7 Polling Sub-Division No. 1:-Consisting of that portion from Concession 1 to 3, both inclusive, South Durham Road from the Saugeen River to Townline Brant and Greenjeck; also Concessions 1 to 5, both inclusive, North Durham Road, from Saugeen River to Concession "B" excepting the northerly parts of lots numbers 1 and 2 in Concession 5; also Lots 1 to 4, both inclusive, Concession "B"; and also lots numbers 1 to 9, both_inclusive, Concession "A".

Polling Sub-Division No. 2:-Consisting of that portion from the Saugeon River to Lot number 45, inclusive, An Concessions 1 (exclusive of the town of Walkerton), 2 and 3 both North and South of the Durham Road, (excepting lots numbers 22 and 23 in Concession 3 North Durham Road); also from lots 15 to 20 inclusive, in Concessions 4 and 5.

5 Polling Sub-Division No. 3:-Consisting of that portion from lots 46 to 74, both inclusive, in Concessions 1, 2 and 3, both North and South of the Durham Road; also from lets 21 to 34, both inclusive, in Concessions 4 and 5.

- 4 Polling Sub-Division No. 4:-Consisting lots numbers 10 to 26, both inclusive, in Concession "A"; also lots numbers 5 to 16, both inclusive, in Concession "B"; also northerly parts of lots 1 and 2 in Concession 5; also those lots West of the Saugeen River in Concessions 8 and 9; and also lots numbers 1 to 4, both inclusive, in Concessions 6 and 7.
- 5 Polling Sub-Division No. 5:-Consisting of that portion from Concessions 10 to 15, both inclusive, West of the Saugeen River; also from Lots 27 to 41, both inclusive, in Concession "A", and also lots 19 to 31, both inclusive, in Concession "B".
- 6 Polling Sub-Division No. 6:-Consisting of that portion from the Saugeen River, to Lot number 21, inclusive, in Concessions 12, 13, 14 and 15; also from the Saugeen River to Lot number 18, inclusive, in Concessions 10 and 11; also lots numbers 14 to 19 both inclusive, in Concession 9; and also lots 17, 18 and 19 in Concession 8.
- 7 Polling Sub-Division No. 7:-Conditions of that portion from Lots number 22 to 29, both inclusive, in Concessions 6 to 15, both inclusive; also Lots number 20 and 21 in Concessions 8 and 9; and also Lots numbers 19 to 21, both inclusive, in Concessions 10 and 11.
- 8 Pelling Sub-Division No. 8:-Consisting of that portion from Lot number 30, inclusive, in Concessions 6 to 15, both inclusive, to the easterly limit of the township of Brant.

PROVINCE OF ONTARIO

97 DISTRICT OF BRUCE SOUTH

Enumeration

Area

BRANT TOWNSHIP (Con.)

9 Polling Sub-Division No. 9:-Consisting of that portion from the Saugeen River to Lot Number 13, inclusive, in Concession 9; also from the Saugeen River to Lot number 16, inclusive, in Concession 8; also from lots numbers 5 to 21, both inclusive, in Concessions 6 and 7; also from the Saugeen River to Lot number 14, inclusive, in Concessions 4 and 5; and also lots numbers 22 and 23 in the 3rd Concession, North of the Durham Road.

CARRICK TOWNSHIP

- 10-16 Polling Sub-Division No. 1:-Consisting of Lots 16 to 24, both inclusive, and 27 to 35, both inclusive, in Concessions "C" and "D"; lots 11 to 15, both inclusive, Concessions 10 and 11; lots 1 to 13, both inclusive, in Concessions 6 and 7; lots 1 to 9, Concession 8; lots 16 to 22, Concession "B" lots 11 to 18, Concession 5; and lots 11 to 15, Concession 4.
- 11 Polling Sub-Division No. 2:-Consisting of Lots 3 to 18, both inclusive in Concessions 14 and 15; lots 6 to 18, both inclusive, in Concession 12 and 13.
- Polling Sub-Division No. 3:-Consisting of lots 16 to 34, Concession "A" both inclusive, lots 23 to 30, both inclusive, in Concession "B"; lots 1 to 4, both inclusive, Concessions 10 and 11; and lots 1 to 15, both inclusive, in Concessions "C" and "D"; lots 1 and 2 in Concession 15; and lot 2 in Concession 14.
- 13 Polling Sub-Division No. 4:-Consisting of Lots 1 to 15, both inclusive, in Concessions "A" and "B"; lots 1 to 15, both inclusive, in Concesssions 1, 2 and 3; and lots 1 to 10, both inclusive, in Concessions 4 and 5.
- Polling Sub-Division No. 5:-Consisting of lots 36 to 54, both inclusive, in Concession "C"; lots 36 to 52, both inclusive, in Concession "D"; lots 16 to 34, both inclusive, in Concessions 1, 2, 3 and 4; lots 25 to 34, both inclusive, Concession 5.
- 15 Polling Sub-Division No. 6:-Consisting of Lots 26 to 34, both inclusive, in Concessions 10 and 11; and lots 19 to 34, both inclusive, in Concessions 12, 13, 14 and 15.
- 16 Polling Sub-Division No. 7:-Consisting of lots 21 to 34, both inclusive, in Concession 6; lots 20 to 34, both inclusive, in Concession 7; lots 16 to 34, both inclusive, in Concessions 8 and 9, and Lots 16 to 25, both inclusive, in Concessions 10 and 11.

PROVINCE OF ONTARIO

97 DISTRICT OF BRUCE SOUTH

.

Enumeration Area

CULROSS TOWNSHIP

- 17-21 Polling Sub-Division No. 1:-Consisting of Lots 1 to 10, both inclusive, Concession 1, 2 and 3; also Lots 1 to 7, both inclusive, Concession "A". Polling Sub-Division No. 2:-Consisting of Lots 11 to 35, both inclusive. Concession 1. 2 and 3.
- 18 Polling Sub-Division No. 3:-Consisting of Lots 1 to 35, both inclusive, Concessions 4, 5 and 6; exclusive of the Village of Teeswater in Concessions 5 and 6; also Lots 8 to 15, both inclusive, Concession "A".
- 19 Polling Sub-Division No. 4:-Consisting of Lots 1 to 35, both inclusive, Concessions 7, exclusive of the Village of Teeswater, 8 and 9; also Lots 16 to 20, both inclusive, Concession "A".
- 20 Polling Sub-Division No. 5:-Consisting of Lots 7 to 27, both inclusive, Concessions 10 and 11; lots 7 to 22, both inclusive, Concession 12; Lots 6 to 22, both inclusive, Concession 13; Lots 7 to 22, both inclusive, Concessions 14 and 15. Polling Sub-Division No. 7:-Consisting of Lots 28 to 35, both inclusive, Concessions 10 and 11; Lots 23 to 35, both inclusive, Concessions 12, 13, 14 and 15.
- 21 Polling Sub-Division No. 6:-Consisting of Lots 1 to 6, both inclusive, Concessions 10, 11, and 12; Lots 1 to East half of 6, both inclusive, Concession 13; Lots 1 to 6, Concessions 14 and 15; Lots 21 to 38, both inclusive, Concession "A".

ELDERSLIE TOWNSHIP

- 22-25 Polling Sub-Division No. 1:-Comprising Lots on Concessions 1, 2 and 3, from the Saugeen River to the Town Line of Sullivan; and Lots on Concession 4 and 5 from Lot 18 inclusive to the Town line of Sullivan.
- 23 Polling Sub-Division No. 2:-Comprising all Lots on Concessions "A" and "B"; Lots 1, 2, 3, 4, 5 on Concessions 8, 9, 10, 11, 12, 13, 14, and Lots on Concessions 1, 2, 3, from Concession "B" to the Saugeen River.
- 24 Polling Sub-Division No. 3:-Comprising Lots on Concessions 10, 11, 12, 13, 14 from the 5th Sideline to the Township of Sullivan.
- 25 Polling Sub-Division No. 4:-Comprising Lots on Concessions 4 and 5 from Concession "B" to Lot 17, inclusive, and Lots on Concessions 6 and 7, from Concession "B" to the Townline of Sullivan, and Lots on Concessions 8 and 9 from the 5th side-line to the Townline of Sullivan.

(3)

PROVINCE OF ONTARIO

97 DISTRICT OF BRUCE SOUTH

Enumeration

Area

GREENOCK TOWNSHIP

- 26-33 Polling Sub-Division No. 1:-Commencing at Lot 40, South Durham Road, at Culross Boundary, on the 15th sideroad; thence north to the blind line between the 3rd and 4th Concessions; thence west to the 30th sideroad; thence south to the blind line between the 4th Concession and the 1st Concession, North Durham Road; thence west to Kinloss Boundary; thence south to Culross Boundary; thence East to sideline 15.
- 27 Polling Sub-Division No. 2:-Consisting of Lot 41 at Culross boundary, on the 15th side road, thence north to the blind line between the 3rd and 4th Concessions; thence east to lot 6, inclusive, Concession "A"; thence south along town line to Culross boundary; thence west to the place of beginning.
- Polling Sub-Division No. 3:-Commencing at town line Greenock and Brant, between lots 6 and 7, Concession "A"; thence west on blind line between the 3rd and 4th Concessions, to the 20th side road; thence north to the blind line between the 9th and 10th concessions; thence east to the base line; thence south to lot 15, Concession "A"; thence east along the line between lots 15 and 16, Concession "A", to Brant Boundary, thence south to place of beginning.
- 29 Polling Sub-Division No. 4:-Commencing at lot 16, Concession "A" at Brant boundary; thence west to base line; thence north to blind line between the 9th and 10th concessions; thence west along the said line to the 15th side line; thence north to blind line between the 11th and 12th concessions; thence east to the base line; thence north to concession 12; thence east to town line; thence south to place of beginning.
- 30 Polling Sub-Division 5:-Commencing at lot 29, concession "A" at Brant boundary; thence west to base line; thence south to blind line between llth and l2th concessions; thence west to 15th side line; thence north to blind line between 15th and 16th concessions; thence east to base line; thence south to lot 35 concession A; thence east to Brant boundary; thence south to place of beginning.
- 31 Polling Sub-Division No. 6:-Commencing at lot 36, Concession "A" thence west along the blind line between 15 and 16 concessions to side line 15; thence north to Greenook boundary; thence northeast along said boundary thence south along the boundary of Greenock, Elderslie and Brant to lot 36, concession "A", the place of begining.

(4)

PROVINCE OF ONTARIO

97 DISTRICT OF BRUCE SOUTH

Enumeration

Area

A 📜

GREENOCK TOWNSHIP (Con.)

- 52 Polling Sub-Division No. 7:-Commencing at lot 16, Concession 17; thence south along the 15th side road to the blind line between the 9th and 10th Concessions; thence west along said blind line to the 25th side road; thence north to the concession line between 10th and 11th concessions; thence west to boundary line between Kincardine and Greenock; thence northeasterly to place of beginning.
- 33 Polling Sub-Division No. 8:-Commencing at lot 26, concession 10; thence west along the line between the 10th and 11th Concessions to the Greenock boundary; thence along said boundary to the blind line between the 4th concession and North Durham Road; thence east along said blind line to the 30th side road; thence north to the blind line between the 3rd and 4th concessions; thence east along said blind line to the 20th side road; thence north to the blind line between the 9th and 10th, concessions; thence west along said blind line to lot 26, concession 10, to the place of beginning.

HURON TOWNSHIP

- 34-38 Polling Sub-Division No. 1:-Consisting of Lots 1 to 30, both inclusive, Concession "A" or Lake Range; also Lots 51 to 80, both inclusive, Concession 1; also from 28, inclusive, to Concession "A" in Concessions 2, 3, 4 and 5.
- 35 Polling Sub-Division No. 2:-Consisting of Lot 31, inclusive, Concession "A", to the boundary of Kincardine Township; Lot 28, inclusive, to Concession "A" in Concessions 6, 7, 8, 9, 10, 11 and 12.
- 36 Polling Sub-Division No. 3:-Consisting of Lots from the Boundary of Huron and Kinless to lot 27, inclusive in Concessions 9, 10, 11 and 12.
- 37 Polling Sub-Division No. 4:-Consisting of Lots 1 to 27, both inclusive, in Concessions 5, 6, 7 and 8, except the incorporated Village of Ripley.
- 38 Polling Sub-Division No. 5:-Consisting of Lots 1 to 50, both inclusive, Concession 1; also Lots 1.to 27, both inclusive, Concessions 2, 3 and 4.

KINLOSS TOWNSHIP

39-44 Polling Sub-Division No. 1:-Comprising the first, second and third Ranges North of the Durham Road; and all of the first and second Ranges, and from Lots 1 to 13, inclusive, in the Third Range, South of the Durham Road.

PROVINCE OF ONTARIO

97 DISTRICT OF BRUCE SOUTH

Enumeration

Area

KINLOSS TOWNSHIP (Con.)

- 40 Polling Sub-Division No. 2:-Comprising the Third Range South of the Durham Road from Lot 14, inclusive, to the Eastern Boundary; and all the 11th and 12th Concessions.
- 41 Polling Sub-Division No. 3:-Comprising the whole of the 9th and 10th Concessions; and lots 1 to 23, inclusive, in the 8th Concession; and from lots 1 to 21, inclusive, in the 7th Concession; and from lots 1 to 20, inclusive, in the 5th and 6th Concessions.
- 42 Polling Sub-Division No. 4:-Comprising Lots 41 to 80, inclusive, in the first Concession, and lots 1 to 20, inclusive, in Concessions 2, 3 and 4.
- 43 Polling Sub-Division No. 5:-Comprising Lots 29 to 40, both inclusive in Concession 1; Lots 21 to 26, both inclusive, in the 2nd Concession; Lot 21 to 33, both inclusive, in Concessions 3 and 4; Lots 21, inclusive to Culross Boundary in Concession 7; and Lots 24, inclusive, to Culross Boundary in Concession 8.
- 44 Polling Sub-Division No. 6:-Comprising Lots 1 to 28, both inclusive, in the 1st Concession; Lots 27 to 40, both inclusive, in the 2nd Concession; and Lot 34, inclusive, to the Eastern Boundary, in the 3rd and 4th Concessions.

CHESLEY TOWN

- 45 Polling Sub-Division No. 1:-Comprising all that part of Chesley North 2.25 of Mill Street, as per Registered Plan. Polling Sub-Division No. 2:-Comprising all that part of Chesley between Mill Street and First Street and East of Main Street as per Registered Plan.
- 46 Polling Sub-Division No. 3:-Comprising all that part of Chesley between Mill Street and Long Street and West of Main Street as per Registered Plan. Polling Sub-Division No. 4:-Comprising all that part of Chesley South of First Street and South of Long Street as per Registered Plan.

WALKERTON TOWN

47-\$50 Polling Sub-Division No. 1.-2:-Comprising farm lots 29, 30 and 31, North of the Durham Road; also farm lots 29, 30 and 31 South of the Durham Road to the east of the River Saugeen, including the islands in the said river, forming portions of the said farm lots; also all that portion of the Town of Walkerton East of Victoria and South of the Durham Road to South Street, extending to the River Saugeen; also that portion of the said Town of Walkerton lying north of the Durham Road to the Saugeen River, and east of Colborne Street as shown on the Registered map of the Town of Walkerton.

(7)

PROVINCE OF ONTARIO

97 DISTRICT OF BRUCE SOUTH

Enumeration Area

WALKERTON TOWN (Con.)

- 48 Polling Sub-Division No. 3-4:-Comprising all that portion of the Town of Walkerton West of Victoria and South of the Durham Road and East of the West side line or Yonge Street and North and South Street; also that portion of the said Town lying north of the Durham Road and West of Colborne Street to said side line or Yonge Street and South of the Saugeen River; also farm lots 26, 27 and 28 North of the Saugeen River in the First Concession North of the Durham Road.
- 49 Polling Sub-Division No. 5-6:-Comprising farm lots numbers 22, 23, 24, and 25, in Concession One North and Concession One South of the Durham Road, in the said Town of Walkerton.
- 50 Polling Sub-Division No. 7:-South:-Comprising farm lots numbers 22, 23, 24, 25, 26, 27 and 28 and that portion of lot number 29 lying West of the Saugeen River, all in the Second Concession South of the Durham Road and in the Town of Walkerton.

LUCKNOW VILLAGE

51 Polling Sub-Divisions Nos. 1 and 2:-Comprising all of the Village of 39-44 Lucknow.

MILDMAY VILLAGE

52 Polling Sub-Division No. 1:-Comprised of all the Lots in the Village (0-16 of Mildmay.

PAISLEY VILLAGE

53 Polling Sub-Division No. 1:-Comprising all of the Village of Paisley. 22-25

TEESWATER VILLAGE

54 Polling Sub-Divisions Nos. 1 and 2:-Comprising all of the Village of (7-2) Teeswater.

RIPLEY VILLAGE

55 Polling Sub-Divisions Nos. 1 and 2:-Comprising all of the Village of 34-38 Ripley.

PROVINCE OF ONTARIO

98. DISTRICT OF CARLETON

Enumeration Area

FITZROY

1-4 No. 1. - Comprising the 1st, 2d and 3d cons., from lots 1 to 15 inclusive and the West half of the 4th con. from lots 1 to 13 inclusive.

+

- 2 No. 2. Comprising the 4th con. from lot 14 to the Northern Boundary of the Township, and the 5th, 6th and West half of the 7th cons. from lot 16 to the Mississippi Snye. - No. 7 - Comprising part of the 6th, 7th and West half of the 7th cons. from the Mississippi Snye to the Ottawa River, at or near lot 23, Con. 6.
- No. 3. Comprising the East half of the 7th, 8th, 9th, 10th, 11th and 12th cons. from lots 16 to 27 and Letter Lots A, B; C, D, and E, except Victoria and other islands lying in that part of Con. 9 in lots 23 and 24 - No. 4 - Comprising the East half of the 8th, 9th, 10th, 11th and 12th cons. from lots 1 to 15 inclusive. No. 8 - Comprising Victoria and other islands lying in Con. 9 in lots 23 and 24.
- No. 5. Comprising the 1st, 2d, and 3d cons. from lots 15 to 27 inclusive.
 No. 6. Comprising the East not f of the 4th cons. from lots 1 to 13 inclusive, and the 5th, 6th and 7th and West half of the 8th cons. from lots 1 to 15 inclusive.

GOULBURN TOWNSHIP

- 5-7 No. 1. Comprising lots 1 to 15, inclusive, on the 1st, 2d, and 3d cons. and from lot 11 to 15 inclusive, on the 4th cons. - No. 2 - Comprising, lots 1 to 10 inclusive on the 4th con. lots 1 to 15 inclusive on the 5th con., lots 6 to 15 inclusive on the 6th and 7th cons., and lots 11 to 15 inclusive on the 8th con.
- 6 No. 5. Comprising lots 1 to 5 inclusive on the 6th and 7th cons., lots 1 to 10 inclusive on the 8th and 9th cons., lots 1 to 15 inclusive on the 10th cong, and lots 1 to 12 inclusive on the 11th and 12th cons.
- 7 Now, 4. Comprising lot 16 on the 5th con., lots 16 to 21 inclusive on the 5th con., lot 16 inclusive to the Town Line of Nepean on the 7th and 8th cons., and lot 11 to the Town Line of Nepean on the 9th con.
- 8 No. 5. Comprising lot 16 inclusive to the Town Line of Nepean on the 10th con. and lot 13 inclusive to the Town Line of Nepean on the 11th and 12th cons.
- 9 No. 6. Comprising lot 16 inclusive to the Town Line of Nepean on the lst, 27, 3d and 4th Cons, lot 17 inclusive to the Town Line of Nepean on the 5th Con. and lot 22 inclusive to the Town Line of Nepean on the 6th con.

PROVINCE OF ONTARIO

98. DISTRICT OF CARLETON

Enumeration Area

NORTH GOWER TOWNSHIP

- 10-14 No. 1. Comprising the 4th con. from the side road between lots 10 and 11 to the side road between lots 20 and 21 and the West half of the 3d con., from the side road between lots 10 and 11 to the line between 10ts 15 and 16 and the whole of the 3d con., from the line between lots 15 and 16 to the side road between lots 20 and 21. No. 2. - Comprising the 4th con. from the side road between lots 20 and 21 to the side line between lots 32 and 33 and the 3d con., from the side line between lots 20 and 21 to the centre of lot 26 and the West half of the 3d Con., from the centre of lot 26 to the side road between lots 30 and 51.
- 11 No. 3. Comprising the rear half of con. A, from the side road between lots 10 and 11 to the side road between lots 15 and 16 and the whole of con. A, and the broken front from the side road between lots 15 and 16 to the Rideau River and the front half of the 1st con. from the side road between lots 10 and 11 to the side road between lots 15 and 16 and the whole of the 1st con. from the side road between lots 15 and 16 to the Rideau River and the whole of 2d con. from the side road between lots 15 and 16 to the side line between lots 25 and 26 and the front half of the said con. from the side road between lots 25 and 26 to the side road between lots 30 and 31.
- 12 No. 4. Comprising the whole of Con. A and the broken front from the town line between North Gower and Nepean to the side road between lots 10 and 11, and the East half of Con. A from the said side road between lots 10 and 11 to the side road between lots 15 and 16 and the East half of the 1st con. from the said town line between North Gower and Nepean to the side road between lots 10 and 11.
- 13 No. 5. Comprising the whole of cons. 2, 3 and 4 from the town line of North Gower and Nepean to the side road between lots 10 and 11 and the West half of the 1st con. from the town line of Nepean to the side road between lots 15 and 16 and the whole of con. 2 from the side road between lots 10 and 11 to the side road between lots 15 and 16 and the East half of con. 3 from the side road between lots 10 and 11 to the side road between lots 15 and 16.
- 14 No. 8. Comprising the whole of the Ath con. from the side line between lots 32 and 33 to the Rideau River and the East half of the 3d con. from the centre of let 26 to the side line between lots 30 and 31 and the whole of the 3d con. from the side line between lots 30 and 31 to the Rideau River and the West half of the 2d con. from the side road between lots 25 and 26 to the side line between lots 30 and 31 and the whole of the 2d con. from the side line between lots 30 and 31 and the Rideau River.

(2)

PROVINCE OF ONTARIO

(3)

98. DISTRICT OF CARLETON

Enumeration Area

HUNTLEY TOWNSHIP

- 15-19 No. 1. Comprising that portion of the township of Huntley from the town line between Huntley and Goulbourn, to the dividing line between lots 10 and 11 on cons. 1 and 2, and to the dividing line between lots 12 and 13 on cons. 3, 4, 5 and 6.
- 16 No. 2. Comprising that portion of the township of Huntley from the dividing line between lots 12 and 13 to the town line between the town-ships of Huntley and Fitzroy on cons. 3, 4, 5 and 6.
- 17 No. 3. Comprising that portion of the township of Huntley from the town line between the townships of Huntley and Goulbourn to the side road between lots 15 and 16 on cons. 7, 8, 9, 10, 11 and 12.
- 18 No. 4. Comprising that portion of the township of Huntley from the side road between lots 15 and 16 to the town line between the townships of Huntley and Fitzrey on cons. 7, 8, 9, 10, 11, 12.
- 19 No. 5. Comprising that portion of the Township of Huntley from the dividing line between lots 10 and 11 to the town line between Huntley and Fitzroy on cons. 1 and 2.

MARCH TOWNSHIP

- 20 No. 1. Comprising all that portion of the Township of March south of the Side line between lots 15 and 16.
- 21 No. 2. Comprising all that portion of the Township of March north of the Side Line between lots 15 and 16.

MARLBORO TOWNSHIP

22 No. 1. - Commencing at lot 1 on the 1st, 2d, 3d, 4th and 5th cons. also the broken front to lot 13, inclusive. No. 2. - Commencing at lot 14 to let SO in the 1st, 2d, 3d, 4th and 5th cons., and the broken front from lot 14 to 30.

23

No. 3. - Commencing at lot 1 on the 5th and 7th cons. to lot 16, and on the 5th, 9th and 10th cons., to lot 12, inclusive. No. 4. - Commencing at lot 17 in the 6th and 7th cons. and at lot 13 in the 8th, 9th and 10th cons., to lot 30 inclusive.

PROVINCE OF ONTARIO

(4)

98. DISTRICT OF CARLETON

Enumeration

Area

NEPEAN TOWNSHIP

- 24-37 (No. 1. Comprising lots 1 to West half of 18, inclusive in con. 2, 0.F. and lots 1 to 16 inclusive in con. 1, 0.F., and lots 1 to 11 inclusive in con. A, 0.F., and lots 1 to 6 inclusive in con. B, 0.F., and lots 31 to 35 inclusive in cons. 2, 3, 4, 5, 6, R.F. and lots 26 to 30 inclusive in con. 3, R.F., and lots 28 to 30 inclusive in con. 4, R.F.) (No. 4. - Comprising lots 15 and all lots South thereof in cons. 1, 2, 3, R.F.)
- No. 2 Comprising lots 16 to 30 in con. 1 and 2 and lot 30 and all lots between it and the Rideau River in cons. A. and B, R.F.
- 26 No. 3. Comprising lots 1 to 15 inclusive in cons. 4, 5 and 6 R.F. No. 5.- Comprising lots 16 to 25 inclusive in con. 3, lots 16 to 27 inclusive in con. 4, and lots 16 to 30 in cons. 5 and 6,R.F.
- 27 No. 6. Comprising lots 17 to 22 inclusive in con. 1, O.F. No. 7. -Comprising lots East half of 18 to 25 inclusive in con. 2, O.F. -No. 8. - Comprising lots 23 to 25 inclusive in con. 1, O.F.
- 28 No. 9. Comprising lots M and N in Cons. A and B, R.F., lots 31 to 35 inclusive in cons. 1, A and B, R.F., and the South halves of lots 26 to 30 in con. 2, O.F.
- 29 No. 10. Comprising Woodroffe Avenue to West side of 2d Avenue, McKellar Townsite being lots 26, 27 and part of 28, con. 1, O.F. and the North half of lots 26 and 27 and the North West quarter of lot 28, in con. 2, O.F. - No. 11. - Comprising lots 29 and McKellar Townsite/of 2d Avenue, in con. 1, O.F., and the North half of Lot 29 and the North East quarter of Lot 28 in con. 2, O.F.
- 30 No. 12. Comprising lots 30 and 31 in con. A., O.F., North of the C.P.R. track to Ottawa River.
- 31 No. 13. Comprising lot 30 in con. 1, O.F. North of the Richmond Road. No. 14. - Comprising the area bounded on the North by the Richmond Road, on the South by Princess Ave., on the East by Main Street, on the West by Golden Avenue, being part of lot 30 in 1, O.F.
- 32 No. 15. Comprising North half of lot 30, con, 2, 0.F., and that part of lot 30 South of Princess Ave., con. 1, 0.F. lying between Main Street and Golden Ave.
- 33 No. 16. Comprising lot 31 from Richmond Road to southerly boundary of lot 30 on the east side of Strathcona Ave., produced westerly to the easterly boundary of Main St., Westboro, between lots owned by Stratton and Kemp.

PROVINCE OF ONTARIO

98. DISTRICT OF CARLETON

Enumeration	
Area	

- 34 No. 17. Comprising lot 31 South of the South boundary of lot 30 produced Westerly to Main Street, and bounded on the West by the East side of Main Street, and on the South by Carling Ave., and on the East by the dividing line between lots 31 and 32, and on the North between lots owned by Stratton and Kemp.
- 35 No. 18. Comprising lot 31 on the North side of the Richmond Road being bounded on the South by the Richmond Road and on the North by Pacific Street and on the East by the dividing line between lots 31 and 32 and on the West by the East side of Main Street.
- 36 No. 19. Comprising lots 32, 33, 34 and 35, North of the C.P.R. tracks and part of lot 36 still remaining in the Township of Nepean in con. A, O.F. - No. 20. - Comprising lots 32 and 33 lying North of the Ottawa Electric Ry., in con. 1, O.F., bounded on the east by the city limits, North by the C.R. Ry., on the West by the boundary between lots 31 and 32, and on the south by the Ottawa Electric Ry.
- 37 No. 21. Comprising lots 32 and 33 in con. 1, O.F., area lying south of Ottawa Electric Ry., and the south boundary of Clare Street, being bounded on the North by the Ottawa Electric Ry., on the South by the North boundary of Clare Street, produced Easterly to the City Limits, and on the West by the dividing line between lots 31 and 32 and on the East by the City Limits. No. 22. Comprising lots 32 and 35 in con. 1, O.F., area lying south of Clare Street to Carling Avenue, being bounded on the South by Carling Ave., on the North by Clare Street, produced Easterly to the City Limits, and bounded on the South by Carling Ave., by the North by Clare Street, produced Easterly to the City Limits, and bounded on the West by the dividing line between lots 31 and 32.
- 38 No. 23. Comprising lots I, K, L, West of the Merivale Road Con. A., R.F., being bounded on the North by Carling Avenue, on the West by Clyde Ave., on the South by the South boundary of Lot L, and on the East by the Merivale Road.
- 39 No. 24 and 25. Comprising lots I, K, and L, East of the Merivale Road, Con. A, R.F., that part of I, K, and L, still remaining in the Township of Nepsan, Con. B., R.Z., bounded on the North and East by the City Limits, on the South by the South boundary of Lot L, and on the West by Fisher Ave.

TORBOLTON TOWNSHIP

- 40 No. 1. Comprising all that pertion of Torbelton northwest of let No. 13.
- 41 No. 2. Comprising all that portion of Torbolton southeast of lot No. 14.

PROVINCE OF ONTARIO

(6)

98. DISTRICT OF CARLETON

Enumeration

Area

CITY OF OTTAWA (DALHOUSIE WARD)

- 42 No. 15. ~ All that part of Dalhousie Ward bounded as follows: On the North by Somerset Street, on the South by C.N.Ry., and on the West by Bayswater Ave. No. 16. - All that part of Dalhousie Ward bounded as follows: On the North by Wellington Street, on the South by Laurel Street, on the East by Bayswater Avenue, and on the West by Irving Avenue. No. 17. - All that part of Dalhousie Ward bounded as follows: On the North by Laurel Street, on the South by Gladstone Avenue, on the East by Bayswater Avenue and on the West by Irving Avenue. No. 18. -All that part of Dalhous: Ward bounded as follows: On the North by Gladstone Avenue, on the Bouth by the C.N.Ry., on the East by Bayswater Avenue and on the West by Irving Avenue.
- 43 No. 19. All that part of Dalhousie Ward bounded as follows: On the North by Wellington Street, on the South by C.N. Ry., on the East by Irving Avenue and on the West by Fairmont Avenue. No. 20. - All that part of Dalhousie Ward bounded as follows: On the North by Wellington Street, on the South by the C.N. Ry., on the East by Fairmont Avenue and on the West by the Rear line of the lots fronting on the East side of Melrose Avenue. No. 21. - All that part of Dalhousie Ward bounded as follows: On the North by Wellington Street, on the South by the C.N. Ry., on the East by the rear line of the lots fronting on the East side of Melrose Avenue, and on the West by the rear line of the lots fronting on the West side of Melrose Avenue.
- 44 No. 22. All that part of Dalhousie Ward bounded as follows: On the North by Wellington Street, on the South by Glastone Avenue, on the East by the rear line of lots fronting on the East side of Sherbrooke Street and on the West by Parkdale Avenue. No. 23 - All that part of Dalhousie Ward bounded as follows: On the North by Gladstone Avenue, on the South by the C.N. Ry., on the East by the rear line of the lots on the East side of Sherbrooke Street, and on the west by Beverley Street. No. 24. - All that part of Dalhousie Ward bounded as follows: On the North by Gladstone Avenue, on the South by the C.N. Ry., on the East by Beverley Street and on the West by Parkdale Avenue.
- No. 25. All that part of Dalhousie Ward bounded as follows: On the North by Wellington Street, on the South by the CNN. Ry., on the Hast by Parkdale Ave., and on the West by Hamilton Avenue from Wellington Street to Tyndale Avenue and Hinton Avenue from Tyndale Avenue to the C.N.Ry. Tracks. No. 26. - All that part of Dalhousie Ward bounded as follows: On the North by Wellington Street, on the South by Tyndale Avenue, on the East by Hamilton Avenue and on the West by Holland Avenue. No. 27. - All that part of Dalhousie Ward bounded as follows: On the North by Wellington Street, on the South by the C.N.Ry., on the East by Holland Avenue, from Wellington to Tyndale and Hinton from Tyndale to the C.N.Ry., and on the West by Harmer Street from Wellington to Byron Street, Westerly en Byron Street to Clarendon Avenue, Southerly on Clarendon Avenue to Kenora Street, Easterly on Kenora Street to Harmer Street and Southerly on Harmer Street to the C.N.Ry.

PROVINCE OF ONTARIO

(7)

98. DISTRICT OF CARLETON

Enumeration
Area

- 46 No. 28. All that part of Dalhousie Ward bounded as follows: On the North by Wellington Street, on the South by Byron Street, on the East by Harmer Street and on the West by Clarendon Avenue. No. 29. - All that part of Dalhousie Ward bounded as follows: On the North by Wellington Street, on the South by Byron Street, on the East by Clarendon Avenue, and on the West by the City Limits.
- 47 No. 50. All that part of Dalhousie Ward bounded as follows: On the North by Kenora Street, on the South by C.N.Ry, on the East by Harmer Street and on the West by Clarendon Avenue. No. 31. - All that part of Dalhousie Ward bounded as follows: On the North by Byron Street, on the South by C.N.Ry., on the East by Clarendon Avenue and on the West by the City Limits.
- 48 No. 32. All that part of Dalhousie Ward bounded as follows: On the North by the C.N.Ry., on the South by Carling Amenue, on the east by Irving Avenue and on the West by the City Limits.
- 49 No. 33. All that part of Dalhousie Ward bounded as follows: On the North by the C.N.Ry., on the south by Beech Street, on the East by Railway Street and on the West by Irving Avenue. No. 34. - All that part of Dalhousie Ward bounded as follows: On the North by Beech Street, on the South by Carling Avenue, on the East by Railway Street and on the West by Irving Avenue.

CITY OF OTTAWA (VICTORIA WARD)

- 50 No. 1. All that part of Victoria Ward bounded as follows: On the North by the Ottawa River, on the South by Burnside Avenue, and Sliddell Street produced to the Ottawa River, on the East by the Ottawa River and on the West by the City Limits. No. 2. - All that part of Victoria Ward bounded as follows: On the North by Burnside Avenue and Sliddell Street produced to the Ottawa River, on the South by Lyndale Avenue, produced on the East by the Ottawa River and on the West by the City Limits. No. 3. - All that part of Victoria Ward bounded as follows: On the North by Lyndale Avenue, produced to the Ottawa River, on the South by the tracks of the $G_{\rm c}P_{\rm c}Ry_{\rm c}$ on the East by the Ottawa River and on the West by the City Limits.
- 51
- No. 4. All that part of Victoria Ward bounded as follows: Commencing at the intersection of Scott Street and Garland Street, thence south on Garland St. to Armstrong St., thence East on Armstrong St. to Hilda St., thence South on Hilda St. to Wellington St., thence East on Wellington St. to the C.P.Ry., Right of Way, thence North on the C.P.Ry. Right of Way to Scott Street, produced, thence West on Scott Street produced to the place of commencement. No. 5. - All that part of Victoria Ward bounded as follows: On the North by Scott Street, on the South by Ladouceur Avenue, on the East by Garland St. and on the West by Merton Street.

(Cochrane)

See 153

Timiskaming North.

CENSUS 1931

PROVINCE OF ONTARIO

98. DISTRICT OF CARLETON

Enumeration Area

52

- No. 6. All that part of Victoria Ward bounded as follows: On the North by Ladouceur Avenue, on the South by Wellington Street, on the East by Garland St. to Armstrong, thence East on Armstrong to Hilda Street, thence South on Hilda Street to Wellington Street, and on the West by Merton Street. No. 7. - All that part of Victoria Ward bounded as follows: On the North by Scott Street, on the South by Ladouceur Avenue, on the East by Merton Street and on the West by Stirling Avenue. No. 8. - All that part of Victoria Ward bounded as follows: On the North by Ladouceur Avenue, on the South by Wellington Street, on the East by Merton Street and on the West by Stirling
- 53 No. 9. All that part of Victoria Ward bounded as follows: On the North by Armstrong Street, on the South by Wellington Street, on the East by Stirling Avenue and on the West by Parkdale Avenue. No. 10. -All that part of Victoria Ward bounded as follows: On the north by Oxford Street from Parkdale Avenue to Hinchey Avenue, and on Ladouceur Avenue from Hinchey Avenue to Stirling Avenue, on the South by Armstrong Street, on the East by Stirling Avenue and on the West by Parkdale Avenue.
- No. 11. All that part of Victoria Ward bounded as follows: On the North by Scott Street, on the South by Oxford Street from Pinehurst Avenue, to Hinchey Avenue, and Ladouceur Avenue, from Hinchey Avenue, to Stirling, on the east by Stirling Avenue, and on the West by Parkdale Avenue to Bullman, thence Easterly on Bullman to Pinehurst Avenue, thence Southerly on Pinehurst Avenue to Oxford Street. No. 12. - All that part of Victoria Ward bounded as follows: On the North by Scott Street, on the South by Wellington Street, on the East commencing at the intersection of Scott and Parkdale, thence Southerly on Parkdale Avenue, to Bullman Avenue, thence Easterly on Bullman Avenue to Pinehurst Avenue, thence Southerly on Pinehurst Avenue to Oxford Street, thence Westerly on Oxford Street to Parkdale Avenue, and Southerly on Parkdale Avenue to Wellington Street and on the West by Holland Avenue.
- 55 No. 13. All that part of Victoria Ward bounded as follows: On the North by Scott Street, on the South by Wellington Street, on the East by Holland Avenue, and on the West by Smirle Avenue. No. 14. - All that part of Victoria Ward bounded as follows: On the North by Scott Street, on the South by Wellington Street, on the East by Smirle Avenue and on the West by the City Limits.

RICHMOND VILLAGE

- 56 No. 1. Comprising the Municipality of the Village of Richmond. 5^{-9}
- 57 ROYAL OTTAWA (LADY GREY SANATORIUM)

CENSUS 1931 Dist: OF Cochrane PROVINCE OF ONTARIO is in 99. DISTRICT OF DUFFERIN - SIMCOE Timiskaming North 153

Enumeration Area

ADJALA TOWNSHIP

- 1-4 Polling Division No. 1. - Includes Lots 1 to 8 inclusive, in Concessions 1, 2, 3, 4, 5, 6, 7, 8.
- Polling Division No. 2. Includes Lots 9 to 16 inclusive, in Concessions 2 1, 2, 3, 4, 5, 6, 7, 8,
- Polling Division No. 3. Includes Lots 17 to 24 inclusive, in Concessions 3 1, 2, 3, 4, 5, 6, 7, 8.
- Polling Division No. 4. Includes Lots 25 to 32 inclusive, in Concessions 4 1, 2, 3, 4, 5, 6, 7, 8.

AMARANTH TOWNSHIP

- Polling Division No. 1. Includes Lots 1 to 9 inclusive, in Concessions 5-7 1, 2, 3, 4 and 5. Polling Division No. 2. - Includes Lots 10 to 20 inclusive, in Concessions 1, 2, 3, 4 and 5.
- 6 Polling Division No. 3. - Includes Lots 21 to 32 inclusive, in Concessions 1, 2, 3, 4 and 5. Polling Division No. 6. - Includes Lots 21 to 32 inclusive, in Concessions 6, 7, 8, 9 and 10.
- 7 Polling Division No. 4. - Includes Lots 1 to 10 inclusive, in Concessions 6, 7, 8, 9 and 10. Polling Division No. 5. - Includes Lots 11 to 20 inclusive, in Concessions 6, 7, 8, 9 and 10.

ESSA TOWNSHIP

- 8-14 Polling Division No. 1. - Comprising all that part of the Township of Essa lying West of the Centre of the 6th Concession and as far North and including Lot 12.
- 9 Polling Division No. 2. - Comprising all that part of the Township of Essa lying between the centre of the 6th Concession and as far East as the centre of the 10th Concession from the Southern Boundary of Lots 13 inclusive, on the 6th, 7th and 8th Concessions and Lot 12 on the 9th and 10th Concessions, except the East Half of Lot 1 in the 9th Concession and West Halves of Lots 1 and 2 on the 10th Concession.
- Polling Division No. 3. Comprising Lots 14 to 24 inclusive, on the 10 East half of the 6th Concession and Lots 14 to 25 inclusive, on the 7th Concession, and Lot 14 to the Northern Limit on the 8th Concession, the West Halves of Lots 13, 14, 15, 16, 17 and the whole of the remaining Lots on the 9th Concessions.

PROVINCE OF ONTARIO

(2)

99. DISTRICT OF DUFFERIN - SIMCOB

Enumeration

Area

- 11 Polling Division No. 4.- Comprising that portion of the Township of Essa from Lot 22 to the Northern boundary on the 1st, 2nd, 3rd, 4th and 5th Concessions, and the West Halves of Lots 23, 24 and all of 25, to the Northern Boundary on the 6th Concession, and from Lot 26, inclusive, on the 7th to the Northern Limit of the said Township.
- 12 Polling Division No. 5.- Comprising all that part of the Township of Essa embracing the 11th and the East Half of the 10th Concession from the Southean Boundaries to the sideline between Lots 10 and 11 and East Half of Lot 1 in the 9th Concession and the East Half of Lots 1 and 2 in the 10th Concession.
- 13 Polling Division No. 6.- Comprising that portion of the Township of Essa embracing the East Half of the 10th Concession and the whole of the 11th Concession from the sideline between Lots 10 and 11 to the Northern Limit of the same, and the East Halves of Lots 13, 14, 15, 16 and 17 in the 9th Concession and the West Halves of the 10th Concession from Lot 13 to the Northern Limit.
- 14 Polling Division No. 7.- Comprising all that part of the Township of Essa lying West of the centre of the 6th Concession from Lots 12 to 22, inclusive.

EAST GARAFRAXA TOWNSHIP

- 15 Polling Division No. 1.- Comprising Lots 11 to North Townline in Concessions 9, 10, 11 and Lots 12 to North Townline in Concessions 12, 13, 14, 15 and the West Half of Lot 12 to North Townline in Concession 16. Polling Division No. 2.- Comprising Lots 1 to 10 in Concessions 9, 10 and 11.
- 16 Polling Division No. 3.- Comprising Lots 1 to 11, inclusive, in Concession cessions 12, 13, 14, 15 and the West Half of Lots 1 to 11 in Concession 16. Polling Division No. 4.- Comprising the East Half on Concession 16, and Concessions, 17, 18, 19, A, B, C.

WEST GWILLIMBURY TOWNSHIP

- 17-2/ Polling Division No. 1.- Comprising Concessions 1, 2, 3, 4, 5, 6, 7, 8,
 9 from Western Townline to sideline between Lots 5 and 6.
- 18 Polling Division No. 2.- Comprising Concessions 1, 2, 3, 4, 5, 6, 7, and 8, Commencing at the sideline between Lots 5 and 6, running to the Eastern Boundary of the Township and Lots 6, 7, 8, 9, 10, 11 and West Half of 12th in the 9th Concession.

PROVINCE OF ONTARIO

99. DISTRICT OF DUFFERIN - SIMCOE

Enumeration

Area

- Polling Division No. S.- Comprising Concessions 10 and 11, commencing at the West townline and ending at Sideline between Lots 5 and 6, and Lots 1, 2, 3, 4, 5, 6, 7, 8, 9, 10 in the 12th, 13th, 14th and 15th Concessions.
- 20 Polling Division No. 4.- Comprising East Half of Lot 12 and Lots 13, 14, 15, 16, 17, 18, 19 in the 9th Concession, and Concessions 10 and 11, commencing at sideline between lots 5 and 6 ending at Eastern Boundary of the Township; Concessions 12 and south Half of Concession 13, commencing at Sideline between Lots 10 and 11 and ending at Eastern Boundary of the Township, excepting North Half of Lots 18, 19, 20, 21, 22, 23 in the 12th Concession and South Half of Lots 18, 19, 20, 21, 22, 23 in the 13th Concession.
- 21 Polling Division No. 5.- Comprising Concessions 14 and 15 from Lot 11 to Eastern Boundary of the Township, and North Half of Lots 18, 19, 20, 21, 22, 23 in the 12th and South Half of Lots 18, 19, 20, 21, 22, 23 in the 13th Concession.

INNISFIL TOWNSHIP

- 22-30 Polling Division No. 1.- Comprising Lots N¹/₂ 3, 4, 5, 6, 7, 8, 9, 10, inclusive, in Concession 2, Lots 1, 2, 3, 4, 5, 6, 7, 8, 9, 10 in Concessions 3 and 4; s¹/₂ Lots 1, 2, 3, 4, and all Lots 5, 6, 7, 8, 9, 10 in Concession 5; and S¹/₂ Lots 5, 6, 7, 8, 9, 10 in Concession 6.
- 23 Polling Division No. 2.- Comprising Lots 11, 12, 13, 14, 15, 16, 17, 18 in Concessions 1, 2, 3, 4, 5 and 6.
- 24 Polling Division No. 3.- Comprising Lots 19 and all Lots thence Eastward to Lake, of Concessions 1, 2, 3, 4, 5, and 6, and S_2^1 of said Lots in the 7th Concession.
- Polling Division No. 4.- Comprising Lots N¹/₂ 1, 2, 3, and 4 in the 5th Concession; 1, 2, 3, 4, N¹/₂5, 6, 7, 8, 9 and 10 in the 6th Concession; 1, 2, 3, 4, 5, 6, 7, 8, 9 and 10 in the 7th Concession; 1, 2, 3, 4, 5, 6, 7, 8, 9, and S¹/₂ 10 in the 8th Concession; 1, 2, 3, 4, 5, 6, 7. 8, and S¹/₂ 9 in the 9th Concession; S¹/₂ 1, 2, 3, 4, 5, 6, 7, 8, in the 10th Concession.
- Polling Division No. 5.- Comprising Lots 11, 12, 13, 14, 15, 16, 17 and
 So 18 in the 7th Concession; No 10 and all of lots 11, 12, 13, 14, 15, 16, 17 in the 8th Concession; No of Lot 9 and all of Lots 10, 11, 12, 13, 14, 15, 16, 17 in the 9th Concessions; Lots 9, 10, 11, 12, 13, 14, 15, 16, and 17 in the 10th Concession; So 10, 11, 12, 13, 14, 15, 16, 17 in the 11th Concession.

PROVINCE OF ONTARIO

(4)

99. DISTRICT OF DUFFERIN - SIMCOE

به	<u>x1</u>	ų	acration	
			Area	

- 27 Polling Division No. 6.- Comprising N2 of Lot 18 and thence Eastward to Lake in the 7th Concession; and all of the same Lots in Concessions 8, 9, 10 and South Half of 11th Concession.
- 28 Polling Division No. 7.- Includes the North Half of Lots 1 to 8, inclusive, in Concession 10, the south half of Lots 1 to 9, inclusive, in Concession 11; the North Half of Lots 1 to the Provincial Highway in Concession 11 and all lots in Concessions 12, 13, 14, inclusive, from Lot 1 to the Provincial Highway.
- 29 Polling Division No. 4.- Includes the North Half of all Lots in Concession 11 and all Lots in Concessions 12, 13 and 14 from the Provincial Highway East to the Lake.
- 30 Polling Division No. 9.- Comprising Lots 1, 2, \emptyset , 4, 5, 6, 7, 8, 9 and 10 in the 1st Concession; Lots 1, 2 and S_2 of 3, 4, 5, 6, 7, 8, 9 and 10 in the 2nd Concession.

EAST LUTHER TOWNSHIP

- 31 Polling Division No. 1.- Comprising Lots 19 to 32, inclusive, in the 1st 2nd and 3rd Concessions; and Lots 19 to 26, inclusive, in the 4th and 5th Concessions.
- 32 Polling Division No. 2.- Comprising Lots 27 to 32, inclusive, in the 4th and 5th Concessions, and Lots 19 to 32, inclusive, in the 6th, 7th, 8th and 9th Concessions. Polling Division No. 3.- Comprising Lots 19 to 32, inclusive, in the 10th, 11th, 12th, 13th and 14th Concessions.

MELANCTHON TOWNSHIP

- 33-38 Polling Division No. 1.- Comprising Lots 1 to 8, inclusive in the 1st Concession; East Halves of Lots 1 to 8, inclusive, in the 2nd Concession; West Halves of Lots 1 to 9, inclusive, in the 2nd Concession; East Halves of Lots 1 to 9, inclusive, in the 3rd Concession; East Halves of Lots 1 to 9, inclusive, in the 4th Concession; West Halves of Lots 1 to 7, inclusive, in the 4th Concession, Old Survey.
- 34 Polling Division No. 2.- Comprising Lots 9 to 20, inclusive, in the 1st Concession, O.S.; East Halves of Lots 9 to 20, inclusive, in the 2nd Concession; West Halves of Lots 10 to 20, inclusive, in the 2nd Concession; East Halves of Lots 10 to 20, inclusive in the 3rd Concession; West Halves of Lots 13 to 20, inclusive, in the 3rd Concession; East Halves of Lots 13 to 20, inclusive, in the 3rd Concession; East Halves of Lots 13 to 20, inclusive, in the 4th Concession; West Halves of Lots 16 to 20, inclusive, in the 4th Concession, Old Survey. Polling Division No. 3.-Comprising Lots 21 to 32, inclusive, in the 1st, 2nd, 3rd and 4th Concessions.

PROVINCE OF ONTARIO

99. DISTRICT OF DUFFERIN - SIMCOE

Enumeration

Area

- 35 Polling Division No. 4.- Comprising the West Halves of Lots 10 to 12, inclusive, in the 3rd Concession; also East Halves of Lots 10 to 12, inclusive, in the 4th Concession; and West Halves of Lots 8 to 15, inclusive, in the 4th Concession, 0.S.; all Lots South East of 270 Sideroad in the 1st, 2nd, 3rd, 4th and 5th Concessions, N. E., New Survey; all Lots South East of 270 Sideroad, S. W., in the 1st Concession; all Lots South East of 280 Sideroad in the 2nd, 3rd, 4th and 5th Concessions, S. W., New Survey.
- 36 Polling Division No. 5.- Comprising Lots 241 to 280, inclusive, in the 4th Concession, S. W.; Lots 12 to 30, inclusive, in the 5th Concession; Lots 4 to 26, inclusive, in the 6th Concession; Lots 5: to 25, inclusive, in the 7th Concession; also the 8th, 9th, 10th and 11th Concessions South West of the Toronto and Sydenham Road.
- 37 Polling Division No. 6.- Comprising all Lots between 240 Sideroad and 270 Sideroad in the 1st Concession, N.E., and all Lots between 250 and 270 Sideroads in the 2nd, 3rd, 4th and 5th Concessions, N.E., and Lots 13 to 18, inclusive, in the 6th and 7th Concessions, N.E., and all Lots between 240 and 270 Sideroads in the 1st Concession, S.W., and all Lots between 240 and 280 Sideroads in the 2nd and 3rd Concessions South West of the Toronto and Sydenham Road.
- 38 Polling Division No. 7.- Comprising all lots North West of the 240 Sideroad in the 1st Concession; all Lots North West of the 250 Sideroad in the 2nd, 3rd, 4th and 5th Concessions, and all Lots North West of 260 Sideroad in the 6th, 7th, 8th, 9th, 10th and 11th Concessions North East of the Toronto and Sydenham Road.

MONO TOWNSHIP

- 39-42 Polling Division No. 1.- Comprising the East Half of the 3rd Concession, E.H. St., and the 4th, 5th, 6th, 7th and 8th Concession, Lots from South Boundary to 9. Polling Division No. 2.- Comprising the East Half of the 3rd Concession, E.H. St., and the 4th, 5th, 6th, 7th and 8th Concessions, Lots 9 to 17.
- 40 Polling Division No. 3.- Comprising the East Half of the 3rd Concession, E.H. St., and the 4th, 5th, 6th, 7th and 8th Concessions, Lots 17 to 25.
 Polling Division No. 4.- Comprising the East Half of 3rd Concession, E. H. St., and the 4th, 5th, 6th, 7th and 8th Concessions, Lots from 25 to the North Boundary Line.
- 41 Polling Division No. 5.- Comprising the 1st, 2nd and the West Half of the 3rd concession, E.H. St., and the 1st, 2nd and 3rd Concessions, W.H. St., Lots from South Boundary to Lot 11. Polling Division No. 6.- Comprising the 1st, 2nd and the West Half of the 3rd Concession E.H. St., and the 1st, 2nd and 3rd Concessions. W.H. St., Lots from 10 to 23.

PROVINCE OF ONTARIO

(6)

99. DISTRICT OF DUFFERIN - SIMCOE

Enumeration

Area

42 Polling Division No. 7.- Comprising the 1st, 2nd and the West Half of the 3rd Concession, E.H. St., and the 1st, 2nd and 3rd Concessions, W.H. St., Lots from 22 to North Boundary.

MULMUR TOWNSHIP

- 43-44 Polling Division No. 1.- Comprising the East Halves of Lots 9, 10, 11, 12, 13, 14, 15 and 16 of Concession 3, E.H.S.; Lots 9, 10, 11, 12, 13, 14, 15 and 16 of Concessions 4 and 5; Lots 6, 7, 8, 9, 10, 11, 12, 13, 14, 15 and 16 of Concessions 6, 7, and 8. Polling Division No. 2.- Comprising the East Halves of Lots 1, 2, 3, 4, 5, 6, 7, and 8 in the 2nd Concession East, and Lots 1, 2, 3, 4, 5, 6, 7, and 8 in the 3rd Concession East, and Lots 1, 2, 3, 4, 5, 6, 7 and 8 in the 4th and 5th Concessions East; and Lots 1, 2, 3, 4, 5, in the 6th, 7th and 8th Concessions East.
- 44 Polling Division No. 3.- Comprising Lots 1 to 14, inclusive, in the 1st Concession, W.H.S.; Lots 1 to 14 inclusive, in the 2nd and 3rd Concessions, W.H.S. Lots 1 to 16, inclusive, in the 1st Concession, E.H.S.; the West Halves of Lots 1 to 8, inclusive, and Lots 9 to 16, inclusive, in the 2nd Concession, E.H.S.; the West Halves of Lots 9 to 16, inclusive, in the 3rd Concession, E.H.S.
- 45 Polling Division No. 4.- Comprising Lots 17 to 32, inclusive, in Concessions 5, 6, 7 and 8, E.H.S. Polling Division No. 5.- Comprising Lots 17 to 32, inclusive, in Concessions 1, 2 and 3, East of Hurontario St., and Lots 17 to 32, inclusive in the 4th Concessions, E.H.S.
- 46 Polling Division No. 6.- Comprising Lots 15 to 32, inclusive, in Concession 1, West of Hurontario Street; Lots 15 to 32, inclusive, in Concession 2 and 3, W.H.S.

TECUMSETH TOWNSHIP

- 47-52 Polling Division No. 1.- Comprising the 1st, 2nd, 3rd, 4th and the South Half of the 5th Concession from Lots Nos. 1 to 12, inclusive, except a part of North Half of 5 and 6, Concession 3, and South Half of Lots 5 and 6, Concession 4.
- 48 Polling Division No. 2.- Comprising the 1st, 2nd, 3rd, 4th and South Half of the 5th Concession from Lots 13 to 24, inclusive.
- 49 Polling Division No. 3.- Comprising the North Half of the 5th, the whole of the 6th, 7th, 8th and 9th and South Half of the 10th Concession from Lots 1 to 13, inclusive, less that portion detached for the purpose of forming the incorporated Village of Beeton.
- 50 Folling Division No. 4.- Comprising the North Half of the 5th, 6th, 7th, 8th, 9th and 10th Concessions from Lots Nos. 14 to 24, inclusive.

PROVINCE OF ONTARIO

(7)

99. DISTRICT OF DUFFERIN - SIMCOE

Enumeration

.....

- Area
 - 51 Polling Division No. 5.- Comprising the North Half of the 10th, 11th, 12th, 13th, 14th and 15th Concessions from Lots 1 to 12 inclusive, and Lot 13 on the North Half of the 10th, whole of the 11th and south Half of the 12th Concession.
 - 52 Polling Division No. 6.- Comprising the 11th, 12th, 13th, 14th and 15th Concessions from Lots 13 to 24, inclusive, except Lots 13 and 14 in the 11th and South Half of the 12th Concession.

TOSSORONTIO TOWNSHIP

- 53-55 Polling Division No. 1.-Includes Lots 9 to 17, inclusive, in Concessions 1, 2, 3, 4 and Lots 9 to 18, inclusive, in Concessions 5, 6 and 7.
- 54 Polling Division No. 2.- Includes Lots 18 to the North townline, inclusive, in Concessions 1, 2, 3, 4 and Lots 19 to the North townline in Concessions 5, 6, 7 inclusive.
- 55 Polling Division No. 3.- Includes Lots 1 to 8, inclusive, in Concessions 1, 2, 3, 4, 5, 6, 7.

ALLISTON TOWN

56-57 Polling Division No. 1.~ Comprising that portion of the Municipality of Alliston lying East of Lot 1, Concession 14, Tecumseth, and South of
47-52 Albert Street, and that portion lying North of Albert and East of Centre Street, the Northern Boundary of said Ward being the River Boyne and the Township of Essa.

- 57 Polling Division No. 2.- Comprising that portion of the Municipality of Alliston lying North of Albert Street, East of Paris Street, produced to River, and West of Centre Street, extending to the River Boyne on the North, together with all that portion of Alliston lying North of said River.
- 58 Polling Division No. 3.- Comprising that portion of the Municipality of Alliston lying West of Lot 2, 14th Concession of Tecumseth and South of Albert Street and that portion lying North of Albert Street and West of Paris Street, produced to the Boyne.

39-42

ORANGEVILLE TOWN

- 59-62 East Ward.
- 60 North Ward.
- 61 South Ward.
- 62 West Ward.

PROVINCE OF ONTARIO

(8)

99. DISTRICT OF DUFFERIN - SIMCOE

Enumeration

Area

BEETON VILLAGE

63 Polling Division No. 1.- Comprising the whole Village of Beeton. 47-52 BRADFORD VILLAGE

64 Polling Division No. 1 and 2.- Comprising all of the Village of Bradford

GRAND VALLEY VILLAGE

65 Polling Division No. 1.- Comprising the whole Village of Grand Valley. 31,32 SHELBURNE VILLAGE

66 North Ward - South Ward. 33-38

TOTTENHAM VILLAGE

67 Polling Division No. 1.- Comprising the whole Village of Tottenham. 47-52 CAMP BORDEN

68 Polling Division No. 1.- Comprising that portion of the Township of 8-14 Essa and that portion of the Township of Tossorontio lying within the boundaries of Camp Borden.

- 69 Cancelled
- 70 Cancelled

PROVINCE OF ONTARIO

100 DISTRICT OF DURHAM

Fnumerstion <u>Area</u>	CARTWRIGHT TOWNSHIP
3,	Polling Division No. 1 - Comprising that part of said Township west of the original allowance for road, between lots 12 and 13 in the lst. 2d, 3d and 4th Concessions; elso all of Concession 5 lying west of the allowance for rord between lots 16 and 17. Polling Division No. 2 - Comprising that part of said Township east of the original allowance for road between lots 12 and 13, in the lst, 2d, 3d and 4th Concessions.
2	Polling Division No. $3 - Comprising that part of the said Township, lying north of the 5th Concession and west of the original allow-ance for road, between lots 16 and 17. Polling Division No. 4 - Comprising that portion of said Township lying north of the 4th Concession and east of the original allowance for road between lots 16 and 17.$
3-6 +35	CAVAN TOWNSHIP Polling Division No. 1 - Comprising all of the 1st and 2nd Concessions, and lots 1 to 12, both inclusive, of the 3rd Conces- sion. Polling Division No. 2 - Comprising the 3d Concession from lot 13 to 23, both inclusive, and the 4th and 5th Conces- sions, outside the limits of the village of Millbrook.
ц	Polling Division No. $3 - Comprising all of the 6th, 7th and 8th Concessions.$
5	Polling Division No. $4 - Comprising all of the 9th, 10th and 11th Concessions.$
6	Polling Division No. 5 - Comprising all of the 12th, 13th and 14th Concessions.
7-10	CLARKE TOWNSHIP Polling Division No. 1 - Comprising lots 1 to 12 inclusive from front of Township to mear of 2d Concession includes the village of Newtonville. Polling Division No. 8 - Comprising lots 1 to 16 inclusive in the 3d, 4th and 5th Concessions.
8	Polling Division No. 2 - Comprising lots 13 to 26 inclusive from front of Township to rear of 2d Concession and also lots 17 to 26, inclusive in the south half of the 3rd Concession. Polling Division No. 3 - Comprising lots 27 to 35 inclusive from front of Township to the middle of the 3d Concession, also lots 17 to 35 inclusive in the north half of the 3d Concession, and the south half of the 4th Concession; excepting thereout the village

of Newcastle.



PROVINCE OF ONTARIO

100 DISTRICT OF DURHAM

Area	-
9	Polling Division No. 5 - Comprising Lots 17 to 30 inclusive in the north half of the 6th Concession and 17 to 35 in the south half of the 6th Concession and the north half of the 5th Concession; ; and the village of Orono, north
	of Centre Street. Polling Division No. 9 - Comprising Lets 17 to 35 inclusive in the north half of the 4th Concession and the south half of the 5th Concession and the village of Orone south of Centre Street.
10	Polling Division Wo. 4 - Comprising Lots 1 to 16 inclusive in the 6th Concession and 1 to 14 in the 7th and 8th Concessions, also lots 1 to 12 in the 9th and 10th Concessions. Polling Division No. 6 - Comprising Lots 31 to 35 inclusive in the north half of the 6th Concession; also Lots 25 to 35 inclusive in the 7th, 8th, 9th and 10th Concessions. Polling Division No. 7 - Comprising Lots 15 to 24 inclusive in the 7th and 8th Concessions, and from 13 to 24 inclusive in the 9th and 10th Concessions.
11-77	DARLINGTON TOWNSHIP Polling Division No. 1 - Comprising Lots 1 to 8 inclusive in the Broken Wront Concession; 1 to 7 inclusive in the 1st and 2d Concessions; and lots 1 to 12 inclusive in the 3d, 4th and 5th Concessions.
12	Polling Division No. 2 - Comprising Lots 1 to 12 inclusive is the 6th, 7th, 8th, 9th and 10th Concessions.
13	Polling Division No. 3 - Comprising Lots 9 to 24 inclusive in the Broken Front Concession; 8 to 24 in the 1st and 2d Concessions and 13 to 24 in the 3d Concessions, inclusive but exclusive of Bowmenville.
14	Polling Division Wo. 4 - Comprising Lots 13 to 24 inclusive in the 4th, 5th and 6th Concessions, including the village of Hampton.
15	Polling Division No. 5 - Comprising Lots 13 to 24 inclusive in the 7th, 8th, 9th and 10th Concessions including the villages of Enniskillen and Burkston.
16	Polling Division No. 6 - Comprising Lots 25 to 35 inclusive in the Broken Front, lst, 2d, 3d and 4th Concessions, including the village of Courtice.
17	Pebling Division No. 7 - Comprising Lots 25 to 35 inclusive in the 5th, 6th, 7th, 8th, 9th and 10th Concessions.

?

(2

PROVINCE OF ONTARIO

100 DISTRICT OF DURHAM

Enumeration

Area

HOPE TOWNSHIP

- 18-22 Polling Division No. 1 Comprising Lots 1 to 8 inclusive from the front of the Township to the rear of the 4th Concession, and Lots 1 to 11 inclusive in Concession 5, excepting thereout the Town of Port Hope.
- 19 Polling Division No. 2 Comprising Lots 9 to 22 inclusive from the front of the Township to the rear of the 4th Concession excepting thereout a portion of the Town of Port Hope, and including the villages of Welcome and Canton. Polling Division No. 3 comprising Lots 23 to the western boundary of the Township from the front of the Township to the rear of the 4th Concession.
- 20 Polling Division No. 4 Comprising Lots 1 to 11 inclusive in Concessions 6 to 10 inclusive of said Township including the villages of Campbellcroft and Bewdley.
- 21 Polling Division No. 5 Comprising lots 12 to 22 inclusive in Concessions 5 to 10 inclusive of said Township including the villages of Garden Hill and Perrytown.
- 22 Polling Division No. 6 Comprising Lots 23 to western limit of Township in Concessions 5 to 10 inclusive, including the villeges of Elizabethville and Osaco.

MANVERS TOWNSHIP

- 23-27 Polling Division No. 1 Comprising the north halves of Lots 1 to 5 inclusive in Concession 3, and the whole of Lots 1 to 6 inclusive in Concessions 4 to 9 inclusive. - Polling: Division No. 2 - Comprising shift filts: 7 to 15 inclusive in Concessions 5 to 9 inclusive.
- 24 Polling Division No. 3 Comprising the whole of Lots 1 to 15 inclusive in Concessions 1 end 2; the south helves of Lots 1 to 5 inclusive and the whole of lots 6 to 15 inclusive in Concession 3; elso lots 7 to 15 inclusive in Concession 4, including the villeges of Pontypool.
- 25 Polling Division No. 4 Comprising the whole of lots 16 to 25 inclusive in Concessions 1 to 4 inclusive, and the south halves of lots 16 to 25 inclusive in Concession 5.
- 26 Polling Division No. 5 Comprising the north halves of Lots 16 to 25 inclusive in Concession 5 and the whole of Lots 16 to 25 inclusive in Concessions 6 to 9 inclusive.
- Polling Division No. 6 Comprising Lots 13 to 25 inclusive in
 Concessions 10 to 1¹ inclusive. Pobling Division No. 7 Comprising
 Lots 1 to 12 inclusive in Concessions 10 to 1¹, inclusive.

PROVINCE OF ONTARIO

100 DISTRICT OF DURHAM

Enume	Te	t	i	on	L

Area

± 37 Polling Division 70 pert.

BOWMANVILLE TOWN

- 28-30 Polling Division No. 1 Includes all that part of said Town lying $\frac{1}{1} \frac{1}{7}$ south of the centre line of Concession Street, west of the centre
- 11-17 south of the centre line of Concession Street, west of the centre line of Beech Avenue, Lowe Street, and Temperance Street, extended in a southwesterly direction. Polling Division No. 2 - Includes all that part of said Town lying north of the centre line of Concession Street and west of the centre line of High Street.
- 29 Polling Division No. 3 Includes all that part of said Town lying east of the centre lines of High Street, Beach Avenue and Temperance Street, and north of the centre line of Wellington Street extended to the eastern boundary of the corporation, parallel to King Street. Polling Division No. 4 Includes all that part of said Town lying east of the centre line of Temperance Street, south of the centre line of Wellington Street, extended to the eastern boundary of the corporation in a line parallel to King Street, and north of said King Street.
- 30 Polling Division No. 5 Includes all that part of said Town, east of the centre line of Temperance Street, south of King Street, west of Liberty Street and north of Albert Street. Polling Dividion No. 6 - Includes all that part of said Town South of King Street, east of Liberty Street, and south of Albert Street.

PORT HOPE TOWN

31-34 Ward No. 1 North - Includes all that portion of said town lying

- 18-22 nowth of Ward street, and west of Mill Street, and east of the Generaska River.
- 32 Ward No. 1 South Includes all that portion of said town lying south of Ward Street, east of Nill Street and east of the Ganeraska River.
- 33 Ward No. 2 Mast Includes all that portion of said Town lying south of Walton Street, east of Pine Street, south of the Base Line of Town limits and west of the Ganeraska River. Ward 2 West -Includes all that portion of said Town lying south of Walton Street, and Ridout Street, west of Pine Street and north of the Base Line.





.

PROVINCE OF ONTARIO

100 DISTRICT OF DURHAM

Enumeration	
34	Ward No. 3 East - Includes all that portion of said Town lying east of Pine Street, north of Walton Street, and west of the Generaska River. Ward No. 3 West - Includes all that portion of said Town lying west of Pine Street, north of Walton Street and Ridout Street.
35, æ	MILLBROOK VILLAGE Polling Division No. 1 and 2 - Comprising all of the village of Millbrook.
36 7-10	NEWCASTLE VILLAGE Polling Division No. 1 and 2 - Comprising all of the Village of Newcastle.
# 37	See under Sub-district 27.

 $^{\circ}$



.



l

PROVINCE OF ONTARIO

101 DISTRICT OF ELGIN WEST

Exumeration Area

4

5

ANDBOROUGH TOWNSHIP

- 1.5 Polling Sub-Division No. 1A Part:-Comprising the Broken Front, the lst and 2nd Concessions; lots "A" and "B", 1,2,3,4,5,6, and 7 in the 3rd and 4th Concessions. Polling Sub-Division No. 1, B Part:-Comprising all the lots numbered 10, 11, 12, 13, 14, 15, 16 and 17 in the lst, 2nd and 3rd Concessions; 8, 9, 10, 11, 12, 13 and 14 in the 4th Concession.
- 2 Polling Sub-Division No. 2:-Comprising all the lots in the 5th, 6th, gore and 7th concession from West Town line to Kerr Road, excepting Rodney Village. Polling Sub-Division No. 3:-Comprising all the lots in the 8th, 9th and 10th concessions from the West Town line to the Kerr Road, excepting the portions of the said lots included in the village of Rodney.
- 5 Polling Sub-Division 4:-Comprising all the lots and parts of lots in the llth, 12th, 13th and 14th concessions from the West Town Line to the Kerr Road.
 - Polling Sub-Division No. 5:-Comprising all the lots and parts of lots in the llth, l2th, l3th and l4th Concessions, from the Kerr Road to the East Town Line. Polling Sub-Division No. 6:-Comprising all the lots and parts of lots in the 8th, 9th and 10th concessions from the Kerr Road to the East Town Line, excepting the portion of said lots included in the Village of West Lorne.
 - Polling Sub-Division No. 7:-Comprising all the lots and parts of lots in all the concessions north of the 5th concession Aldborough East; lots numbered 15 in the 5th and 6th, and 13 in the Gore Concessions; the south half of lots numbered 15 in the 4th concession, and all the lots and parts of lots in the 7th concession from the Kerr Road to East Town Line. Polling Sub-Division No. 8:-Comprising all the lots and parts of lots in concession 2, Aldborough East; lots numbered 15 in the 3rd concession; the north half of lot number 15 in the 4th concession adjoining the Kerr Road.

SOUTH DORCHESTER TOWNSHIP

6,7 Polling Sub-Division No. 1:-Polling Sub-Division No. 1:-Comprising lots A, B, 1, 2, 3, 4, 5, 6 in concessions 10 and 11 and 12. Polling Sub-Division No. 2:-Comprising S. $\frac{1}{2}$ lots 7, 8, 9, 10, 11, 12, 13, 14 and 16 in concession 9, and lots 7, 8, 9, 10, 11, 12, 13, 14, 15 and 16 in concessions 10, 11 and 12. Polling Sub-Division No. 3:-Comprising lots 17, 18, 19 in concession 8; lots 17, 18, 19 and $S\frac{1}{2}$ lots 20, 21, 22, 23, and 24 in concession 9; lots 17, 18, 19, 20, 21, 22, 23 and 24 in concession 10, 11 and 12.

PROVINCE OF ONTARIO

101 DISTRICT OF ELGIN WEST

Enumeration

Area

SOUTH DORCHESTER TOWNSHIP (Con.)

7 Polling Sub-Division No. 4:-Comprising lots 19, 20, 21, 22, 23 and 24 in concession 7; lots 20, 21, 22, 23 and 24 in concession 8; N_{2}^{1} lots 20, 21, 22, 23 and 24 in concession 9. Polling Sub-Division No. 5:-Comprising lots 7, 8, 9, 10, 11, 12, 13, 14, 15, 16, 17 and 18 in concession 7; lots 7, 8, 9, 10, 11, 12, 13, 14, 15 and 16 in concession 8; N_{2}^{1} lots 7, 8, 9, 10, 11, 12, 13, 14, 15 and 16 in concession 9. Polling Sub-Division No. 6:-Comprising lots A. B. 1, 2, 3, 4, 5, 6 in concessions 7, 8 and 9.

DUNWICE TOWNSHIP

- 8-// Polling Sub-Division No. 1:-Comprising all the lots and parts of lots in the following territory: Bounded on the south by Lake Erie; on the west by lot No. 9; on the north by concession A; on the east by lot 16. Polling Sub-Division No. 2:-Comprising all the lots and parts of lots in the following territory; bounded on the south by Lake Erie; on the west by the Town line; on the north by Concession A; on the east by lot No. 10.
- 9 Folling Sub-Division No. 3:-Comprising all the lots and parts of lots in the following territory; bounded on the south by 55. of a Concession; on the west by the Town Line; on the north by concession 3; and on the east by lot No. 13. Polling Sub-Division No. 4:-Comprising all the lots and parts of lots in the following territory; bounded on the south by the fourth Concession; on the west by the Town-Line; on the north by River Thames; on the east by Lot No. 13.
- 10 Polling Sub-Division No. 5:-Comprising all the lots and parts of lots in the following territory; bounded on the south by 5S. of a Concession; on the west by lot No. 12; on the north by River Thames; on the east by lot No. 21. Polling Sub-Division No. 6:-Comprising all the lots and parts of lots in the following territory; bounded on the south by 5S of a concession; on the west by Lot No. 20; on the north by River Thames; on the east by Town Line.
- 11 Polling Sub-Division No. 7:-Comprising all the lots and parts of lots in the following territory; bounded on the south by Lake Erie; on the west by lot No. 21, on the north by concession A; on the east by Town Line. Polling Sub-Division No. 8:-Comprising all the lots and parts of lots in the following territory; Bounded on the south by Lake Erie; on the west by Lot No. 15; on the north by concession A; on the east by lot No. 22.



PROVINCE OF ONTARIO

101 DISTRICT OF ELGIN WEST

Enumeration Area

SOUTHWOLD TOWNSHIP

- 12-18 Polling Sub-Division No. 1:-Comprising the lots and parts of lots from lot No. 6 (excepting the north-westquarters of lots 6 and 7) inclusive. to lot No. 26, inclusive, and the southeast 69 acres of lot No. 10, south of the north branch of the Talbot Road, and Gore lot No. 6, First Range, N. Union Road, and Lots 7 and 8, Second Range North-Union Road.
- 13 Polling Sub-Division No. 2:-Comprising the lots and parts of Lots north and south on the Talbot Road east from Lot No. 4, on the Town Line, west to Lot No. 5 inclusive, and the N.W. quarter of Lots 6 and 7, N. T. R. E. and lots and parts of lots north and south on the north branch of the Talbot Road, from Lot No. 1 on the Town Line, west to Lot No. 10, inclusive, and the Lots and Parts of Lots, 1, 2, 3, and 4 on the Town Line, west, in the 5th Concession, and the lots and parts of lots and Lot No. 15 to Lot No. 13 in the 5th concession, inclusive and the lots and parts of Lots from Lot No. 17 to lot No. 14, inclusive, in the 4th concession, less the southeast 69 acres of Lot No. 10, south of the north branch of the Talbot Road.
 - Polling Sub-Division No. 3:-Comprising all the lots and Parts of Lots east and west on the Routh Road and all the Lots in the 1st Concession from Lot No. 8, inclusive, to Lot No. 17 inclusive, and the east 50 acres of Lot No. 5 in the 1st concession, and all the Lots and Parts of Lots in the 2nd and 3rd Concessions from Lot No. 5 to Lot No. 17, inclusive and all the lots and parts of lots in the 4th Concession. from Lot No. 9, inclusive to lot No. 13, inclusive, and lots and parts of lots in the 5th concession from Lot 9 to 12, inclusive. Polling Sub-Division No. 4:-Comprising the lots and parts of lots north and south, on the north branch of Talbot Road, from lot No. 11 to lot No. 23, inclusive, and the lots and parts of lots, 5, 6, 7 and 8 in the 5th concession, and lots and parts of lots Nos. 2, 3, 4, 5, 6. 7 and 8 in the 4th concession.
- Polling Sub-Division No. 5:-Comprising all the lots and parts of lots 15 8, 9 and 19 in the Broken Front Concessions, and the lots and parts of lots in the 1st concession from lot No. 1, inclusive, to lot No. 8, inclusive and the Lots and parts of lots from No. 1 in the 2nd, 3rd and 4th concessions, to lot No. 4, inclusive, and the lots and parts of lots 18, 19, 20, 21, 22 and 23, east of Base Line in the 2nd, 3rd and 4th concessions.
- 16 Polling Sub-Division No. 6:-Comprising all the lots north and south, east and west, on the north branch of the Talbot Road, from lot No. 31 to lot No. 49, inclusive, and the lots and parts of lots from lot No. 24, inclusive, to lot No. 27 inclusive, in the 3rd and 4th concessions, and all the lots and parts of lots in concessions A, B, C and D, and all the lots and parts of lots 44, 45, 46, 47, 48 and 49, northeast of the London & Port Stanley Road, to the corporation of St. Thomas.

14

(3)

CEMSUS 1951

PROVINCE OF ONTARIO

101 DISTRICT OF BLGIN WEST

Enumeration

Area

5

SOUTHWOLD TOWNSHIP (con.)

- 17 Polling Sub-Division No. 7:-Comprising the lots and parts of lots No. 27, of lot No. 45 that is west of the London & Port Stanley Gravel Road inclusive, north and south, on Talbot Road, east, and the lots and parts of lots from No. 24 to lot No. 30, inclusive, north and south on the north branch of Talbot Road, and lots and parts of lots east and west on the River Road, except No. 1 in the lst range and lot No. 1 in the 2nd range, and the lots east on the Mill Road except lot No. 6 in the lst range.
- 18 Polling Sub-Division No. 8:-Comprising Lots and Parts of Lots west on the Mill Road, and the Lots and Parts of Lots north and south on the Union Road (except Gore Lot 6, First Range N. Union Road), and Lots 7 and 8, Second Range N. Union Road and Lots and parts of Lots north and south on the Lake Road to the Corporation of Port Stanley, and the Town Line of Yarmouth, and Lots No. 1 and No. 1 in the First and Second Range east of the River Road, and Lot No. 6 east of Mill Road in the First Range.

YARMOUTH TOWNSHIP

- 19-28 Polling Sub-Division No. 1:-Comprising Lots Nos. 1 to 6 inclusive, in the lat Con. excepting Port Stanley, lots 1 to 6 and the North half lots 7 to 9 inclusive in the 2nd Concession and lots 1 to 6 and the north half lots 7 to 9 inclusive in the 2nd Concession and lots 1 to 14 inclusive in the 3rd and 4th Concessions.
- 20 Polling Sub-Division No. 2:-Comprising Lots Nos. 7 to 21 inclusive, in the 1st Concession the south half lots 7 to 9 inclusive, all lots 10 to 19 inclusive, and the south half lots 20 in the 2nd Concession.
- 21 Polling Sub-Division No. 3:-Comprising Lots Nos. 22 to 28 inclusive, in the 1st Concession, the north half to lot 20, and all of lots 21 to 28 inclusive, in the 2nd Concession, and Lots 15 to 28 inclusive, in the 3rd and 4th Concessions.
- 22 Polling Sub-Division No. 41-Comprising lots 1 to 14 inclusive, in the 5th, 6th, and 7th Concessions.
- 25 Folling Sub-Division No. 5:-Comprising lots Nos. 15 to 28, inclusive, in the 5th, 6th and 7th Concessions.
- 24 Polling Sub-Division No. 6:-Comprising lots Nos. 1 to 8 inclusive, in the 8th concession, outside of St.-Thomas City and the parts of lots 6 to 8 inclusive, south of the Grand Trunk Bailway tracks in the 9th concession.

- -





PROVINCE OF ONTARIO

101 DISTRICT OF BLGIN WEST

Enumeration Area

YARMOUTH TOWNSHIP (con.)

- 25 Polling Sub-Division No. 7:-Comprising lots 9 to 15 inclusive, in the 8th and 9th concessions and lots 9 to 13 inclusive, in the 1st and 2nd Ranges north and south of the Edgeward Road.
- 26 Polling Sub-Division No. 8:-Comprising Lots Nos. 16 to 28 inclusive, in the 8th and 9th concessions, and lots 14 to 24 inclusive, in the lat and 2nd Ranges North and Range South of the Edgeward Road, and Lots 13 to 24 inclusive in the 10th concession.
- 27 Polling Sub-Division No. 9:-Comprising lots Nos. 4 to 9 inclusive, in the 9th concession north of the City of St. Thomas and Grand Trunk Railway track and lots 4 to 8 inclusive, in the 1st and 2nd Ranges, north, south of the Edgeward Road. Polling Sub-Division No. 12:-Comprising lots Nos. 1 to 3 inclusive, in the 9th concession north of the City of St. Thomas, and lots 1 to 3 inclusive, in the 1st and 2nd Ranges North and Range South of the Edgeward Road.
- 28 Polling Sub-Division No. 10:-Comprising lots Nos. 1 to 8 inclusive, in the 10th, 11th, 12th, 18th and 14th concessions. Polling Sub-Division No. 11:-Comprising lots Nos. 9 to 19 inclusive, in the 11th, 12th, 13th, 14th and 15th, concessions and lots Nos. 9 to 12 inclusive, in the 10th concession.

ST. THOMAS CITY.

29-41 Polling Sub-Division No. 1:-Comprising all that part of the 1st Ward which lies north of the centre line of Talbot Street from the centre 19-28 line of Pearl Street West to Lynhurst Road, thence down the Lynhurst Road to the Bridge, following the boundary of the city along Kettle Creek to the line direct north of West Pearl Street south along the contro line of West Pearl Street to Elysian Street, thence east along the centre line of Elysian Street to Pearl Street, thence south along the centre line of Pearl Street to the point of commencement on Talbot Street. Polling Sub-Division No. 2:-Comprising all that part of the First Ward which lies north of the centre line of Scott Street from centre line of Pearl Street and West Pearl Street, and on east by centre line of Hiswatha Street to Ravine. Polling Sub-Division No. 3:-Comprising all that part of the First Ward which lies north of the centre line of Talbot Street to centre line of Scott Street, from centre line of Pearl Street to centre line of Mary Street.



•.	
•	
- .	
Easter e	
- C.	
Sec. A.C.	5 R
See me	÷
11.300	
	-
	<
-	r.,

(5)

PROVINCE OF ONTARIO

101 DISTRICT OF ELGIN WEST

Enumeration Area

ST. THOMAS CITY (Con.)

30

Polling Sub-Division No. 4 - Comprising all that part of the First Ward which lies north of the centre line of Scott St., from Hiawatha St., to Mondamin St., northerly on Mondamin St. to the centre line of Antrim St. and easterly on Antrim St. from Mondamin St. to St. Catherine St., thence northerly to Canadian ¹⁰ ational Railway Tracks; and all that portion west of Hiawatha St. and north of Ravine to railway tracks. Polling Suh-Division No. 5 - Comprising all that part of the First Ward which lies north of Talbot St. from centre line of Mary St. to centre line of Mondamin St. to Antrim St., then St. Catherine St. to C.N.R. tracks; south of C.N.R. Aracks; west of L. & P. S. tracks; and north of centre line of Talbot St.

- 31 Polling Sub-Division No. 7 Comprising all that part of the First Ward which lies north of the Michigan Centrel Reilway tracks from London & Fort Stanley Reilway tracks to centre lines of Rose and Flore Sts., northerly to Canadian National Reilway tracks. Polling Sub-Division No. 3 - Comprising all that part of the Second Ward lying north of the Canadian National Reilway tracks from the west city limits to the centre line of Alma St., northerly to the city limits. Polling Sub-Division No. 9 - Comprising all that part of the Second Ward lying north of centre line of Kains St. from centre line of Flora St. to centre line of Manitoba St., northerly to Canadian National Reilway tracks.
- 32 Polling Sub-Division No. 10 Comprising all that part of the Second Ward lying east of centre line of Ross and Flore Sts.; south of centre line of Kains St. from Flore to Alma; west of centre line of Alma St. from Kains to Talbot St., and west of Balaclave St.from Talbot to M. C. R. tracks, and north of M. C. R. tracks from Balaclava to Ross St. Polling Sub-Division No. 11 - Comprising all that part of the Second Ward lying north of Kains St. from Manitoba St. to Alma St., northerly to Canadian Netional Railway tracks, and north of Talbot St. from Alma St. to centre line of Balaclava St. northerly to Canadian National Railway tracks. Polling Sub-Division No. 12 - Comprising all that part of the Second Ward lying north of the Canadian National Railway tracks from Alma St. to city limits, northerly and easterly to city limits.



(6)

PROVINCE OF ONTARIO

101 DISTRICT OF ELGIN WEST

Enumeration Area

ST. THOMAS CITY (Con.)

33

Polling Sub-Division No. 13:-Comprising all that part of the second Ward lying north of Malakoff Street from Balaclava Street to Woodworth Avenue, northerly to Canadian National Beilway tracks. Polling Sub-Division No. 14:-Comprising all that part of the Second Ward lying north of the Michigan Central Railway tracks to centre line of Malakoff Street, east of centre line of Balaclava Street and west of centre line of Arthur Avenue, and First Avenue. Polling Sub-Division No. 15:-Comprising all that part of the Second Ward lying north of Talbot Street, and east of centre line of Arthur Avenue to Malakoff Street and Woodworth Avenue, to Canadian National Railway.

34

35

Polling Sub-Division No. 16:- Comprising all that part of the Third Ward which lies west of the centre line of William Street, and north of centre line of Gladstone Avenue and south of the centre line of Talbot Street and Lyndhurst Road, to Kettle Creek, to the limits of the City. Polling Sub-Division No. 17:-Comprising all that part of the Third Ward which lies south of centre line of Talbot Street to centre line of Gladstone Avenue, and east of centre line of William Street, and west of centre line of Metcalfe Street.

Polling Sub-Division No. 18:-Comprising all that part of the Third Ward which lies south of centre line of Talbot Street to centre line of Gladstone Avenue, east of centre line of Metcalfe Street and west of centre line of Elgin Street. Polling Sub-Division No. 19:-Comprising all that part of the Third Ward which lies south of centre line of Talbot Street to centre line of Wellington Street, and east of centre line of Elgin Street and west of centre line of Southwick Street. Polling Sub-Division No. 20:-Comprising all that part of the Third Ward which lies south of the centre line of Talbot Street to centre line of Wellington Street and east of centre line of Southwick Street to centre line of No. 20:-Comprising all that part of the Third Ward which lies south of the centre line of Talbot Street to centre line of Wellington Street and east of centre line of Southwick Street to London and Port Stanley Railway Tracks.

36 Polling Sub-Division No. 21:-Comprising all that part of the Third Ward which lies south of the centre line of Gladstone Avenue west of Elgin Street, thence southerly and westerly to the eity limits. Polling Sub-Division No. 22:-Comprising all that part of the Third Ward which lies south of centre line of Wellington Street from centre line of Elgin Street, southerly to the Ravine, and easterly to the London and Port Stanley Railway Tracks.

PROVINCE OF ONTARIO

101 DISTRICT OF ELGIN WEST

Enumeration Area ST. THOMAS CITY (Con.) 37 Polling Sub-Division No. 23:-Comprising all that part of the Third Ward which lies north of the centre line of Chester Street and centre of Devenshire Place, northerly to the Ravine. Thence easterly to the London & Port Stanley Railway tracks. Polling Sub-Division No. 24:-Comprising all that part of the Fourth Ward which lies south of Chester Street to the south boundary line of the city, and easterly to the London & Port Stanley Bailway tracks, and west of centre line of Devenshire Place to the Ravine. 38 Polling Sub-Division No. 25:-Comprising all that part of the

- Fourth Ward which lies south of the Michigan Central Railway tracks to Wellington Street, east of the London & Port Stanley Railway tracks, and west of the Michigan Central lands. Polling Sub-Division: No. 26:-Comprising all that part of the Fourth Ward which lies south of Wellington Street east of L. & P. S. tracks to centre line of Mabel Street, easterly to centre line of Ross Street.
- 39 Polling Sub-Division No. 27:-Comprising all that part of the Fourth ward which lies south of the centre line of Wellington Street to centre line of Myrtle Street, east of Ross Street to centre line of Smith Avenue. Polling Sub-Division No. 28:-Comprising all that part of the Fourth Ward which lies south of Wellington Street to centre line of Myrtle Street, easterly from centre line of Smith Avenue to centre line.
- Polling Sub-Division No. 29:-Comprising all that part of the 40 Fourth Ward which lies south of centre line of Myrtle Street to centre line of Chestnut Street, easterly from centre line of Ross Street to centre line of Fourth Avenue. Polling Sub-Division No. 301-Comprising all that part of the Fourth Ward which lies south of centre line of Chestnut Street to centre line of Hamlook Street, easterly from centre line of Ross Street to centre line of Fourth Avenue.
- 41 Polling Sub-Division No. 31:-Comprising all that part of Fourth Ward which lies south of the Michigan Central Railway tracks to Hamlock Street, and east of Fourth Avenue to city limits. Polling Sub-Division No. 32:-Comprising all that part of the fourth Ward which lies south of Mabel Street and Hamlock Street, and east of the London & Port Stanley Railway to city limits on east and south.

(1)

``

١,

į

PROVINCE OF ONTARIO

101 DISTRICT OF ELGIN WEST

Enumeration Area	
42 ,8-11	DUTTON VILLAGE Polling Sub-Division No. 1 and 2:-Comprising all of the Village of Dutton.
43 , /-5	RODNEY VILLAGE Polling Sub-Division No. 1 and 2:-Comprising all of the Village of Rodney.
44 , 19-28	FORT STANLEY VILLAGE Polling Sub-Division Nos. 1 and 2:-Comprising all of the Village of Port Stanley.
45 132/20-25	SPRINGFIELD VILLAGE Polling Sub-Division No. 1:-Portion of the Municipality of Springfield north of Main Street.
	WEST LORNE VILLAGE Polling Sub-Division Nos. 1 and 2:-Comprising all of the Village of West Lorne.
	ELGIN EAST DISTRICT 132

(9)

PROVINCE OF ONTARIO

102 DISTRICT OF ESSEX EAST

Enumeration Area

MAIDSTONE TOWNSHIP

1-6

2

· 3

4

Polling Division No. 1:-Comprising that portion of the Township of Maidstone bounded as follows:-Commencing on the shore of Lake St. Clair at the boundary between the village of St. Clair Beach and the Township of Maidstone; thence south along the said boundary line to the Tecumseh Road; thence west along said Tecumseh Road to the Townline between Sandwich East and Maidstone; thence south along the said Townline to the line between lots 12 and 13; thence east along the line between lots 12 and 13 to the 6th concession center line; thence north along the line in the center of the 6th concession to the Base Line; thence west along the west side of the River Aux Puce; thence northerly along the west side of the River Aux Puce to Lake St. Clair; thence westerly along the shore of Lake St. Clair to the place of beginning.

Polling Division No. 2:-Comprising that portion of the Township bounded as follows:-Commencing on the shore of Lake St. Clair, at the mouth of Belle River, thence westerly along the shore of Lake St. Clair to the River Aux Puce, thence southerly along the River Aux Puce to the Base Line, thence east along the Base Line to the road between the 3rd and 4th concessions; thence south along the side road to the line between lots 17 and 18, thence east along said line to the line between lots 16 and 17, French Survey; thence east further along said line to the Belle River, thence northerly along Belle River to the place of beginning.

Polling Division No. 3:-Comprising that portion of the Township bounded as follows:-Commencing on the line between the Townships of Maidstone and Sandwich East at the line between lots Nos. 12 and 13, thence south along the said townline to the Middle Road, thence east along the Middle Road to the line between lots Nos. 8 and 9, thence north along the line between lots Nos. 8 and 9 to the road north of the Middle Road range of Lots, thence west along the said road to the line in the center of the 6th Concession; thence north along the said center line to the line between lots 12 and 13; thence west along the said line to the place of beginning.

Polling Division No. 4:-Comprising that portion of the Township bounded as follows:-Commencing on the road between the 3rd and 4th concessions at the line between lots 17 and 18; thence south along the said road to the road in the rear of the Middle Road Range of lots north, thence west along said road to the road between lots 12 and 13, Middle Road Range, thence south along said road to the Maldon Road; thence east along the Maldon Road to the road between the 4th and 5th concessions, thence south along the said road to the Townline between the Township of Maidstone and Gos@field; thence east along said Townline to the Townline between the Townships of Maidstone and Rochester; thence

PROVINCE OF ONTARIO

102 DISTRICT OF ESSEX EAST

Enumeration Area

4

MAIDSTONE TOWNSHIP (con.)

(con.) north along said Townline to the Middle Road; thence further north, along the west side of Belle River to the line between lots 16 and 17, French Survey, thence west along said line to the road between the 1st and 2nd concession; thence morth along said road to the line between lots Nos. 17 and 18 in the 2nd concession; thence west along the said line to the place of beginning.

- 5 Polling Division No. 5:-Comprising that portion of the Township bounded as follows:-Commencing on the Middle Road on the Townline between the Townships of Maidstone and Sandwich South; thence south along said Townline to the Townline between the Townships of Maidstone Colchester North; thence east a long said Townline to the Town of Essex; thence further east along the Townline between the Townships of Maidstone and Gosfield to the road between the 4th and 5th concessions; thence north along said road to the Maldon Road; thence west along the Maldon Road to the road between lots 12 and 13; thence north along said road to the Middle Road; thence west along the Middle Road to the place of beginning.
- 6 Polling Division No. 6:-Comprising that portion of the Township of Maidstone bounded as follows:-Commencing on the Base Line at the 6th Concession line center; thence south along the said 6th Concession center line to the road in the rear of the Middle Road range of lots; thence west along the said road to the line between lots 8 and 9; thence south along the said line to the Middle Road; thence east along said Middle Road to the road between lots 12 and 13; thence north to the road in the rear of the Middle Road Range of lots; thence east along the said road to the road between the 3rd and 4th Concession; thence north to the Base line; thence west along the said Base Line to the place of beginning.

ROCHESTER TOWNSHIP

7-70 Polling Division No. 1:-Comprising Lots A to 11, inclusive and west half of Lot 12, Concession 1; Lots 11 to 13, inclusive, and west half of Lot 14, Concession 2; west part Lot 11, and west halves Lots 12 and 13 Concession 3 and Lots 4 to 8 inclusive in Lake Shore Range:-Polling Division No. 2:-Comprising east parts lot 12, lots 13 to 15 inclusive, and the east parts of lots 16 to 19, inclusive in Concession 1; the east half of lot 14 and lots 15 to 20, inclusive, Generation 2; west half ist 14 and lots 15 to 20, inclusive, Generation 2; west half ist 14 and lots 15 to 20, inclusive, Memorial P; west half ist 14 and lots 15 to 20, inclusive, Memorial halves lots 4 and 5 in the range of lots north of the Middle Road.

· (2)

PROVINCE OF ONTARIO

102 DISTRICT OF ESSEX EAST

Enumeration	
Area	

ROCHESTER TOWNSHIP (con.)

- 8 Polling Division No. 3:-Comprising the west halves of lots 16 to 19; both inclusive, and lot 20, Concession 1; lots 1 to 4 MRN and MRS; and the south halves lots 5 to 6 MRN and lots 25 to 30, inclusive, in the 1st, 2nd and 3rd Concession.
- 9 Polling Division No. 4:-Comprising lots 17 to 30, inclusive, in the 4th, 5th, 6th, and 7th and 8th Concessions; the north halves of lots 5 to 6 MRS; the south halves of Lots 5 and 6 MRN; and lots 7 to 17, inclusive MRN and MRS.
- 10 Polling Division No. 5:-Comprising lots A to 8, inclusive, in east and west River Ruscomb ranges, east parts lots 11 to 14, 3rd Concession and lots 12 to 16 inclusive in the 4th, 5th, 6th, and 7th Concessions.

TILBURY NORTH TOWNSHIP

- 11-/3 Polling Division No. 1:-Comprising lots 1 to 10, both inclusive, in the Broken Front, First and the north half of the Second Concessions. Polling Division No. 2:-Comprising lots 1 to 10, inclusive, in the south half of the Second Concession and the Third and Fourth Concessions.
- 12 Polling Division No. 3:-Comprising lots 11 to 16, both inclusive, in the Broken Front, First, Second, Third and Fourth Concessions. Polling Division No. 6:-Comprising lots 17 to 22, both inclusive, in the Broken Front 1st, 2nd and 3rd Concessions and the north half of the 4th Concession.
- 13 Polling Division No. 4:-Comprising lots 17 to 22, both inclusive, in the south half of the 4th Concession and lots 16 to 22, both inclusive, in the 5th and 6th Concessions Middle Road north and south and the north half of the 7th Concession. Polling Division No. 5:-Comprising lots 16 to 22, both inclusive, in the south half of the 7th Concession, and the 8th and 9th Concessions.

TILBURY WEST TOWNSHIP

14-16 Polling Division No. 1:-Comprising lots 1 to 9, both inclusive, in the 5th, 6th, 7th, 8th Concessions and the north and south ranges of the Middle Road.

PROVINCE OF ONTARIO

102 DISTRICT OF ESSEX BAST

Enumeration Area

TILBURY WEST TOWNSHIP (con.)

- 15 Polling Division No. 2:-Comprising lots 1 to 9, inclusive, in the 9th Concession; lots 4 to 9, both inclusive, in the 10th Concession; lots 6 to 9, both inclusive, in the 11th Concession. Polling Division No. 5:-Comprising lots 1 to 5, both inclusive, in the 11th Concession; lots 1 to 3, both inclusive, in the 10th Concession. Polling Division No. 5:-Comprising lots 10 to 15, both inclusive, in the 5th, 6th and 7th Concessions and the north and south ranges of the Middle Road.
- 16 Polling Division No. 4:-Comprising lots 10 to 15, both inclusive, in the 8th and 9th Concessions and lots 10 to 20, both inclusive, in the 10th and 11th Concessions.

EAST WINDSOR CITY (Ward One)

- 17-35 Polling Division No. 1:-Comprising all that territory bounded on west by the West limits of the Corporation, on the north by the North limits of the Corporation, on the east by the centre of the first alley east of Cadillac Street and its production thereof northerly to the north limits of the Corporation, on the south by the Canadian National Railway. Polling Division No. 2:-Comprising all that territory bounded on the west by the west limits of the Corporation, on the south by the centre of Edna Street and the centre of Francis Street, on the north by the Canadian National Railway, on the east by the alley east of Cadillac Street.
- 18 Polling Division No. 3:-Comprising all that territory bounded on the north by the centre of Edna Street, on the west by the west limits of the Corporation, on the south by the centre of Huron Street, on the east by the Alley between Hickory Road and Albert and the centre of Maisonville Roader Polling Division No. 3: Comprising all that territory bounded on the north by the centre of Edna Street, on the west by the Alley between Hickory and Albert and the centre of Maisonville Road, on the south by the centre of Huron Road, on the east by the centre of Drouillard Road.

(4)

٠.

PROVINCE OF ONTARIO

102 DISTRICT OF ESSEX EAST

	Enumeration
Area	Area

EAST WINDSOR CITY (Ward One) (con.)

19

Polling Division No. 5:-Comprising all that territory bounded on the north by the centre of Francis Street, on the west by the centre of Drouillard Road, on the south by the centre of Huron Street, on the east by the alley east of Cadillac Street. Polling Division No. 7:-Comprising all that territory bounded on the north by the centre of Huron Street, on the west by the alley between Hickory and Albert Roads, on'the south by the Essex Terminal Railway, on the east by the alley east of Cadillac Street.

- 20 Polling Division No. 6:-Comprising all that territory bounded on the north by the centre of Huron Street, on the west by the west limits of the Corporation, on the south by the Essex Terminal Railway, on the east by the alley between Hickory and Albert Roads. Polling Division No. 8:-Comprising all that territory bounded on the west by the west limit of the Corporation, on the north by the Essex Terminal Railway on the east by the alley east of Cadillac Street, on the south by the centre of Seminole Road.
- 21 Polling Division No. 9:-Comprising all that territory bounded on the north by the centre of Seminole Street, on the west by the west limits of the Corporation, on the south by the centre of Reginald Street, on the east by the alley between Cadillac Street and Alexis Road. Polling Division No. 10:-Comprising all that territory bounded on the north by the centre of Reginald Street, on the west by the west limits of the Corporation, on the south by the centre of Alice Street and the production thereof westerly, on the east by the alley between Cadillac Street and Alexis Street.
- 22 Polling Division No. 11:-Comprising all that territory bounded on the north by the centre of Alice Street and the production thereof westerly, on the west by the westerly limits of the Corporation, on the south by the centre of Milloy Street, on the east by the alley between Cadillac and Alexis Streets. Polling Division No. 12:-Comprising all that territory bounded on the north by the centre of Milloy Street, on the west by the westerly limits of the Corporation, on the south by the centre of Tecumseh Road, on the east by the alley between Cadillac Street and Alexis Road.

(5)

PROVINCE OF ONTARIO

102 DISTRICT OF ESSEX EAST

Enumeration Area

EAST WINDSOR CITY (Ward Two) (Con.)

- 23 Polling Division No. 13:-Comprising all that territory bounded on the west by the alley east of Cadillac Street and its production thereof northerly to the north limits of the Corporation, on the north by the north limits of the Corporation, on the east by the alley east of Strabane Avenue and its production thereof northerly to the north limits of the Corporation, on the south by the Canadian National Railways- Polling Division No. 14:-Comprising all that territory bounded on the west by the alley east of Strabane Avenue, on the north by the north limits of the Corporation, on the east by the alley east of Jos. Janisse Avenue, on the south by the Canadian National Railway.
- 24 Polling Division No. 15:-Comprising all that territory bounded on the west by the alley east of Cadillas, on the north by the Canadian National Railway, on the east by the alley between Park Street and Central Avenue, and its production thereof northerly to the Canadian National Railway, on the southby the centre of Seminole Street.
- 25 Polling Division No. 16:-Comprising all that territory bounded on the negth by the Canadian National Railway and the Essex Terminal Railway, on the west by the alley west of Central Avenue, on the southby the center of Seminole Street, on the east by the center of George Avenue.
- 26 Polling Division No. 17:-Comprising all that territory bounded on the north by the center of Seminole Street, on the west by the alley between Cadillac Street and Alexis Street, on the south by the center of Tecumseh Road, on the east by the center of George Avenue.
- 27 Polling Division No. 18:-Comprising all that territory bounded on the north by the Canadian National Railway, on the west by the center of George Avenue, on the south by the center of Reginald Street, on the east by the alley between Bernard Road and Francois Road.
- 28 Polling Division No. 19: Comprising all that territory bounded on the west by the center of George Avenue, on the north by the center of Reginald Street, on the south by the center of Tecumseh Road, on the east by the alley between Bernard Road and Francois Road.

PROVINCE OF ONTARIO

102 DISTRICT OF ESSEX EAST

Enumeration
Area

EAST WINDSOR CITY (Ward Three) (con.)

- 29 Polling Division No. 20:-Comprising all that territory bounded on the west by the alley west of Jos. Janisse Avenue and the production thereof northerly, on the south by the center of Ontario Street and the production thereof westerly to the alley east of Jos. Janisse Avenue, on the east by the center of Pillette Road, on the north by the north limits of the Corporation.
- 30 Polling Division No. 21:-Comprising all that territory bounded on the north by the center of Ontario Street, and the production thereof westerly to the alley east of Jos. Janisse Avenue, on the west by the alley east of Jos. Janisse Avenue, on the east by the centre of Lawrence Road, on the south by the Canadian National Railway.
- 31 Polling Division No. 22:-Comprising all that territory bounded on the north by the center of Ontario Street and the production thereof easterly to the east limits of the Corporation, on the south by the Canadian National Railway, on the west by the center of Lawrence Road, on the east by the easterly limits of the Corporation.
- 32 Polling Division No. 23:-Comprising all that territory bounded on the north by the north limits of the Corporation, on the west by the center of Fillette Road, on the south by the center of Ontario Street running easterly to the east limits of the Corporation, on the east by the east limits of the Corporation.
- 33 Polling Division No. 24:-Comprising all that territory bounded on the south by the center of Seminole Street, on the west by the alley between Francois Road and Bernard Road, on the east by the east limits of the Corporation, on the north by the Canadian National Railway.
- 34 Polling Division No. 25:-Comprising all that territory bounded on the north by the centre of Semimole Street; on the south by the centre of Alice Street, on the west by the alley between Bernard Road and Francois Road; on the east by the easterly limits of the Corporation.
- 35 Polling Division No. 26:-Comprising all that territory bounded on the north by the centre of Alice Street, on the south by the centre of Tecumseh Road, on the west by the alley between Francois Road and Bernard Road; on the east by the easterly limits of the Corporation.

PROVINCE OF ONTARIO

102 DISTRICT OF ESSEX EAST

Enumeration Area

RIVERSIDE TOWN

#6-39 104/1-7

- Polling Division No. 1:-Comprising that section of the Town of Riverside which includes Thompson Boulevard to the west boundary of Riverside and from north to south boundary of Riverside. Polling Division No. 2:-Comprising that section of the Town of **River** de which includes Prade Avenue; Lillian Avenue, St. Clair Avenue, and Edgewood Avenue; from the north to the south boundary of Riverside.
- 37 Polling Division No. 3:-Comprising the following sections of Riverside, namely; Villair Avenue, St. Louis Avenue; Reedmere Road, Vernon Street; and Riverside Drive, from the east limit of plan 1100 to Esdras Avenue. Polling Division No. 4:-From and including Esdras Avenue to line between lots 118-119, comprising that section of the Town of Riverside which includes Esdras Avenue, Glidden Avenue, Jefferson Avenue, Patrice Drive and Victor Drive.
- 58 Polling Division No. 5:-Comprising that section of the Town of Riverside from the line between farm lots 118 and 119 to and including the west side of St. Rose Avenue to plan 1247 and to the east side of plan 1247, and from the north to the south boundary. **Palling Division No. 6:-Comprising all that pertion** of the Town of Riverside bounded by St. Rose Avenue on the west and south, and northerly boundary of Riverside on the north and line between farm lots 126 and 127 on the east, and including plan number 1145.
- 39 Polling Division No. 7:-Comprising that section of the Town of Riverside from and including St. Paul Avenue on the West to and including Frank Avenue on the east from the north to the south boundary, and including the westerly side of Lauson Road to the C.N.Ry., south of plan 980, plan 835, and plan 1211. Polling Division No. 8:-Comprising that pertion of the Town of Riverside from and including both sides of Watson Avenue, on the west to the easterly boundary of Riverside and from the north to the south limits of Riverside.

TECUMSEH TOWN

40,41 Polling Division No. 1:-Bounded on the north by south limit of the Canadian National Railway lands, on the west by the west limit of the Corporation, on the south by the southerly limit of the Corporation, and on the east by the centre line of Lesperance Road. Polling Division No. 3:-Bounded on the north by the centre line of St. Louis Street and the production thereof easterly to the east limit of the Corporation and westerly to the west limit of the Corporation, on the west by the westerly limit of the

(8)

PROVINCE OF ONTARIO

102 DISTRICT OF ESSEX EAST

Enumeration Area

TECUMSEH TOWN (con.)

40 (con.) Corporation, on the south by the north limit of the Canadian National Railway's lands and on the east by the east limit of the Corporation.

41 Polling Division No. 2:-Bounded on the north by the south limit of the Canadian National Railway's lands, on the west by the centre line of Lesperance Road, on the south by the southerly limits of the Corporation and on the east by the easterly limits of the Corporation. Polling Division No. 4:-Bounded on the north by the centre line of Central Street and the production thereof easterly to the east limit of the Corporation and westerly to the west limit of the corporation, on the west by the westerly limit of the Corporation, on the south by the centre line of St. Louis Street and the production thereof easterly to the east limit of the Corporation and westerly to the west limit of the Corporation, and on the east by the east limit of the Corporation. Polling Division No. 5:- Bounded on the north by the Lake St. Clair, on the west by the westerly limit of the Corporation, on the south by the centre line of Central Street, and the production thereof easterly to the east limit of the Corporation and westerly to the west limit of the Corporation, and on the east by the east limit of the Corporation.

TILBURY TOWN

- 42 Polling Division No. 1:-Comprising all that part of the town lying north of the M.C.R. Polling Division No. 2:-Comprising all that part of the Town lying west of Queen Street, south M. C. R. R. to limits of Town.
- Polling Division No. 3:-Comprising all that part of the Town
 lying east of Queen Street and north of Canal Street to M. C.
 R. R. Tracks. Polling Division No. 4:-Comprising all that part
 of the Town lying east of Queen Street and south of Canal Street.

(9)

PROVINCE OF ONTARIO

102 DISTRICT OF ESSEX EAST

Enumeration

Area

WALKERVILLE TOWN (ST. ANDREW'S WARD)

- 44-5% Polling Division No. 1:-Comprising all that portion of the said ward bounded on the north by the Detroit River, on the west by the westerly limit of the Town, on the south by the centre of Wyandotte Street and on the east by the centre of Windermere Road. Polling Division No. 2:-Comprising all that portion of the said ward bounded on the north by the centre of Wyandotte Street, on the west by the westerly limit of the Town, on the south by the centre of Niagara Street, and on the east by the centre of Windermere Road.
- 45 Polling Division No. 3:-Comprising all that portion of the said ward bounded on the north by the centre of Niagara Street, on the west by the westerly limit of the Town, on the south by the centre of Huron Street, and on the east by the centre of Windermere Road. Polling Division No. 4:-Comprising all that portion of the said ward bounded on the north by the centre of Huron Street, on the west by the westerly limit of the Town, on the south by the centre of Ontario Street, on the east by the centre of Kildare Road.
- 46 Polling Division No. 5:-Comprising all that portion of the said ward bounded on the north by the centre of Ontario Street, on the west by the westerly limit of the Town, on the south by the * centre of Ottawa Street, on the east by the centre of Windermere Road. Polling Division No. 6:-Comprising all that portion of the said ward bounded on the north by the centre of Ottawa Street, on the west by the westerly limit of the Town, on the south by the southerly limit of the Essex Terminal Railway right-of-way, on the east by the centre of the Alley between Lincoln and Windermere Road. Polling Division No. 7:-Comprising all that portion of the said ward bounded on the north by the southerly limit of the Essex Terminal Railway right-of-way, on the west, by the west Town Limit, on the south by the centre of Tecurseh Road, on the east by the centre of the Alley between Lincoln and Windermere Roads.
- 47 Polling Division No. 8:-Comprising all that portion of the said ward bounded on the north by the Detroit River, on the west by the centre of Windermere Road, on the south by the centre of Tuscarora Street, on the east by the centre of Kildare Road. Polling Division No. 9:-Comprising all that portion of the said ward bounded on the north by the centre of Tuscarora Street, on the west by the centre of Windermere Road, on the south by the centre Huron Street to Devenshire Road, thence northerly, on the east by the centre of Devenshire Road to Niagara Street, then westerly on Niagara Street to Kildare Road, thence northerly on the centre of Kildare Road.

(10)

PROVINCE OF ONTARIO

102 DISTRICT OF ESSEX EAST

Enumeration Area

WALKERVILLE TOWN (ST. ANDREW'S WARD) (con.)

48

Polling Division No. 10:-Comprising all that portion of the said ward bounded on the north by the centre of Ontario Street, on the west by the centre of Windermere Road, on the south by the centre of Ottawa Street, on the east by the centre of Kildare Road. Polling Division No. 11:-Comprising all that portion of the said ward bounded on the north by the centre of Ottawa Street, on the west by the centre of the Alley between Lincoln and Windermere Roads, on the south by the southerly limit of the right-of-way of the Essex Terminal Railway, on the east by the centre of Kildare Road.

49 Polling Division No. 12:-Comprising all that portion of the said ward bounded on the north by the southerly limit of the right-of-way of the Essex Terminal Railway, on the west by the Alley between Lincoln and Windermere Roads, on the south by the centre of Tecumseh Read, on the east by the centre of Kildare Road.

ST. GEORGE'S WARD

50

Polling Division No. 13:-Comprising all that portion of the said ward bounded on the north by the Detroit River, on the west by the centre of Kildare Road, on the south by the centre of Niagara Street, on the east by the Alley between Argyle and Monmouth Roads.

- 51 Polling Division No. 14:-Comprising all that portion of the said ward bounded on the north by the centre of Niagara Street, on the west by the centre of Devenshire Road from Niagara Street to Huron Street, thence by the centre of Kildare Road from Huron Street to Ottawa Street, on the south by the centre of Ottawa Street, on the east by the alley between Argyle and Monmouth Roads from Ottawa Street to Huron Street and the centre of Monmouth Road from Huron to Niagara Street.
- 52 Polling Division No. 15:-Comprising all that portion of the said ward bounded on the north by the centre of Ottawa Street, on the west by the centre of Kildare Road, on the south by the centre of Tecumseh Road, on the east by the centre of the alley, between Argyle Road and Monmouth Road and the projection thereof southerly.

(11)

PROVINCE OF ONTARIO

102 DISTRICT OF ESSEX EAST

Enumeration Area

WALKERVILLE TOWN (ST. DENIS'S WARD)

- 53 Polling Division No. 16:-Comprising all that portion of the said ward bounded on the north by the Detroit River, on the west by the centre of the Alley between Argyle and Monmouth Roads, on the south by the centre of Niagara Street, on the east by the easterly limit of the Town.
- 54 Polling Division No. 17:-Comprising all that pertion of the said ward bounded on the north by the centre of Niagara Street, on the west by the centre of Monmouth Road from Niagara Street to Huron Street, thence by the alley between Argyle and Monmouth Roads, from Huron Street to Ontarie Street, on the south by the centre of Ontario Street, on the east by the easterly limit of the Town. Polling Division Ne. 18:-Comprising all that portion of the said ward bounded on the north by the centre of Ontario Street, on the west by the centre of the alley between Argyle and Monmouth Roads and the projection thereof southerly to Tecumseh Road, on the gouth by the centre of Tecumseh Road, on the east by the easterly limit of the Town.
- 55 Polling Division No. 19:-Comprising all that portion of the said ward bounded on the north by the centre of Tecumseh Road, on the west by the centre of Byne Road from Tecumseh Road to the centre of Somme Avenue, thence easterly along the centre of Somme Avenue, to the centre of Walker Road, thence southerly along the centre of Walker Road to the southerly limit of the Municipality, thence easterly along the southerly limit of the Municipality to the easterly Town limit, on the east by the easterly Town limit. Polling Division No. 20:-Comprising all that portion of the said ward bounded on the north by the centre of Tecumseh Road, on the west by the centre of Kildare Road, on the south by the south Town limit; thence northerly along the centre of Walker Read te the centre of the Somme Avenue; thence westerly along the centre of Somme Avenue to the centre of Bying Road; thence southerly along the centre of Byng Road to the centre of Tecumseh Road.

56 Polling Division No. 21:-Comprising all that portion of the said ward bounded on the north by the centre of Tecumseh Read, on the west by the centre of Windermere Road, on the south by the southerly Town limit; and on the east by the centre of Kildare Read. Polling Division No. 22:-Comprising all that portion of the said ward bounded on the north by the centre of Tecumseh Road, on the west by the westerly limit of the Town, on the south by the south limit of the Town, on the centre of Windermere Read.

PROVINCE OF ONTARIO

102 DISTRICT OF ESSEX EAST

Enumeration Area

BELLE RIVER VILLAGE

57,2,10 Pelling Division No. 1 and 2:-Comprising all of the Village of Belle River.

ST. CLAIR BEACH VILLAGE

58 Pelling Division No. 1:-Comprising the whole Municipality.

PROVINCE OF ONTARIO -

103. DISTRICT OF ESSEX SOUTH

Enumeration Area

ANDERDON TOWNSHIP

- 1-4 Polling Bivision No. 1. Comprising all that part of the Township South of the Middle Side Line and West of the Road between Concessions 4 and 5 and East of the Road between Concessions 1 and 2.
- 2 Polling Division No. 2. Comprising all that part of the Township South Sf the Middle Side Line and East of the Road between the 4th and 5th Concession to the East Town Line. Polling Division No. 4. - Comprising all that part of the Township North of the Middle Side Line and East of the Road between Concessions 4 and 5 to the East Town Line.
- 3 Polling Division No. 3A.- Comprising all that part of the Township North of the Middle Side Line and West of the Road between the 2nd and 3rd Concessions. Polling Division No. 5.- Comprising all that part of the Township, South of the Middle Side Line and West of the Road between the 1st and 2nd Concessions of Anderdon.
- 4 Polling Division No. 3B.- Comprising all that part of the Township North of the Middle Side Line, being the 3rd and 4th Concessions.

COLCHESTER SOUTH TOWNSHIP

- S-8 Polling Division No. 1.-Comprising lots 1 to 15 in the Gore, lots 10 to 11; Gore between 11 and 12, and West Half of Lot 12 in the 2nd Concession; Lots 10 and 11 and Gore between 11 and 12 and West Half of 12 in the 3rd and 4th Concessions; Lots 10 and 11 and Gore between 11 and 12 in the 5th Concession, and Lots 10, 11 and 12 in the 6th Concession, except that part of the Town of Harrow comprising Sub-Division B.
- 6 Polling Division No. 2.-Comprising Lots 32 to 67 in the 1st Concession, includive. Polling Division No. 3.-Comprising Lots 68 to 97, in 1st Concession, inclusive.
- 7 Polling Division No. 4.-Comprising Lots 16 to 20, inclusive, in Gore; lots East Half of 12 to 19, inclusive, in the 2nd, 3rd and 4th Concessions; Lots 12 to 19 in the 5th Concession and Lots 13 to 21, inclusive, in the 6th Concession.
- 8 Polling Division No. 5.-Comprising Lots 1 to 9, inclusive, in the 2nd and 3rd Concessions; Lots 3 to 9, inclusive in the 4th and 5th Concessions, and Lots 1 to 9 inclusive in the 6th Concession, except that part of the above Lots within the Town of Harrow, comprising Polling Division A.

PROVINCE OF ONTARIO

(2)

103. DISTRICT OF ESSER SOUTH

Enumeration Area

_____N_60

COLCHESTER NORTH TOWNSHIP

- 9-/2 Polling Division No. 1A, S.M.R.- Comprising Lots 13 to 21, inclusive, in the 7th, 8th and 9th Concessions; Lots 17 to 21, inclusive, in the 10th Concession; and Lots 18 to 34, inclusive, on South side of halden Road.
- 10 Polling Division No. 1B, N.M.R.- Comprising Lots 9 to 17, inclusive, in the 4th Concession; 9 to 18, inclusive, in the 13th Concession; Lots 9 to 15, inclusive, in the 12th Concession and Lot 9, in the 11th Concession; Lots 18 to 34, inclusive, on the North side of Malden Road, and all of Lot 280 and parts of Lots 281 to 286, South Talbot Road.
- Polling Division No. 2.- Comprising Lots 5 to 12, inclusive in the 7th Concession; Lots 7 to 12, inclusive, in the 8th Concession; Lot 12, inclusive, in the 9th Concession; north half of Lots 6, 7, 8, and all of Lots 9 to 17, inclusive, South of Malden Road; Lots 6 to 17, inclusive North of Melden Road, and Lots 5 to 8, inclusive, in the 11th Concession; 7 and 8 in the 12th Concession, and Lot 8, Concession 13 and 14.
- 12 Polling Division No. 3.- Comprising Lots 1 to 4, inclusive, in the 7th, 10th, 11th, 12th, 13th, 14th Concessions; Lots 5 and 6, Concession 12; and 5, 6 and 7, Concessions 13 and 14; Lots 1 to 5, inclusive, North and South sides of Malden Road, and South Half of Lots 6, 7 and 8, on South side of Malden Road.

GOSFIELD NORTH TOWNSHIP

- 13-17 Polling Division No. 1.- Comprising all lands in the 6th and 7th Concessions and South half of Lots in the 8th Concession South of Talbot Road, and Lots 265, 266, 267, 268, 269, 270, 271 and East half of Lot 272, South Talbot Road, and South half of Lots 265, 266, 267, 268 and 269, North of Talbot Road.
- 14 Polling Division No. 2.- Comprising all that portion of Gosfield North, commencing at the centre of Lots in the 8th Concession, thence East to Western Division Road, thence North along the Centre of Lot 272 to the North Rear Road to the Line between Lots 10 and 11 to the North Town Line, thence West following the town line to the place of beginning.
- 15 Polling Division No. 3. Comprising the North half of Lots 265, 266, 267, 268 and 269, North of Talbot Road, and all of Lots 270, 271 and East half of Lot 272, North of Talbot, Road and Lots 11 to 14, inclusive in the 8th, 9th, 10th and 11th Concessions.

PROVINCE OF ONTARIO

103. DISTRICT OF ESSEX SOUTH

Enumeration Area

- 16 Polling Division No. 4.- Comprising the North halves of Lots in the 8th Concession, and all those Lots in the 9th, 10th and 11th Concessions of Gosfield North, east of Division Line, between Lots 14 and 15.
- 17 Polling Division No. 5.- Comprising all of Talbot Road Lot No. 264, and all of the lands lying East of the North Rear Road in the 6th and 7th Concessions, and the South halves of the lots East of the line between Lots 14 and 15 in the 8th Concession.

GOSFIELD SOUTH TOWNSHIP

- 18-22 Polling Division No. 1.- Comprising all that portion of the Township commencing at the Southwest corner; thence North to Road between the Fourth Section and the Fourth Section and the Second Concession, thence East to the line between Lots 10 and 11, in the First Concession, Western Division, thence South along Line of said Lots to the West Shore, thence west to the place of beginning.- Polling Division No. 5.- Comprising that portion of the Township commencing at the Southwest corner of Lot A in the 2nd Concession; thence East to Line between Lots H and I; thence north along said line to the 4th Concession; thence North along the Line between Lots 8 and 9; in the 4th and 5th Concessions; thence West to the Town Line; thence South to the place of beginning.
- 19 Polling Division No. 2.- Eastern Division.- Comprising all that portion of the Township, commencing at a point on the East side of Division Road, at the North limit of the Town of Kingsville; thence North to the Rear Road, thence South and East along the Rear Road; to the Fourth Concession Road; thence East along the Fourth Concession Road to the Side Road between Lots 6 and 7; thence South to the Lake Shore; thence Westerly along the Lake Shore to the eastern Boundary of the Town of Kingsville; thence North and West along the Boundary of the Town of Kingsville to the place of beginning.
- 20 Polling Division No. 2., Western Division. Comprising all that portion of the Township, commencing at a point on the West side of the Division Road at the North Limit of the Town of Kingsville; thence West and South, following the Line between the Town of Kingsville and the Township of Gosfield South to the Lake Shore; thence Westerly to the Southwest corner of Lot 10, in the First Concession, W.D.; thence North along the line be tween Lots 10 and 11 to the Second Concession Road; thence North along the line between Lots H and O in the 2nd and 3rd Concession; thence North along the line between Lots 8 and 9 in the 4th and 5th Concessions to the North Town Line; thence East along the North Town Line to the Division Road; thence South to the place of beginning.
- 21 Polling Division No. 3.- Comprising Lots 7 to 13 in the 1st, 2nd and 3rd. Concessions

PROVINCE OF ONTARIO

(4)

105. DISTRICT OF ESSEX SOUTH

Enumeration

Area

²² Polling Division No. 4.- Comprising that portion of the Township of Gosfield South, commencing at the Southeast corner of Lot 24, in the Ath Concession; thence West to Road between Lot 13 in the 4th Concession and Lot 260, T.R.S.; thence along said road to Town line between North and South Gosfield; thence along said Road to East Town Line; thence South to place of beginning.

MALDEN TOWNSHIP

- 23 Polling Division No. 1.- Comprising all that part of the Township of Malden South of the Middle Side Road and East of the Road between the 3rd and 4th Concessions. Polling Division No. 2.- Comprising all that portion of the Township of Malden, North of the Middle Side Road and East of the Road between the 3rd and 4th Concessions.
- 24 Polling Division No. 3.~ Comprising all that portion of the Township of Malden, West of the Road between the 3rd and 4th Concessions, including Knapp's Island and Bois Blanc Island.

MERSEA TOWNSHIP

- 25-32 Polling Division No. 1.- Comprising all lands in the Township South of Talbot Road and West of Erie Street. Polling Division No. 1A.- Comprising all lands South of Talbot Road, West of Side Road between Lots 237 and 238 and West of Side Road between Lots 12 and 13 and East of Erie Street, in the Township of Mersea.
- 26 Polling Division No. 2.- Comprising Lots 13 to 21, inclusive, in Concessions B, C, and D. including Point Pelee. Polling Division No. 3.-Comprising all Lots East of the Side Road between Lots 12 and 13, in Concession A; Lots 13 to 21, inclusive, in the 1st and 2nd Concessions, and Lots 18, 19, 20 and 21, in the 3rd Concession.
- 27 Polling Division No. 4.- Comprising all Lots East of the Division Line between Lots 21 and 22, in the 1st, 2nd, 3rd and 4th Concessions, and the dividing line between Lots 226 and 227, North and South of Talbot Road and South of the Allowance for Road in the Rear of Talbot Street, Lots Worth of Talbot Street, not including the Village of Wheatley.
- 28 Polling Division No. 5. Comprising Lots 227 to 237, inclusive, North and South and Gore Lot 12, in the 4th Concession and Lots 11 to 15 in the 5th Concession. Polling Division No. 6. Comprising Lots 16 to 18, inclusive, in the 5th Concession; Lots 13 to 22, inclusive, in the 6th Concession and Lots 13 to 24, inclusive, in the 7th and 8th Concessions.

PROVINCE OF ONTARIO

(5)

103. DISTRICT OF ESSEX SOUTH

.

٩

. • . .

.

• •

Enumeration Area	· · · · · · · · · · · · · · · · · · ·
29	Polling Division No. 7 Comprising Lots 13 to 24, inclusive, in the 9th, 10th and 11th Concessions. Polling Division No. 9 Comprising Lots 1 to 12, inclusive, in the 10th and 11th Concessions.
30	Polling Division No. 8 Comprising the North halves of Lots 1 to 12, inclusive, in the 7th Concession, and Lots 1 to 12, inclusive, in the 8th and 9th Concessions.
31	Polling Division No. 10 Comprising loss 1 to 10, inclusive, in the 5th Concession, Lots 1 to 12, inclusive, in the 6th Concession, and the South halves of Lots 1 to 12, in the 7th Concession.
32	Polling Division No. 11 Comprising all Lots South of the 5th Concession Road and West of the Side Road between Lots 237 and 238, North of Talbot Road.
,	PELEE TOWNSHIP
33	Polling Division No. 1 Comprising all portions of Pelee Island,
	SANDWICH SOUTH TOWNSHIP
34-37	Polling Division No. 1 Comprising the Southwest part of the Township bounded on the North by the Talbot Road; on the East by the line between Lots 298 and 299, and the centre of the 8th Concession; and south and West by the Townline.
35	Polling Division No. 2 Comprising the Northwest part of the Township bounded on the West and North by the Townline, on the South Side by the Talbot Road; and on the East by line between Lots 298 and 299, N.T.R. and 9th Concession.
36	Polling Division No. 3 Comprising the Northeast part of the Township bounded on the East and North by the Townline; on the South by the North Rear Road; on the West by 9th Concession.
	Polling Division No. 4 Comprising the Southeast part of the Township, bounded on the North by the North Rear Road, on the west by the line between Lots 298 and 299, Talbot Road, and centre of the 8th Concession, on the East and South by Townline.
	AMHERSTBURG TOWN
	Polling Division No. 1 Comprising all lands West of Bathurst Street and South of Richmond Street to the Southerly Limits.

.

PROVINCE OF ONTARIO

(6)

 \mathbf{b}

103. DISTRICT OF ESSEX SOUTH

Enumeration Area Polling Division No. 2.- Comprising all land East of Bathurst Street 39 west of King Street, South of Richmond Street to Southerly Limits. Polling Division No. 3 .- Comprising all lands East of King Street and South of Richmond Street. 40 Polling Division No. 4.-. Comprising all lands North of Richmond Street and South of Elm Street. Polling Division No. 5.- Comprising all lands North of Richmond, East of Sandwich Street and South of Alma Street. Polling Division No. 6.- Comprising all lands North of Elm Street, west of Sandwich Street to the Limits, and North of Alma and East of Sandwich Street to the Limits. ESSEX TOWN 41 Polling Division No. 1.- All that part of the Town of Essex lying south of Talbot Street and West of Centre Street. Polling Division No. 2 .-All that part of the Town of Essex, lying East of Centre Street and to 4-12 the South of Talbot Street. 42 Polling Division No. 3.- All that part of the Town of Essex North of Talbot Street and West of all lands abutting on Arthur Avenue and North of Maidstone Avenue from Junction with Arthur Avenue. Polling Division No. 4.- All that part of Town of Essex North of Talbot Street and East of all land abutting on the Westerly side of Arthur Avenue. HARROW TOWN 43 Polling Sub-Divisions A and B.- Comprising all of the Town of Harrow. 5-8 KINGSVILLE TOWN Polling Sub-Division No. 1.- Comprising all that portion of the Town of 44 Kingsville. West of Division Street and both sides of Main Street and North to Town Limits. Polling Division No. 1A .- Comprising all that portion of the Town of Kingsville, West of Division Street and North of 18-22 Mill Street to South side of Main Street. (Lots facing on Main Street are in No. 1 Division) .- Polling Division No. 3.- Comprising all that portion of the Town lying west of Division Street and South of Mill Street. Polling Division No. 2.- Comprising all that portion of the Town lying 45 East of Division Street and North of Mill Street. Polling Division No. 4 .-Comprising all that portion of the Town lying East of Division Street and South of Mill Street.

٠,

GENE 1931

PROVINCE OF ONTARIO

(7)

103. DISTRICT OF ESSEI SOUTH

Enumeration Area

LEAMINGTON TOWN

46-57 Polling Division No. 1.- North Ward.- Comprising that portion of the 25-32 said Town lying North of Talbot Street and East of Eric Street. Polling Division No. 3.- North Ward.- Comprising that portion of the Town lying North of Talbot Street and West of Eric Street, excepting there from that portion lying South of Clark Street and East of Elliott Street.

- 47 Polling Division No. 4.- North Ward.- Comprising that part of the Town lying North of Talbot Street, West of Eric Street, South of Clark Street and East of Elliott Street.
- 48 Polling Division No. 5.- West Ward.- Comprising that portion of the Town lying South of Talbot Street, West of Eric Street, North of Askew Street and East of Chestnut Street. Polling Division No. 6.- West Ward.-Comprising that portion of the Town lying South of Talbot Street, the Town Limits its Westerly Boundary North of Oak Street from the said Westerly Limits to Poplar Street; thence West of Poplar Street to Askew Street; thence North of Askew Street to Chestnut Street, thence West of Chestnut Street to Talbot Street.
- 49 Polling Division No. 7.- West Ward.- Comprising that part of the Town lying West of Eric Street, South of Askew Street, East of Poplar Street and North of Oak Street. Polling Division No. 8.- West Ward.- Comprising that portion of the Town lying West of Eric Street and South of Oak Street.
- 50 Polling Division No. 9.- East Ward.- Comprising that portion of the Town lying East of Eric Street, South of Robinson Street and West of Victoria Avenue. Polling Division No. 10.- Mast Ward.- Comprising that portion of the Town lying East of Eric Street, South of Talbot Street, West of Victoria Avenue and North of Robinson Street.
- 51 Polling Division No. 11.- East Ward.- Comprising that portion of the Town East of Victoria Avenue between Setterington Street and Oak Street. Polling Division No. 12.- East Ward.- Comprising that portion of the Town East of Victoria Avenue between Talbot Street and Setterington Street.

WHEATLEY VILLAGE

52 Polling Division Nos. 1 and 2.- Comprising all of the Village of Wheatley. 120/58-62

PROVINCE OF ONTARIO

104. DISTRICT OF ESSEX WEST

Enu	ne ra	at:	ion	
	Are	эа.		

SANDWICH (EAST)

- 1-7 Subdivision No. 1. Comprising 1st, 2d and 3d Concessions from the East Town Line and the Westerby limit of the Town of Tecumseh on the East to the line between Farm Lots 139 and 140 on the West.
- 2 Subdivision No. 2.- Comprising the lst, 2d and 3d Concessions from the lot line of Farm lot 139 to 140 on the east and the Lot Line for Farm Lot 117 and 118 on the West.
- 3 Subdivision No. 3.-Comprising second and third Concessions from the lot line between farm lots 117 to 118 on the east, to Pillette Road on the west.
- 4 Subdivision No. 4.- Comprising 1st concession from the lot line of farm lots 117 and 118 on the east to the easterly boundary of East Windsor on the west.
- 5 Subdivision No. 5.- Comprising second concession, from Pillette Road on the east to the limit of the Town of Walkerville and Pere Marquette Railway on the west.
- 6 Subdivision No. 6.- Comprising third concession from Pillette Road on the west to the lot line between farm lots 94 and 95 on the west. Subdivision No. 7. - Comprising that part of second concession from Pere Marquette Hailway on the east by the line between farm lots 90 and 91, north of Grand Marais Road, then on the north by the Grand Marais Road on the west by Howard Ave. and that part of Third Concession bounded on the West by the lot line of Farm lots 94 and 95 and on the west by Howard Avenue.
- 7 Subdivision No. 8.- Comprising that part of the 2d Concession which is south of the Canadian Pacific Railway and north of the Grand Marais Road from the line between farm lots 90 and 91 and on the west by Howard Avenue.

SANDWICH TOWNSHIP (NEST)

- 8-15 Subdivision No. 1.- Comprising the Malden Road north of Lots No. 26 in the First Concession, and north of Lot 21 in the Second Concession on the Disputed Road, north of Lot 21 to the Huron Line.
- 9 Subdivision No. 2.- Comprising Martin's Lane from Matchett Road easterly Malden Road south of Lot 27 in the First Concession and south of Lot 22 in the second concession to Anderdon and thence on the road between the Second and Third Concessions to Lot 16.
- 10 Subdivision No. 3.- Comprising the Huron Line and all parts south of the road between the Second and Third Concessions, L'Assomption.

PROVINCE OF ONTARIO

(2)

104. DISTRICT OF ESSEX WEST

Enumeration

Area

- 11 Subdivision No. 4.- Comprising all that portion of the Township between the Corporation of Windsor and Sandwich, and the First and Second Concessions of L'Assumption.
- 12 Subdivision No. 5.- Comprising the Front Road north of Martin's Lane to the Corporation of LaSalle, the Langlois Road, the road between Lots 35 and 36 and Fighting Island.
- 13 Subdivision No. 6.- Comprising the Front Road from Anderdon Townline to Martin Lane and Martin Lane Easterly to Matchett Road.
- 14 Subdivision No. 7.- Comprising the Marais Road and Pt. 63, 79 and 80 in the 2d and 3d Concession.
- 15 Subdivision No. 8.- Comprising Lots No. 3 to 8 in the Third Concession, and Lots 1 to 8 in the Fourth Concession and the southerly part of Lots 1, 2 and 3 in the Sixth Concession, and all of Seventh and Eighth Concessions east of Huron Line.

WINDSOR CITY

Ward No. 1

- 16-68 Enumeration Area No. 1.- Comprising all that portion of the said ward bounded as follows: On the north by the Detroit River, on the south by the centre of Wyandotte Street, on the west by the limits of the city and on the east by the centre of Campbell Avenue.
- 17 Enumeration Area No. 2.- Comprising all that portion of the said ward bounded as follows: On the North by the Detroit River, on the south by the centre of Wyandotte Street, on the west by the centre of Campbell Ave. and on the east by the Centre of Curry Avenue.
- 18 Enumeration Area No. 3.- Comprising all that portion of the said ward bounded as follows: On the north by the Detroit River, on the south by the centre of Wyandotte Street, on the west by the centre of Curry Avenue and on the east by the centre of Cameron Ave.
- 19 Enumeration Area No. 4.- Comprising all that portion of the said ward bounded as follows: On the north by the Detroit River, on the south by the centre of Wyandotte Street on the west by the centre of Cameron Avenue and on the east by the centre of Oak Avenue.
- 20 Enumeration Area No. 5.- Comprising all that portion of the said ward bounded as follows: On the north by the Detroit River, on the south by the centre of Wyandotte Street, on the west by the centre of Oak Avenue and on the east by the boundary of the Ward.

PROVINCE OF ONTARIO

104. DISTRICT OF ESSEX WEST

Enumeration

- 21. Enumeration Area No. 6.- Comprising all that portion of the said ward bounded as follows: On the north by the centre of Wyandotte St., on the south by the centre of Erie St. from the east boundary of the ward to the centre of Wellington Ave. and by the centre of Adanac Avenue from the centre of Wellington Avenue to the centre of McKay Avenue, on the west by the centre of McKay Avenue and on the east by the boundary of the ward.
- 22 Enumeration Area No. 7.- Comprising all that portion of said ward bounded as follows: On the north by the centre of Wyandotte Ave., on the south by the centre of Adamac Avenue, on the west by the limits of the city and on the east by the centre of McKay Avenue.
- 23 Enumeration Area No. 8.- Comprising all that portion of the said ward bounded as follows: On the north by the centre of Adanac Ave., on the south by the centre of Tecumseh Road, on the west by the limits of the City and on the east by the centre of Campbell Avenue.
- 24 Enumeration Area No. 9.- Comprising all that portion of the said ward bounded as follows: On the North by the centre of Adanac Avenue, on the south by the centre of Tecumseh Road, on the west by the centre of Campbell Avenue and on the east by the centre of McKay Avenue.
- 25 Enumeration Area No. 10.- Comprising all that portion of said ward bounded as follows: On the north by the centre of Erie St. from the eastern boundary of the ward to the centre of Wellington Ave., and by Adanac Ave. from the centre of Wellington Ave. to the centre of McKay Ave., on the couth by the centre of Tecansch Road, on the west by McKay Ave. end on the east by the boundary of the Ward.
 - WARD NO. 2
- 26 Enumeration Area No. 11.- Comprising all that portion of the said Ward bounded as follows: On the North by the Detroit River, on the south by the centre of London Street, on the west by the boundary of the ward and on the east by the centre of Bruce Avenue.
- 27 Enumeration Area No. 12.- Comprising all that portion of the said ward bounded as follows: On the North by the Detroit River, on the south by the centre of London Street, on the west by the centre of Bruce Avenue and on the east by the centre of Ouellette Ave.
- 28 Enumeration Area No. 13.- Comprising all that portion of the said ward bounded as follows: On the North by the centre of London St. on the south by the centre of Wyandotte Street, on the west by the centre of Dougall Ave. and on the east by the centre of Ouellette Ave.

(3)

PROVINCE OF ONTARIO

(4)

104. DISTRICT OF ESSEX WEST

Enumeration Area

- 29 Enumeration Area No. 14.- Comprising all that portion of the said ward bounded as follows: On the North by the centre of London St., on the south by the centre of Wyandotte St., on the west by the centre of Bruce Ave. and on the east by the centre of Dougall Ave.
- 30 Enumeration Area No. 15.- Comprising all that portion of the said ward bounded as follows: On the north by the centre of London St., on the south by the centre of Wyandotte St., on the west by the boundary of the ward and on the east by the centre of Bruce Avenue.
- 31 Enumeration Area No. 16.- Comprising all that portion of said ward bounded as follows: On the north by the centre of Wyandotte Street, on the south by the centre of Erie St., on the west by the boundary of the ward and on the east by the centre of Bruce Ave.
- 32 Enumeration Area No. 17.- Comprising all that pertion of the said ward bounded as follows: On the north by the centre of Wyandotte St., on the south by the centre of Eric St., on the west by the centre of Bruce Ave. and on the east by the centre of Deugall Ave.
- 33 Enumeration Area No. 18.- Comprising all that portion of the said ward bounded as follows: On the north by the centre of Wyandotte Street, on the south by the centre of Erie St., on the west by the centre of Dougall Ave. and on the east by the centre of Ouellette Ave.
- 34 Enumeration Area No. 19.- Comprising all that portion of the said ward bounded as follows: On the north by the centre of Eris St., an the south by the centre of Giles Boulevard, on the west by the centre of Church St., and on the east by the centre of Ouellette Ave.
- 35 Enumeration Area No. 20.- Comprising all that portion of the said ward bounded as follows: On the north by the centre of Erie St., on the south by the centre of Giles Boulevard, on the west by the boundary of the ward and on the east by the centre of Church Street.
- 56 Enumeration Area No. 21.- Comprising all that portion of the said Ward bounded as follows: On the north by the centre of Giles Boulevard, on the south by the centre of Tecumsen Road, on the west by the boundary of the ward and on the east by the centre of Bruce Ave.
- 37 Enumeration Area No. 22.- Comprising all that portion of the said ward bounded as follows: On the north by the centre of Giles Boulevard, on the south by the centre of Sheperd Avenue, on the west by the centre of Bruce Ave. and on the east by the centre of Ouellette Ave.
- 38 Enumeration Area No. 23.- Comprising all that portion of the said ward bounded as follows: On the north by the centre of Sheperd Ave., on the south by the centre of Tecumseh Road, on the west by the centre of Bruce Ave. and on the east by the centre of Ouellette Ave.

PROVINCE OF ONTARIO

104. DISTRICT OF ESSEX WEST

Enumeration

Area

39 Enumeration Area No. 24.- Comprising all that portion of the said ward bounded as follows: On the north by the centre of Tecumseh Road, on the south by the C.P.R., on the west by the C.P.R. and on the east by the centre of Ouellette Ave.

WARD NO. 3

- 40 Enumeration Area No. 25.- Comprising all that portion of the said ward bounded as follows: On the north by the Detroit River, on the south by the centre of Wyandotte Street, on the west by the centre of Ouellette Avenue and on the east by the centre of McDougall Ave.
- 41 Enumeration Area No. 26.- Comprising all that portion of the said ward bounded as follows: On the north by the Detroit River, on the south by the centre of Wyandotte Street, on the west by the centre of McDougall Avenue and on the east by the centre of Aylmer Avenue.
- 42 Enumeration Area No. 27.- Comprising all that portion of the said ward bounded as follows: On the north by Detroit Eiver, on the south by the centre of Wyandotte St., on the west by the centre of Aylmer Avenue and on the east by the centre of Marenette Avenue.
- 43 Enumeration Area No. 28.- Comprising all that portion of the said ward bounded as follows: On the north by the centre of Wyandotte St., on the south by the centre of Erie St., on the west by the Centre of Glengarry Avenue and the centre of Howard Avenue and on the east by the centre of Marenette Ave.
- 44 Enumeration Area No. 29.- Comprising all that portion of the said ward bounded as follows: On the north by the centre of Wyandotte St., on the south by the centre of Erie Street, on the west by the centre of McDougal St., and on the east by the centre of Glengarry Avenue and the centre of Howard Avenue.
- 45 Enumeration Area No. 30.- Comprising all that portion of the said ward bounded as follows: On the north by the centre of Wyandotte Street, on the south by the centre of Erie Street, on the west by the centre of Ouellette Avenue and on the east by the centre of McDougall Street.
- 46 Enumeration Area No. 31.- Comprising all that portion of the said ward bounded as follows: On the north by the centre of Erie Street, on the south by the centre of Giles Boulevard, on the west by the centre of Ouellette Ave and on the east by the centre of Mercer Street.

PROVINCE OF ONTARIO

104. DISTRICT OF ESSEX WEST

Enumeration

Area

- 47 Enumeration Area No. 32.- Comprising all that portion of the said ward bounded as follows: On the north by the centre of Eric Street, on the south by the centre of Giles Boulevard, on the west by the centre of Mercer Street and on the east by the centre of Ouellette Ave.
- 48 Enumeration Area No. 33.- Comprising all that portion of the said ward bounded as follows: On the north by the centre of Giles Boulevard, on the south by the centre of Sheperd Avenue, on the west by the centre of Mercer Street and on the east by the centre of Marenette Avenue.
- 49 Enumeration Area No. 34.- Comprising all that portion of the said ward bounded as follows: On the north by the centre of Giles Boulevard, on the south by the centre of Sheperd Avenue, on the west by the centre of **Guallette** Avenue and on the sast by the centre of Mercer Street.
- 50 Enumeration Area No. 35.- Comprising all that portion of the said ward bounded as follows: On the north by the centre of Sheperd Avenue, on the south by the centre of Tecumseh Road, on the west by the centre of **Conlist**te Ave and on the east by the centre of Mercer Street.
- 51 Enumeration Area No. 36.- Comprising all that portion of the said ward bounded as follows: On the north by the centre of Sheperd Ave., on the **south** by the centre of Tecumseh Road, on the west by the centre of Mercer Street and on the east by the centre of Marenette Avenue.
- 52 Enumeration Area No. 37.- Comprising all that portion of the said ward bounded as follows: On the north by the centre of Tecumseh Road, on the south by the C.P.R., on the west by the centre of Howard Avenue and on the east by the centre of Marenette Avenue.
- 53 Enumeration Area No. 38.- Comprising all that portion of the said ward bounded as follows: On the north by the centre of Tecumseh Road, on the south by the C.P.R., on the west by the centre of Ouellette Avenue and on the east by the centre of Howard Avenue.

WARD NO. 4

- 54 Enumeration Area No. 39.- Comprising all that portion of the said ward bounded as follows: On the north by the Detroit River, on the south by the centre of Wyandotte Street on the west by the centre of Marenette. Avenue and on the east by the centre of Langlois Avenue.
- 55 Enumeration Area No. 40.- Comprising all that portion of the said ward bounded as follows: On the north by the Detroit River, on the south by the centre of Wyandotte Street, on the west by the centre of Langlois Avenue and on the east by the centre of Hall Avenue.

(6)

PROVINCE OF ONTARIO

104. DISTRICT OF ESSEX WEST

Enumeration

Area	_
56	Enumeration Area No. 41 Comprising all that portion of the said ward bounded as follows: On the north by the Detroit River, on the south by the centre of Wyandotte Street, on the west by the centre of Hall Ave. and on the east by the limits of the City.
57	Enumeration Area No. 42 Comprising all that portion of the said ward bounded as follows: On the north by the centre of Wyandotte St., on the south by the centre of Erie Street, on the west by the centre of Hall Ave. and on the east by the limits of the City.
58	Enumeration Area No. 43 Comprising all that portion of the said ward bounded as follows: On the North by the centre of Wyandotte Street, on the south by the centre of Erie St., on the west by the centre of Lang- lois Ave and on the east by the centre of Hall Ave.
59	Enumeration Area No. 44 Comprising all that portion of the said ward bounded as follows: On the north by the centre of Wyandotte Street, on the south by the centre of Erie Street, on the west by the centre of Marenette Ave. and on the east by the centre of Langlois Ave.
60	Enumeration Area No. 45 Comprising all that portion of the said ward bounded as follows: On the north by the centre of Erie Street, on the south by the centre of Giles Boulevard, on the west by the centre of Marenette Ave. and on the east by the centre of Marion Street.

61 Enumeration Area No. 46.- Comprising all that portion of the said ward bounded as follows: On the north by the centre of Erie Street, on the south by the centre of Giles Boulevard, on the west by the centre of Marion Street and on the east by the limits of the city.

62 Enumeration Area No. 47.- Comprising all that portion of the said ward bounded as follows: On the north by the centre of Giles Boulevard, on the south by the Essex Terminal Railway, on the west by the centre of Hall Ave. and on the east by the limits of the City.

63 Enumeration Area No. 48.- Comprising all that portion of the said ward bounded as follows: On the north by the centre of Giles Boulevard, on the south by the Essex Terminal Railway, on the west by the centre of Langlois Street, and on the east by the centre of Hall Avenue.

64 Enumeration Area No. 49.- Comprising all that portion of the said ward bounded as follows: On the north by the centre of Giles Boulevard, on the south by the Essex Terminal Railway, on the west by the centre of Marenette Ave, and on the east by the centre of Langlois Ave.

65 Enumeration Area No. 50.- Comprising all that portion of the said ward bounded as follows: On the north by the Essex Terminal Railway, on the south by the centre of Tecumseh Road, on the west by the centre of Marenette Avenue and on the east by the centre of Benjamin Avenue.

PROVINCE OF ONTARIO

(8)

104. DISTRICT OF ESSEX WEST

Enumeration

Area

- 66 Enumeration Area No. 51.- Comprising all that portion of the said ward bounded as follows: On the north by the Essex Terminal Railway, on the south by the centre of Tecumseh Road, on the west by the centre of Benjamin Ave. and on the east by the limits of the City.
- 67 Enumeration Area No. 52.- Comprising all that portion of the said ward bounded as follows: On the north by the centre of Tecumseh Road, on the south by the limits of the City, on the west by the centre of Woodlawn Ave. and on the east by the limits of the City.
- 68 Enumeration Area No. 53.- Comprising all that portion of the said ward bounded as follows: On the north by the centre of Tecumseh Road, on the south by the limits of the city on the west by the centre of Marchette Ave. and on the east by the centre of Woodlawn Ave.

LASALLE TOWN

69 Subdivision No. 1 - Comprising all of the Town of LaSalle. 8-15

GITENAY TOWN

70 Subdivision No. 1 - Comprising all of the Town of Ojibway.

SANDWICH TOWN

- 71-77 Subdivision No. 1 All resident west of the Essex Terminal Railway, south of Prince Read and Lot Street, from Peter Street to River and including the territory to the south limit of the Town. Subdivision No. 2 All resident east of the Essex Terminal Railway and south of Prince road to the Town Limit. Subdivision No. 3 All resident south side of Chippewa, Essex Terminal Railway, north side, South Street, and area included to River. Subdivision No. 4 All resident south side South Street, to Peter St., on the west side Peter St. to Lot St.; on the north side Lot St., to the River and east side of Peter St., north side of Prince Road, west side Queen St. and south side South St., both sides of King St., both sides Bloomfield Road, between South St. and Prince Road and including residents on Old Essex Subdivision.
- 72 Subdivision No. 6 All resident south sides of Mill Street, west side Peter St., and north side of Chippewa St., and on streets included in this area. Subdivision No. 7 - Allresident south sides of Mill St., Peter St. and Felix Ave., both sides of Linwood Place, west side of Bloomfield St., to Brock St., north Brock to Peter and east side of Peter St. to Mill St., and on streets included in this area. Subdivision No. 8 - All resident south side of Brock St., Peter St., to Bloomfield Road, and west side Bloomfield Road to Chippewa Street, and on north side of Chippewa Street to Peter Street, and east side of Peter Street, to Brock Street and all included in this area.

PROVINCE OF ONTARIO

104. DISTRICT OF ESSEX WEST

Enumeration	
Area	

73 Subdivision No. 11 - All resident north side of London St. and west side of Rosedale to Peter St., west side of Peter St. to Detroit St., north side of Detroit St. to River and including all residents in this area. Subdivision No. 12 - All resident south side of London St., east side of Rosedale, North side of Wyandotte to Huron Line, and including those within this area.

- 74 Subdivision No. 9 All resident between Bloomfield and Essex Terminal Rlwy., from Chippewa St. to Felix Ave. (not including south Linwood) all east of Felix, south of Mill Street to Essex Terminal Railway. Subdivision No. 10 - All resident between Essex Terminal Railway to Manchester Read and Huron Line and Wright Place. Subdivision No. 13 - All resident west side of Huron Line, south side of Wyandotte Street, north side of Mill Street to Victoria Ave., east side of Victoria to Rosedale and including all within this area. Subdivision No. 14 - All resident south side of Detroit Street, west side of Victoria Avenue, north side of Mill Street to River and all included in this area.
- 75 Subdivision No. 15 All resident on both sides of Partington Ave., between Wyandotte St. and London St., and including area opposite to the Detroit River. Subdivision No. 16 - All resident on both sides of Partington Ave. from Wyandotte Street to Tecumseh Read, and on Rankin Ave. from Wyandotte St. to Craig St., including those facing on Craig St. half way to Randolph St. Subdivision No. 17 - All resident on Riveria Ave. from London St. to the River, and on Rankin Blvd. between London St. and Wyandotte St. including those facing London St. between alley west of Partington Ave. and a point halfway between Rankin and Randolph.
- 76 Subdivision No. 18 All resident on Randolph Street between London Street and Wyandotte Streetz including the heuses facing on London Street, and three Families facing on Fanchette Avenue and Peterson Block on Wyandotte Street and corner of Randolph Avenue. Subdivision No. 19 - All resident on Park Place, Askin Avenue, California Avenue, Sunset Avenue, Patricia Road and Kennedy Place between London Street and the Detroit River and including all resident on north side of London St. in that area. Subdivision No. 20 - All resident on Askin Avenue and California Avenue, between London Street and Wyandotte Street, including those residing on London Street between the Alley east of Askin and Alley west of California Avenue.

PROVINCE OF ONTARIO

(10)

104. DISTRICT OF ESSEX WEST

Enumeration _____Area

77 Subdivision No. 21 - All resident on south side of Randolph Street between Wyandotte Street and Craig Street and west of alley between Rankin and Randolph Avenue and including those on Craig Street to alley east of California Avenue. Subdivision No. 22 - All resident on California Ave. from Wyandotte St. to the Tecumseh Road including those on the Tecumseh Road. Subdivision No. 23 - All resident on Sunset Avenue, Patricia Road, and east side of Huron Line, between London Street and Essex Terminal Railway.

78 Essex County Sanitorium - Sandwich



- 1. Blake Twp. 2, 6-9
- 2. Twps. of Crooks, Pardee, Devon & Hartington
- 3. Twps. of Strange & Lismore
- 4. Twps. of Lybster & Fraleigh Nolalu Village
- 5. Twp. of Cillies, Hymers Village
- 6. Twps. of Pearson & Scoble 1 MEST SABIE
- 7. Neebing Twp.
- 8. Raipoonge Twp., Rosslyn Village, Stanley
 - 9. Paipoonge Twp.
 - 10. Marks Twp.
 - 11. O'Connor Twp.
 - 12. Conmee Twp.
- 13. Oliver Twp. Murillo Village, Intola, Baird (4, 15, 9, 11, 12 1446
- 14. Oliver Twp., Kakabeka Falls Village
- 15. Forbes & Dawson Road Twps., Flett, Finmapk, Ellis, Sunshine
- 16. Unorganized Terr., Kashabowie Village, Shabaqua Village, Shebanowan Village, Keego, Quetico, Rossmere Village, Kabaigon Village, Postans Village, Mabella Village, Glenwater Village, Huronian Village
- 17. Unorganized Terr., Goldie Twp., Buda, Raith Village, Niblock, Upsala, Savanne Village, Argon, Stetu, Gall, Call, Mota, Mpsala
- 18. Unorganized Terr., Kawene, Flanders, Calm Lake, Laseine, Iron Spur, Hematite, Big Falls, Banning, Elizabeth, Abiwin, Atikokan
- 19. Unorganized Terr., Town of Ignace, Gull River, Villages of English River, Bigsby, Raleigh, Tache, Woonga, Bonheur, Osaquan, Butler, Martin, Indian Lake, & Irish Lake
- 20. to 41. Fort William City, Wards 1-4
- 42. Industrial Farm
- 43. Lac des Mille, Lacs Indian Reserve
- 44. Lac La Croix Indian Reserve
- 45. Fort William Indian Reserve

PROVINCE OF ONTARIO

105. DISTRICT OF FORT WILLIAM

Enumeration	į
Area	

BLAKE TOWNSHIP

1 Comprising the township of Blake, the islands in the Federal Electoral District but exclusive of Indian Reserves.

CROCAS PARDEE, DEVON AND HARTINGTON TOWNSHIPS

- 2 Comprising the townships of Crooks, Pardee, Devon and Hartington.
- 5 Comprising the townships of Strange and Lismore and also all that territory in the Federal Electoral District of Fort William bounded as follows: On the north by a straight line drawn west from the northwest corner of the township of Strange to the boundary of the Territorial District of Thunder Bay; on the west by the boundary of the Territorial District of Thunder Bay; on the south by the boundary of said Federal Electoral District of Fort milliam.

LYBSTER AND FRALEIGH TOWNSHIPS

4 Comprising the townships of Lybster and Fraleigh.

GILLIES TOWNSHIP

5 Comprising the township of Gillies.

PEARSON AND SCOBLE TOWNSHIPS

6 Comprising Pearson and Scoble counchips.

NEEBING TOWNSHIP

7 Comprising, Neebing township, exclusive of Indian Reserves.

PAIPOONGE TOWNSHIP

- 8 Comprising all that portion of Paipoonge township lying north of the Kaministikwia River.
- 9 Comprising all that portion of Paipoonge township lying south of the Kaministikwia liver.

MARKS TOWNSHIP

10 Comprising the township of Marks.

O'CONNOR TOWNSHIP

11 Comprising the township of O'Connor:

PROVINCE OF ONTARIO

(2)

105. DISTRICT OF FORT WILLIAM

Enumeration Area

CONMEE TOWNSHIP

12 Comprising the township of Conmee.

OLIVER TOWNSHIP

- 13 Comprising all that portion of Oliver township lying east of a line drawn between lots 8 and 9 on the south boundary and running due north to the north boundary of the township.
- 14 Comprising all that portion of Oliver township lying west of a line drawn between lots 8 and 9 on the south boundary and running due north to the north boundary of the township.

FORBES AND DAWSON ROAD TOWNSHIPS

15 Comprising that territory in the Federal Electoral District of Fort William bounded as follows: On the north and east by the boundaries of the Federal Electoral District of Fort William; on the west by the western boundary of the Township of Forbes and by a line drawn due south from the southwest corner of the township of Forbes to the northwest corner of the township of Conmee; on the south by the northern boundary of the township of Conmee.

UNORGANIZED

- 16 Comprising all that territory in the Federal Electoral District of Fort William bounded as follows: On the north by a line drawn 15 miles north of the Canadian National Railway and running parallel to said railway from the western boundary line of the Torritorial District of Thunder Bay to the western boundary line of the township of Goldie, thence by the Canadian National Mailway and including all points on said railway; on the east by the west boundaries of the townships of Conmee and Marks; on the south by the Northern Boundary of the township of Strange continued by a line drawn due west from the northwest corner of the township of Strange to the western boundary of the Territorial District of Thunder Bay; on the west by the boundary of the Territorial District of Thunder Bay.
- 17 Comprising all that territory in the Federal Electoral District of Fort William bounded as follows: On the North by the boundary of the Federal Electoral District; on the east by the boundary of said Federal Electoral District and the west boundary of Forbes township and a line drawn south from the southwest corner of the township of Forbes to the northwest cerner of the township of Connec; on the west by the boundary of Thunder Bay Territorial District and on the south by a line drawn 15 miles north of the C.N.R. and running parallel to the said railway from the western boundary line of the Territorial District of Thunder Bay to the western boundary line of the township of Goldie, thence by the CaN.R. but not including points on said railway.

PROVINCE OF ONTARIO

(3)

105. DISTRICT OF FORT WILLIAM

Enumeration Area

- 18 Comprising all that territory in the Federal Electoral District of Fort William bounded as follows: On the north and east by the boundaries of the Territorial District of Rainy River; on the west and south by the boundaries of the Federal Electoral District of Fort William.
- 19 Comprising all that territory in the Federal Electoral District of Fort William bounded as follows: On the north and west by the boundaries of the Federal Electoral District of Fort William on the south and east by the boundaries of the Territorial District of Kenora.

CITY OF FORT WILLIAM (Ward No. 1)

- 20-4/ Polling Division No. 1 Shall consist of that portion of Ward Number
 7 One of the said City, described as follows: Bounded on the North by
 William St., on the east by Thunder Bay, on the South by the Kaministiquia River and Dease St. produced to the Kam. River, on the West by the Main line of the C.P.R. the lane at the rear of lot 48, plan 54, Christie St., and the line between Concession I and K, so as to include Part of Lot 1, Concession H and lot 17 to 20 in Concession K, together with water lots in front. Polling Division No. 2 Shall consist of that portion of Ward No. 1, described as follows: Bounded on the north by William Street, on the East by the east boundary of Lot 1, Concession 1, Newbing Additional; on the South by Christie St., and the lane at the rear of Lot 48, Plan 54; on the West by the main line of the C.P.R.
- 21 Polling Division No. 3 Shall consist of that portion of Ward Number One bounded as follows: On the North by William Street; on the East by the main line of the C.P.R.; on the south by Pacific Ave.; on the West by Prince Arthur Boulevard. Polling Division No. 4 - Shall consist of that portion of Ward No. One, described as follows: Bounded on the North by Pacific Avenue; on the East by the main line of the C.P.R.; on the South by Ogden Street; on the West by Prince Arthur Boulevard.
- Polling Division No. 5 Shall consist of that portion of Ward Number One, described as follows: Bounded on the North by Ogden St.; on the East by the main line of the C.P.R.; on the South by Finlayson St.; on the West by Prince Arthur Boulevard. Polling Division No. 6 -Shall consist of that portion of Ward Number One, described as follows: Bounded on the North by Finlayson St.; on the East by the main line of the C.P.R.; on the south by Dease St.; on the West by Prince Arthur Boulevard.
- 23 Polling Division No. 7 Shall consist of that portion of Ward Number One, described as follows: Bounded on the North by the Neching River; on the East by Prince Arthur Boulevard; on the South by Dease Street; on the West by Brodie St.

PROVINCE OF ONTARIO

105. DISTRICT OF FORT WILLIAM

Enumeration Area

- 24 Polling Division No. 8 Shall consist of that portion of Ward Number One, described as follows: Bounded on the North by the **Babbing** River; on the East by Brodie St.; on the South by Dease St.; on the Nest by Vickers St.
- 25 Polling Division No. 9 Shall consist of that portion of Ward Number One, described as follows: Bounded on the North by William St.; on the East by Prince Arthur Boulevard; on the south by the Neebling River; on the West by Vickers Street. Folling Division No. 10 Shall consist of that portion of Ward One, described as follows: Bounded on the North by William St.; on the East by Vickers St.; on the South by Dease St.; on the West by the City Limits.
- 26 Polling Division No. 11 Shall consist of that portion of Ward Number Two, described as follows: Bounded on the North by Dease Street, and Dease St. produced to the Kaministiquia River; on the East by the Kaministiquia River; on the South by Leith Street, and Leith produced to the Kaministiquia River; on the West by the East Limit of the McVicar Addition, Plan 62, and McKenzie Street. Polling Division No. 12 - Shall consist of that portion of Ward Two, described as follows: Bounded on the North by Dease Street; on the East by McKenzie Street and the east limit of McVicar Addition; on the South by Leith Street; and on the West by May Street.
- 27 Polling Division No. 13 Shall consist of that portion of Ward Number Two, described as follows: Bounded on the North by Leith Street and Leith St. produced to the Kaministiquia River; on the East by the Kaministiquia River; on the South by Arthur Street, and Arthur Street produced to the Kaministiquia River; on the West by May Street.
- 28 Polling Division No. 14 ~ Shall consist of that portion of Ward Number Two, described as follows: Bounded on the North by Dease St.; on the East by May St.; on the South by Myles St.; on the West by Vickers Street.
- Polling Division No. 15 Shall consist of that portion of Ward Number Two, described as follows: Bounded on the North by Myles Street; on the East by May Street; on the South by Arthur Street; on the West by Syndicate Ave. Polling Division No. 16 - Shall consist of that portion of Ward Number Two, described as follows: Bounded on the North by Myles Street; on the East by Syndicate Avenue; on the South by Arthur Street; on the West by Vickers Street.
- 30 Polling Division No. 17 Shall consist of that portion of Ward Number Two, described as follows: Bounded on the North by Dease Street; on the East by Vickers Street; on the South by Myles Street; on the West by Marks Street. Polling Division No. 18 - Shall consist of that portion of Ward Number Two, described as follows: Bounded on the North by Dease St.; on the East by Marks Street; on the South by Myles Street; on the West by Franklin Street.

(4)

٩

*

· ·

_ _

PROVINCE OF ONTARIO

105. DISTRICT OF FORT WILLIAM

Enur	eration Area	
	31	Polling Division No. 19 - Shall consist of that portion of Ward Number Two described as follows: Bounded on the North by Myles Street; on the East by Vickers Street; on the South by Arthur Street; on the West by Marks Street. Polling Division No. 20 - Shall consist of that portion of Ward Number Two, described as follows: Bounded on the North by Myles Street; on the East by Marks Street; on the South by Arthur Street; on the West by Franklin St.
ORPHANACE	32	Polling Division No. 21 - Shall consist of that portion of Ward Number Two, described as follows: Bounded on the North by Dease St.; on the East by Franklin Street; on the South by Arthur Street; on the West by Brunswick Ave. Polling Division No. 22 - Shall consist of that portion of Ward Number Two described as follows: Bounded on the North by Dease Street, and Dease St. produced to the City Limits; on the East by Brunswick Ave.; on the South by Arthur Street produced to the City Limits; on the West by the City Limits.
JOSENH'S OI	33	Polling Division No. 23 - Shall consist of that portion of the said Ward No.; Three described as follows: Bounded on the North by Arthur Street, and Arthur Street produced to the Kaministiquia River; on the East by the Kaministiquia River; on the South by Vickers Street produced to the Kaministiquia River; on the West by Vickers Street and also including the whole of Island Number One.
ST.	34	Polling Division No. 24 - Shall consist of that portion of the said Ward Number Three, described as follows: Bounded on the North by Arthur St.; on the East by Vickers Street; on the South by Isabella Street; on the West by Franklin Street.
	35	Polling Division No. 25 - Shall consist of that portion of the said Ward Number Three, described as follows: Bounded on the North by Isabella Street; on the East by Vickers Street; on the South by Walsh Street; on the West by Franklin St. Polling Division No. 26 - Shall consist of that portion of the said Ward Number Three, described as follows: Bounded on the North by Arthur Street; on the East by Franklin Street; on the South by Walsh Street; on the West by the Main Line of the Canadian National Railways.
	36	Polling Division No. 27 - Shall consist of that portion of the said Ward No. Three, described as follows: Bounded on the North by Walsh Street; on the East by Vickers Street; and Vickers Street produced to the Kaministiquia River; on the South by the Kaministiquia River, Empire Avenue and Empire Ave. produced to the Kaministiquia River; on the West by the main line of the C.N.R. Polling Division No. 28 - Shall consist of that portion of the said Ward No. Three, described as follows: Bound on the North by Arthur St.; on the East by the Main Line of the C.N.R.; on the South by Ampire Avenue and Empire Ave. produced to the City Limits; on the West by the City Limits.

. -

PROVINCE OF ONTARIO

(6)

105. DISTRICT OF FORT WILLIAM

Enumeration Area

- 37 Polling Division No. 29 Shall consist of that portion of the said Ward No. Four described as follows: Bounded on the North by Empire Ave., and Empire Avenue produced to the Kaministiquia River; on the East by the Kaministiquia River; on the South by Brock St.; on the West by Sprague St.; and including the whole of Island Number Two. Polling Division No. 30 - Shall consist of that portion of the said Ward Number Four, described as follows: Bounded on the North by Brock St.; on the East by the Kaministiquia River; on the South by the Kaministiquia River; on the West by Sprague Street produced to the Kaministiquia River.
- 38 Polling Division No. 31 Shall consist of that portion of the said Ward No. Four, described as follows: Bounded on the North by Empire Avenue; on the East by Sprague St., and Sprague St. produced to the Kaministiquia River; on the West by Tarbutt Street, and Tarbutt Street produced to the Kaministiquia River. Polling Division No. 32 - Shall consist of that portion of the said Ward No. Four described as follows: Bounded on the North by Empire Avenue; on the East by Tarbutt Street; on the South by Brock Street; on the West by Edward Street. Polling Division No. 33 -Shall consist of that portion of the said Ward No. Four, described as follows: Bounded on the North by Brock Street; on the East by Tarbutt Street; on the South by the Kaministiquia River; on the West by Ford Street, and Ford Street produced to the Kaministiquia River.
- 39 Polling Division No. 34 Shall consist of that portion of the said Ward No. Four described as follows: Bounded on the North by Brock St.; on the East by Ford Street, and Ford Street produced to the Kaministiquia River; on the South by the Kaministiquia River; on the West by Edward St., and Edward St. produced to the Kaministiquia River. Polling Division No. 35 - Shall consist of that portion of the said Ward Number Four described as follows: Bounded on the North by Empire Avenue; on the East by Edward Street; on the South by Brock Street; on the West by James St.
- 40 Polling Division No. 36 Shall consist of that portion of the said Ward No. Four described as follows: Bounded on the North by Brock St; on the East by Edward Street, and Edward St. produced to the Kaministiquia River; on the South by the Kaministiquia River; on the west by the East Limit of the Blackwood Addition, and the said limit produced to the Kaministiquia River. Polling Division No. 37 - Shall consist of that portion of the said Ward No. Four, and described as follows: Bounded on the North by Brock St; on the East by the East Limit of the Blackwood Addition, and the said limit produced to the Kaministiquia River; on the South by the Kaministiquia River; on the West by James Street.

PROVINCE OF ONTARIO

(7)

105. DISTRICT OF FORT WILLIAM

Enumeration
Area

- 41 Polling Division No. 38 - Shall consist of that portion of the said Ward No. Four described as follows: Bounded on the North by Empire Avenue; on the East by James Street; on the South by the main line of the Canadian Pacific Company; on the West by Mountain Avenue. Polling Division No. 39 - Shall consist of that portion of the said Ward Number Four, described as follows: Bounded on the North by Empire Avenue; on the East by Mountain Avenue; on the South by the Main Line of the Canadian Pacific Company; on the West by Neebland Avenue. (City Limits). Polling Division No. 40 - Shall consist of that portion of the said Ward Number Four. described as follows: (a) Bounded on the North by the main line of the Canadian Pacific Company; on the East by James St., and the production of James Street to the Kaministiquia River; on the South by the Kaministiquia River; on the West by the City Limits. (b) The tract of land known as the Grand Trunk Pacific Railway Terminals of the Indian Reserve as set forth in 5 Edward VII. Chapter 48.
- 42 Industrial Farm
- 43 Indian Reserve. Lac des Mille Lacs Indian Reserve.
- 44 Lac La Croix Indian Reserve.
- 45 Fort William Indian Reserve.

PROVINCE OF ONTARIO

106. DISTRICT OF FRONTENAC - ADDINGTON

Enumeration Area

BARRIE TOWNSHIP

1,// 23-25Comprising all of the Township of Barrie.

BEDFORD TOWNSHIP

- Polling Sub-division No. 1 Comprising lot 1 in the 4th Con. lots 1 and 2 and 11 to 26 inclusive in the 5th Con. lots 1 to 28 inclusive in the 6th con; and lots 1 to 28 in the 7th Con; lots 9 to 34 inclusive in the 8th, 9th, and 10th Con; lots 12 to 29 in Con. 11; Lots 12 to 26 in Con, 12; lots 17 to 21 in Con. 13. Polling Subdivision No. 3 - Comprising Lots 1 to 8, inclusive in 8th, 9th and 10th Concessions; Lots 1 to 11 inclusive in the 11th and 12th Concessions; Lots 1 to 16 inclusive in Concessions 13, 14, 15, 16, 17 and 18.
- 3 Polling Sub-division No. 2 Comprising the 1st, 2d, 3d, and 6th Concessions, from Lot 20 inclusive to the boundary line of Oso, and East of Crow Lake, Polling Sub-division No. 4 - Comprising Concessions 1, 2 and 3 from Lot 1 to 20 inclusive, Concession 4, Lot 2 to 20 inclusive. Concession 5, from Lot 8 to 10 inclusive.

CAMDEN TOWNSHIP

- 4-9 Polling Sub-division No. 1. Comprising the first two Concessions from Western boundary of lot 12 inclusive, and South half Third Concession Western boundary to lot 12 inclusive. Polling Sub-division No. 9 - Comprising third, Fourth, Fifth and Sixth Concessions from Western boundary to lot 16, inclusive.
- 5 Polling Sub-division No. 2 Comprising the First Concession Lots 21 to 34 inclusive, and South half Second Concession Lots 21 to 34 inclusive. Polling Sub division No. 10 - Comprising the north half of Second Concession, Lots 21 to 33 inclusive, and Third Concession lots 17 to 36 inclusive, and Fourth Concession lots 17 to 33 inclusive.
- 6 Polling Sub-division No. 3 Comprising First Concession, Lot 35 to Lot 44 inclusive, and Second Concession, Lot 35 to 43 inclusive. Polling Sub-division No. 4 - Comprising First Concession, Lot 45 to Eastern boundary, and Second Concession, Lot 44 to Eastern boundary, also south half Third Concession, Lot 38 to Eastern boundary.
- 7 Polling Sub-division No. 5 Comprising north half of Third Concese: sion, Lot 37 to Eastern boundary, Fourth Concession, Lot 34 to Eastern boundary, Fifth Concession, Lot 33 to Eastern boundary and Sixth Concession, Lot 41 to Eastern boundary.

PROVINCE OF ONTARIO

(2)

106 DISTRICT OF FRONTENAC - ADDINGTON

Enumeration

Area

- 8 Polling Sub-division No. 6 Comprising 7th, 8th and 9th Concessions, Lot 38 to Eastern boundary. Polling Sub-division No. 7 - Comprising 7th Concession, lots 31 to 37 inclusive and 8th and 9th Concessions Lots 25 to 37 inclusive.
- 9 Polling Sub-division No. 8 Comprising the 7th, 8th and 9th Concessions, from Western boundary to lot 24, inclusive. Polling Sub-division No. 11 - Comprising the Fifth Concession, Lot 17 to 32 inclusive, and Sixth Concession, Lot 17 to 40, inclusive, and 7th Concessions, Lot 25 to 30 inclusive.

CLARENDON AND MILLER TOWNSHIPS

10 Polling Sub-divisions No. 1, 2 and 3 - Comprising all of the townships of Clarendon and Miller.

DENBIGH, ABINGER AND ASHBY TOWNSHIPS

11,25 Polling Sub-division No. 1 - Comprising the Township of Denbigh except that part of the First, Second and Third Concessions lying East of the Addington Road, and that part of the Fourth and Fifth Concessions lying East of the side line between lots Nos. 10 and 11; (2) That part of the Township of Abinger situated on and lying west of the Addington Road, and (3) the Township of Ashby. Polling Sub-division No. 2 - Comprising (1) that part of the First Second and Third Concessions of the Township of Denbigh, lying east of the Addington Road, and that part of the Fourth and Fifth Concessions lying East of the side line between lots Nos. 10 and 11 of the Township of Denbigh; (2) the whole of the Township of Abinger except those lots situated on and West of the Addington Road.

ERNESTTOWN TOWNSHIP

- 12-/7 Polling Sub-division No. 1 Comprising all the First Concession from boundary to boundary.
- 13 Polling Sub-division No. 2 and 2A Comprising the West halves of the Second, Third and Fourth Concessions from Lot 1 to 21, inclusive.
- 14 Polling Sub-division No. 3 Comprising the Second, Third and Fourth Concessions from Lot 20 in Third to 33 in Fourth.
- 15 Polling Sub-division No. 4 Comprising the West halves of the Fifth, Sixth and Seventh Concessions, from Lot 1 to 21, inclusive, together with the gore lying in rear thereof.



PROVINCE OF ONTARIO

(3)

106. DISTRICT OF FRONTENAC - ADDINGTON

Enumeration

Area

- 16 Polling Sub-division No. 5 and 5A ~ Composed of the East halves of the Fifth, Sixth and Seventh Concessions, from Lot 22, inclusive, to the Eastern boundary, (except that part of the Fifth Concession lying south of Mud Lake) and to include that part of the gore lying the rear thereof.
- 17 Polling Sub-division No. 6 Composed of the East halves of the Second, Third and Fourth Concessions, from Lot 22 to the Eastern Boundary, inclusive, also that portion of the Fifth Concession lying south of Mud Lake.

HINCHINBROOKE TOWNSHIP

- 18-2/ Polling Sub-division No. 1 Comprising the first four Concessions going North to the side line between Lots 15 and 16, also Lots 1, 2, 3 and 4 in Concessions 5 and 6.
- 19 Polling Sub-division No. 2 Comprising all that part of the Township north of the side line between Lots No. 15 and 16 as far west as the line between the 6th and 7th Concessions.
- 20 Polling Sub-division No. 3 Comprising the Ninth Concession from Lots 1 to 15 inclusive, and all west and north of side line between Lots 15 and 16 except Lots 13 and 14 in the 14th Concession. Polling Sub-division No. 4 - Comprising Lots 5 to 15, inclusive, in the 5th Concession, and Lots from 1 to 15 in the 6th, 7th and 8th Concessions, inclusive.
- 21 Polling Sub-division No. 5 Comprising all that part of the Township north of the side line between Lots 15 and 16 as far east as the line between the 6th and 7th Concessions and also Lots 13 and 14 in the 14th Concession.

HOWE ISLAND TOWNSHIP

22 Folling Sub-division No. 1 - Comprising the whole Township.

KALADAR

- 23, / Polling Sub-division No. 1 Comprising the lst, 2d, 3d, 4th, 5th and 6th Concessions of Kaladar.
- 24 Polling Sub-division No. 3 Comprising the 7th, 8th, 9th, 10th and 11th Concessions of the Township of Kaladar.

ANGLESEA AND EFFINGHAM

25, // Comprising the Townships of Anglesea and Effingham.

PROVINCE OF ONTARIO

(4)

106. DISTRICT OF FRONTENAC - ADDINGTON

Enumeration Area

KENNEBEC TOWNSHIP

- 26 Polling Sub-division No. 1 and 1A Comprising all the lands, bounded on the North by the side line, between lots 18 and 19, in the 5th Con; 19 and 20 in the 6th Con., 19 and 20 in the 7th Con., 19 and 20 in the 8th Con., 19 and 20 in the 9th Con., 20 and 21 in the 10th Con., 20 and 21 in the 11th Con., on the East side by the boundary line of Olden, on the South by the Boundary line of Sheffield and Hinchinbrooke, on the West by the Concession line between the **Ath** and 5th Concession running North to the South Corner of Lot 19 in the 5th Concession at Cross Lake.
- 27 Polling Sub-division No. 2 Comprising all that part of the Township lying and being North of side line between lots 17 and 18, in the 1st Con., 17 and 18 in 2d Con., 17 and 18 in 3d Con., 17 and 18 in 4th Con., thence north of Boundary line of Polling Sub-division No. 1. to the East side of the Township. Polling Sub-division No. 3 - Containing the remaining part of the Township.

KINGSTON TOWNSHIP

28-33 Polling Sub-division No. 1 - Comprising the whole of the First and Second Concessions, except that part of the Second Concession attached to Polling Curver - 121/1-30 Sub-division No 2. - by By-law No. 78 and that part of Second Concession attached to Polling Sub-division No. 2 by By-law 273 and that part of First and Second Concessions detached by By-law 140 passed Oct. 8th, 1923.

- 29 Polling Sub-division No. 2 and 2A Comprising the Third and Fourth Concession excepting the parts detached by By-law 528, 78, 137 and 140, together with part of Polling Sub-division Nos. 1 and 4, annexed by By-law No. 237.
- 30 Polling Sub-division No. 3 Comprising all of the Fifth, Sixth and Seventh Concessions between the C.P.R. east to the Perth Road. Polling Sub-division No. 4 - To consist of the First, Second and the front of the Fifth from the Western boundary of the Township of Kingston, Lot 8 in the Fifth Concession.
- 31 Polling Sub-division No. 5 Comprising part of the Second, Third and Fourth Concessions east of the Perth Road to a point of junction with the C.P.R. thence east of the C.P.R. to the City Limits. Polling Sub-division No. 10 - Comprising all of the Fifth and Sixth Concessions east of the Perth Road to the Rideau.

PROVINCE OF ONTARIO

(5)

106. DISTRICT OF FRONTENAC - ADDINGTON

Enumeration Area

- 32 Polling Sub-division No. 6 Embracing the Fifth Concession from the Western boundary to Lot 9, the Sixth Concession from Lot 8 west and the Seventh Concession from the south part of 5 west to the limits of Poll 8. Polling Sub-division No. 7 - Embracing parts of Concessions 4, 5, 6 and 7 as follows: From part of Lots 6, 7 and 8 W. Concession 7, part of Lot 5, Concession 7. From part of Lot 7 W.A. Concession 6 to Lots 7 and 8, Concession 6, from Lot 7 W.A. Concession 5 to Lots 8 and 9, Concession 5, and from Lot 4, Concession 4 to Lots 8 and 9, Concession 5, and from Lot 4, Concession 4 to Lots 8 and 9, Concession 5, and from Lot 4, Concession 4 to Lots 8 and 9, Concession 5, and from Lot 4, Concession 4 to Lots 8 and 9, Concession 5, and from Lot 4, Concession 4 to Lots 8 and 9, Concession 5, and from Lot 4, Concession 4 to Lots 8 and 9, Concession 4. Polling Sub-division No. 8 - Comprising that part of the Sixth and Seventh Concessions separated from the Township of Kingston by Mud Lake and Mud Creek.
- 33 Polling Sub-division No. 9 Comprising that part of Concession 1 and 2 and starting at a point that being the junction of C.P.H. and City limits west to Perth Road, south along Perth Road to Concession Street, thence westerly along Concession Street to west City Limits on the Bath Road, thence south along City Limits to boundary of Portsmouth, west to Prison Road and along Prison Road north to Bath Road, thence east along Bath Road to Prison Farm, thence directly north through Concession 2 to the north boundary of Said Concession 2, thence east to the C.P.R., and then south along C.P.R. to point of starting.

LOUGHBORO TOWNSHIP

- 34-37 Polling Sub-division No. 1 and 1A Comprising the parts of the 1st, 2d, 3d and 4th and 5th Concessions lying west of a line commencing in front of said 1st Concession between Lots 6 and 7, thence along said line to the rear of the 5th Concession, save and except those lots included in Polling Sub-division No. 6.
- Polling Sub-division No. 2 Comprising parts of this Township lying west of a line commencing in front of the 5th Concession, except Lots 1 to 7 in the 11th, 12th and 13th Concessions and Lots 1 to 14 in the 14th Concession inclusive, on a line between Lots 8 and 9, thence northeasterly through Sloats Lake, Eel Lake, to the line between Lots 10 and 11, in front of the 9th Concession, thence north along said line to the front of the 13th Concession, thence east to the line between Lots 14 and 15. Polling Sub-division No. 5 - Comprising the following lands: beginning at the Western boundary of the Township in front of the 11th Concession, thence east along the front of said lith Concession to the line between lots 7 and 8, thence north along said line to the front of the 14th Concession, thence east along the front of the said 14th Concession to the line between Lots 14 and 15, thence north along said line to the Bedford boundary.

PROVINCE OF ONTARIO

(6)

106. DISTRICT OF FRONTENAC - ADDINGTON

Environ Area

- 36 Polling Sub-division No. 3 Comprising all those parts of the lst, 2d, 3d and 5th Concessions lying west of a line commencing in front of said 1st Concession between lots 6 and 7, thence along said line to the rear of the 5th Concession, thence northeasterly through Sloat's Lake to the line between Lots 8 and 9 at the rear of the 6th Concession, thence east along the allowance for road in front of the 7th Concession to the boundary line between Loughboro and Storrington, save and except those lots included in Polling Sub-division No. 6. Polling Sub-division No. 6 - Comprising all that part of the 1st, 2d, and 3d Concession, bounded as follows: Commencing at the junction of the Sydenham Road and the Kingston Township Boundary, then running north to the front of the 3d Concession, thence east to the lines between Lots 5 and 6 in the 3d Concession, then north to the rear of said Concession, then east to Loughboro Lake.
- 37 Polling Sub-division No. 4 Comprising all that part of the 7th, 3th, 9th, 10th, 12th, 13th and 14th Concessions lying east of a line commencing in front of the said 7th Concession at a line between Lots 8 and 9, thence northeasterly through Eel Lake to a line between Lots 10 and 11, in front of the 9th Concession, thence north along said line to the 13th Concession, thence east to the line between Lots 14 and 15, thence north to the rear of the Township.

OLDEN TOWNSHIP

38 Polling Sub-division No. 1 - Comprising all of the Township not contained in No. 2 Polling Sub-division No. 2 - Comprising the Lots 1, 2 and 3, Con. No. 2. thence northeasterly along the Babcock Road to Garrett Road and to Eastern Boundary of Township at Lot 11, Con. 11.

OSO TOWNSHIP

- 39 Polling Sub-division No. 1 and 1A Comprising School Sections No. 3, No. 4 and part of No. 2. Polling Sub-division No. 3 - Comprising School Sections No. 1, No. 5, No. 9, No. 10 and part of No. 2.
- 40 Polling Sub-Division No. 2 Comprising School Sections Nos. 6, 8 and 11. Polling Sub-division No. 4 - Comprising School Section No. 7.

PALMERSTON, NORTH AND SOUTH CANONTO

41,42 Polling Sub-division No. 1 - Comprising from Lots 1 to 14 in Concessions 1 to 11, all inclusive in the Township of Palmerston. Polling Sub-division No. 2.- Comprising all lots in the Township of Palmerston, Con. 7 to 11, Lots 15 to 29, inclusive, also lots 15 to 26, Con. 6, Palmerston, all inclusive.

PROVINCE OF ONTARIO

(7)

106. DISTRICT OF FRONTENAC - ADDINGTON

Enumeration

Area

42 Polling Sub-division No. 3 - Comprising lots 15 to 32, Concessions 1 to 5, all inclusive, and lots 27 to 32, Concession 6, all inclusive, in Township of Palmerston. Polling Sub-division No. 4 - Comprising all North and South Canonto and lots 30 to 32, Con. 7, to 11, all inclusive in the Township of Palmerston.

PITTSBURGH TOWNSHIP

- 43-47 Polling Sub-division No. 1 and 1A Comprising that part of the first Concession from Lots 1 to 12, both inclusive, and the whole of the Western Addition, except Lots 37, 38, 39, 40 and 41.
- 44 Polling Sub-division No. 2 Comprising that part of the Second Concession from Lots 1 to 12, both inclusive, and from Lots 1 to 12, both inclusive, in the 3d Concession, and Lots 37, 38, 39, 40 and 41 in the W.A. and part of Dot D in the W.A. and from Lots 1 to 5 in the 4th Concession, both inclusive, and the Isle of Man.
- 45 Polling Sub-division No. 3 Comprising that part of the 1st Concession from Lots 13 to 29, both inclusive, and from Lots 13 to 34 in the 2d Concession, both inclusive, and from lots 13 to 38, in the 3d Concession, both inclusive, and from lots 19 to 24 in the 4th Concession, both included.
- 46 Polling Sub-division No. 4 Comprising the part of the 4th Concession from Lots 6 to 20, both inclusive, and from Lots 5 to 20 in the 5th Concession, both inclusive, and from lots 14 to 24 in the 6th Concession, both inclusive, and from Lots 20 to 24 in the 7th Concession, both inclusive Polling Sub-division No. 5 - Comprising that part of the 4th Concession from Lots 21 to 38, both inclusive, and from Lots 21 to 38 in the 5th and 25 to 38 in the 6th Concession.
- 47 Polling Sub-division No. 6 Comprising that part of the 7th Concession from Lots 25 to 38, both inclusive, and the whole of the 8th, 9th, 10th and 11th Concessions, and the north half of the 6th Concession, from Lots 25 to 38, inclusive.

PORTLAND TOWNSHIP

48-57 Polling Sub-division No. 1 - Comprising the 1st, 2d, and 3d Concessions and that part of No. 4 lying south of Mud Creek. Polling Sub-division No. 2 and 2A - Comprising the Fourth Concession from lots 1 to 11, both inclusive, excepting those parts of lots lying south of Mud Creek, the Fifth Concession from Lots 1 to 15, both inclusive, and the south half of the Sixth Concession from Lots 1 to 10, both inclusive.

PROVINCE OF ONTARIO

(8)

106. DISTRICT OF FRONTENAC - ADDINGTON

Enumeration ____Area

- 49 Polling Sub-division No. 3 Comprising the north half of the Sixth Concession from Lots 1 to 10, both inclusive; the Seventh and Eighth Concessions from Lots 1 to 11, both inclusive; the Ninth and Tenth Concessions from Lots 1 to 7, both inclusive; Lots 1 and 2 in the 11th Concession, and Lot 1 in the 12th Concession. Polling Sub-division No. 4 Comprising the 4th, 7th and 8th Concessions from Lot 12 inclusive to the Western boundary and the Fifth Concession from Lot 16 inclusive to the Western boundary, and the Sixth Concession from Lot 11 inclusive to the Western boundary.
- 50 Polling Sub-divisions No. 5 and 5A Comprising the Ninth and Tenth Concessions from Lots 8 to 14, inclusive; the Eleventh from Lots 3 to 14, both inclusive., the Twelfth from Lots 2 to 14, both inclusive, the Thirteenth Concession from Lots 1 to 14, and the Fourteenth from Lots 1 to 17, both inclusive.
- 51 Polling Sub-division No. 6 Comprising the Ninth, Tenth, Eleventh, Twelfth and Thirteenth Concessions from Lot 15, inclusive, to the Western boundary and to the Fourteenth Concession from Lot 18 inclusive, to the Western boundary.

SHEFFIELD TOWNSHIP

- 52-54 Polling Sub-division No. 1 Comprising all the First, Second, and Third Concessions; the west half of Lot 7 in the Fourth Concession, and all of the Township north of the south shore of Beaver Lake west of Indian Point and Salmon River and Long Lake.
- 53 Polling Sub-divisions Nos. 2 and 2A Comprising Lots 1 to 6, and the east half of Lot 7 in Fourth Concession; all of 5th and 6th Concession south of Beaver Lake; all of 6th Concession north of Beaver Lake and east of Salmon River; lots 5, 6 and 7 in the 7th Concession, and all of the Village of Tamworth.
- 54 Polling Sub-division Nos. 3 and 3A Comprising lots 1 to 4 and 8 to 15, also 16 east of river, all in 7th Concession, lots 1 to 18 in 8th Concession; lots 1 to 21 in 9th Concession; lots 1 to 22 in 10th Concession; lots 1 to 24 in 11th Concession; lots 1 to 25 in 12th Concession; and lots 21 to 25 in 13th Concession. Polling Sub-division No. 4 Comprising lots 1 to 20, in 13th concession; and all of the 14th, 15th and 16th Concessions of the Township of Sheffield.

STORRINGTON TOWNSHIP

55.≤7 Polling Sub-division No. 1 - Comprising all that part of the Township of Kingston and Loughboro (formerly) now Storrington, west of Collins and Mud Lakes, to the Fifth Concession (formerly Loughboro; following the old boundary line on the east side of said Concessions northward to Loughboro.

PROVINCE OF ONTARIO

(9)

106. DISTRICT OF FRONTENAC - ADDINGTON

Enumeration <u>Area</u>

- 56 Polling Sub-division No. 2 Comprising all that part of the Township of Kingston and Loughboro (formerly) now Storrington, east of Collins and Mud Lakes, and that part of the 5th, 6th, 7th and 8th Concessions (formerly Pittsburgh) now Storrington eastward to the waters of the Rideau Canal.
- 57 Polling Sub-division No. 3 Comprising all of the Ninth, Tenth, Eleventh and Twelfth Concessions, and part of the Thirteenth concession eastward from lot 15, and that part of the Fourteenth and Fifteenth Concessions eastward from Lot 21. Polling Sub-division No. 4 - Comprising all that part of the Township of Storrington that is not included in Divisions 1, 2 and 3.

WOLFE ISLAND TOWNSHIP

- 58-60 Polling Sub-division No. 1 Comprising all that portion of the Township lying west of the line between the Fifth and Sixth Concessions, including Horse Shoe Island, Polling Sub-division No. 6 - Comprising all of Simcoe Island.
- 59 Polling Sub-division Nos. 2 and 2A Comprising that portion of the Township lying in the 6th and 7th Concessions and including Alexandra Poi and Garden Island. Polling Sub-division No. 3 - Comprising all that portion of the Township lying east of the line between the 7th and 8th Concessions South of Canal, including Carpenter's Point; also all that portion of the Township lying west of the line between 11th and 12th Concessions North of the Canal, including Ferguson's Point.
- 60 Polling Sub-division No. 4 Comprising all that portion of the Township lying in the 12th, 13th and 14th Concessions, including "Mud Island." Polling Sub-division No. 5 - Comprising all that portion of Township lying east of the line between the 14th and 15th Concessions.

BATH VILLAGE

61/2-17 Polling Division No. 2 - Consisting of all the Village of Bath.

NEWBURGH VILLAGE

62, 4, 9 Polling Division No. 54 - Comprising all of the Village of Newburgh.

63 PREFERHED CLASS PENITENTIARY. - 121/34 Kingston Pen.

GENSUS 1931

PROVINCE OF ONTARIO

107 DISTRICT OF GLENGARRY

Enumeration Area

Lot 19.

- CHARLOTTENBURG TOWNSHIP Polling Sub-division No. 1 - Comprising Lots in the 4th and 7th 1-7 Concession North River aux Baisin and in the 2d and 3d in range with the 4th and 7th Concession Mast of Lot 19 and that part of the 8th Con. South of River Beaudette and East of Lot 10. Polling Sub-division No. 2 ~ Comprising Lets on the south side 2 or bank of the River aux Reisin, from Lot 14 to the Glen Bridge. the 2d, Concession or Bange, south of the River aux Baisin, Mast of Lot 14; the North side or bank of the River sux Baisin. between Lots 38 and 53; the second Con, North of the River aux Reisin, South of the 4th Concession and West of Lot 9; and the 36 Concession North of the River aux Baisin, South of the 4th and West of Lot No. 7. Polling Sub-division No. 3 - Comprising lots on 1st Concession. 3 Front, East of Lot 3; South of the River aux Baisin, Bast of the Glen. North of the River aux Baisin, Bast of Lot 52, 2d Concession N.R.R., East of Lot 10; and 3rd Concession, N.R.R., Mest of Lot 8. h Polling Sub-division, No. μ - Jomprising the lat Concession, Front, between lots 2 and 19, 2d Concession, Front and Gore,
- 5 Polling Sub-division No. 5 Comprising the 1st concession, Front, West of Lot 15, 2d Concession Front and Gore, West of Lot 19, and 1st, 2d and 3d concessions, Indian lands. - Polling Sub-division No. 6 - Comprising the 4th, 5th and 6th concessions Indian lands; the 2d concession South River aux Reisin and West and South part of Lot 19, Glen.

East of Lot 20 and the Gien except the West and South part of

- 6 Polling Sub-division No. 7 Comprising the 7th and 8th, concessions, Indian Lands, the Island, North and South bank River aux Baisin, West of Centre Road and 7th, concession West of Lot 32.
- 7 Polling Sub-division No. 8 Comprising the 9th and 10th Indian Lands; 7th concession West/18 and Mast of Lot 33, 8th and 9th Ouncessions West of Lot 18, 74. Polling Sub-division No. 9 -Comprising 9th concession Mast of Lot 19, 8th Concession Mast of Lot 19 and West of Lot 9, and that part of the 8th concession Mast of Lot 10 and North of River Beaudette.

PROVINCE OF ONTARIO

107 DISTRICT OF GLENGARRY

Enumeration <u>Area</u>	
8 - 14	KENYON TOWNSHIP Polling Sub-division No. 1 - Comprising the second Concession from lets 1 to 21 inclusive and the South half of the 3d Concession from lots 1 to 12 inclusive and the whole of the 3d concession from lots 13 to 28 inclusive. Polling Sub-division No. 8 - Comprising the North half of the 3d Concession and the South half of the 5th Concession to lot 12 inclusive, and the 4th Concession from lots 1 to 17 inclusive.
9	Polling Sub-division No. 2 - Comprising the 4th Concession from Lot 18 to 32 inclusive and the 5th Concession south half of lot 13 together with West half lot 14 to 33 inclusive, and the 6th Concession.
10	Polling Sub-division No. 5 - Comprising the 7th, 8th and 9th concessions from Lots 1 to 12 inclusive. Polling Sub-division No. 10 - Comprising the North half of the 5th Concession, from lot 1 to east half of lot 14 inclusive.
11	Polling Sub-division No. 3 - Comprising the 7th and 8th Concessions from lots 13 to 31 inclusive and the 9th Concession from Lots 13 to 37 inclusive.
12	Polling Sub-division No. 4 - Comprising the north part of lots 36 and 37 in the 3d Concession. The 4th Concession from lot 33 to 37 inclusive. The 5th Concession from lot 34 to 37 inclusive and the 14th, 15th and 16th Concessions Indian Lands.
13	Polling Sub-division No. 6 - Comprising the 6th Concession from lots 3^4 to 37 inclusive. The 7th and 8th Concessions from lots 32 to 37 inclusive and that portion of the 17th and 18th Concessions Indian Lands outside the incorporated Village of Maxville, and the 19th, 20th, 21st Concessions Indian Lands.
14	Polling Sub-division No. 9 - Comprising the first Concession from lot 1 to lot 24 inclusive. Polling Sub-division No. 7 - Comprising the 1st Concession from lot 25 to 37 inclusive. The 2d Concession from lot 22 to 37 inclusive, and the 3rd Conces- sion from lot 29 to 35, and the south half of lot 36 and 37 inclusive and the 11th, 12th and 13th Concessions of I.L.

••

٠

PROVINCE OF ONTARIO

107 DISTRICT OF GLENGARRY

Enumeration <u>Area</u> 15-20 <i>† 3/</i>	LANCASTER TOWNSHIP Polling Sub-division No. 1 - Comprising the Police Village of South Lancaster and the first Concession lying west of the side- road between lots 24 and 25. Polling Sub-division No. 3 - Comprising the second and third Concessions lying west of side- road between lots 24 and 25 and the fourth Concession West of Lot 17.
16	⁷ Folling Sub-division No. 2 - Comprising the first, second end third Concessions lying east of the side-road between lots 24 and 25.
17	Polling Sub-division No. 4 - Comprising the fifth and sixth Concessions lying west of the side-read between lots 23 and 24.
18	Polling Sub-division No. 5 - Comprising the fourth Concession east of lot 18 and the fifth and sixth Concessions lying east of side-road between lots 23 and 24.
19	Polling Sub-division No. 6 - Comprising the seventh, eighth and ninth Concessions lying west of east side of let number 24,
20	Polling Sub-division No. 7 - Comprising the seventh Concession lying east of side-road between lots 23 and 24, the eighth and ninth Concessions from side-road between lots 23 and 24 to side- road between lots 16 and 17 and all those residing on front of eighth Concession from Lot 17 to Province Line. Polling Sub- division No. 8 - Comprising the Village of Dalhousie Mills, those residing on the rear of the eighth Concession east of sideroad between lots 16 and 17 and the ninth Concession from said side-road east to Province Line.
21-26 27-29	LOCHIEL TOWNSHIP. Polling Sub-division No. 1 - Comprising the lst, 2d and 3d Concessions from eastern boundary of the Township to the west side of lot 1. Polling Sub-division No. 2 - Comprising 1 and 2 Concessions, including the village of Glen Robertson, lots 2 to 17 inclusive and the south half of lots 2 to 16 inclusive, 3d Concession.

22 Polling Sub-division No. 3 - Comprising the north half of lots 2 to 16, 3d Concession inclusive, and the 4th and 5th Concessions from the eastern boundary to the west side of lot 17.

OENSUS 1931

.

PROVINCE OF ONTARIO

107 DISTRICT OF GLENGARRY

Hnumeration	
Area	· LOGHIEL TOWNSHIP (Con.)
23	Polling Sub-division No. 4 - Comprising 5th and 7th Concessions from eastern boundary to the west side of Let 19. Polling Sub-division No. 5 - Comprising 5th and 9th Concessions from Lots on the eastern boundary to the west side lot 17.
5#	Polling Sub-division No. 6 - Comprising 8th and 9th Concessions from lots 18 to 35 inclusive. Polling Sub-division No. 7 - Comprising 6th and 7th Gencessions from lots 20 to 35 inclusive.
25	Polling Sub-division No. 8 - Comprising the 4th and 5th Concessions from lot 18 to 38 inclusive, and the north half of lots 17 to 25, 3d Concession.
జా	Pelling Sub-division No. 9 - Comprising the S. 1-2 Lots 17 to 25 and lots 26 to 38, 3d Concession, inclusive, and the M. 1-2 lets 18 to 35, 2d Concession. Polling Sub-division No. 10 - Comprising 1st Concession from Lets 18 to 38 and S. 1-2 lots 18 to 38, 2d Concession.
27- 29 21-26	ALEXANDRIA TOWN For Polling Sub-division No. 1, St. James' Ward - Comprising the Island, and all that part of the town, south of Dorby Street.
28	For Polling Bub-division No. 2, St. Paul's Word - Comprising that part of the town, north of Derby Street and south of Menyon St.
29	For Polling Sub-division No. 3, St. George's Ward ~ Comprising that part of the town of Kenyon St.
30,8-14	MAXVILLE VILLAGE For Polling Sub-division No. 1 and 2 - Comprising all of the Village of Maxville.
31 +15-20	LANCASTER VILLAGE For Polling Sub-division No. 1 ~ Comprising said Village.

٠

۰.

PROVINCE OF ONTARIO

108 DISTRICT OF GRENVILLE-DUNDAS

Enumeration	
Area	•
الشنا التنابي المرتب المراجل والتقوي مستعور وينتي التنصير	

AUGUSTA TOWNSHIP

- 1-8 Polling Sub-Division No. 1:-Comprising all rosc ortions of the lst and 2nd Concessions lying between the Eastern Limits of said Township and the Eastern side line of Lot No. 19 in each of the said Concessions.
- 2 Polling Sub-Division No. 2:-Comprising all that portions of the 3rd and 4th Concessions lying between the Eastern limit of said Township and the Eastern side of Lot No. 19 in each of the said Concessions.
- Polling Sub-Division No. 3:-Comprising all those portions of the 5th and 6th Concessions lying between the Eastern limit of said Township and the Eastern side of Lot No. 19 in each of the said Concessions. Polling Sub-Division No. 4:=Comprising all those portions of the 7th and 8th Concessions lying between the Eastern limit of said Township and the Eastern side line of Lot No. 24 in each of the said Concessions, excepting the rear half of lots No. 6 to 12, inclusive in the said 8th Concession.
- 4 Polling Sub-Division No. 5:-Comprising all those portions of the 9th and 10th Concessions lying between the Eastern limit of the said Township and the Eastern side line of Lot No. 26 in each of the said Concessions and the rear half of Lots No% 6 to 12 inclusive in the 8th Concession.
- 5 Polling Sub-Division No. 6:-Comprising all those portions of the list Concession lying between the Eastern side line of Lot No. 19 and the Western limit of said Township and all that portion of the 2nd Concession of said Township lying between the Eastern side line of Lot No. 19 and the Eastern side of Lot No. 30.
- 6 Polling Sub-Division No. 7:-Comprising all those portions of the 3rd and 4th Concessions lying between the Western limit of said Township and the Eastern side line of Lot 30 in the 2nd Concession and the Eastern side line of Lot No. 19 in each of the 3rd and 4th Concessions.

7 Polling Sub-Division No. 8:-Comprising all those portions of the 5th and 6th Concessions lying between the Western limit of said Township and the Eastern side line of Lot No. 19 in each of the said Concessions.

PROVINCE OF ONTARIO

108 DISTRICT OF GRENVILLE-DUNDAS

Enumeration
Area

AUGUSTA TOWNSHIP (con.)

8

Polling Sub-Division No. 9:-Comprising all those portions of the 7th and 8th Concessions lying between the Western limit of the said Township and the Eastern side line of Lot No. 24. in each of the said Concessions. Polling Sub-Division No. 10:-Comprising all the lith Concession and all those portions of the 9th and 10th Concessions lying between the Western limit of said Township and the Eastern side line of Lot No. 26 in each of the said Concessions.

EDWARDSBURG TOWNSHIP

- 9-16 Polling Division No. 1:-Comprising those parts of the lst, 2nd and 3rd Concessions of the Front Half of the 4th from the East side of the Township to the Line between Lots 10 and 11, excepting thereout and therefrom those parts of Lots 3, 4, 5, 6, which lie within the limits of the Village of Cardinal.
- 10 Polling Division No. 2:-Comprising those parts of the 1st, 2nd, and 3rd Concessions from the line between Lots 10 and 11 to the line between Lots 27 and 28.
- 11 Polling Division No. 5:-Comprising those parts of the 1st, 2nd and 3rd Concessions from the line between Lots 27 and 28 to the West side of the Township.
- 12 Polling Division No. 4:-Comprising those parts of the 5th Concessions from a line between Lots 29 and 30 to the West side of the Township, and those parts of the 6th and 7th Concessions from a line between Lots 23 and 24 to the West side of the Township, also that part of the 8th Concession from a line between Lots 30 and 21, to the West side of the Township.
- 13 Polling Division No. 5:-Comprising those parts of the 6th and 7th Concessions from a line between Lots 10 and 11 to the line between Lots 23 and 24, and also that part of the 8th Concession from the line between Lots 10 and 11 to a line between Lots 19 and 20.
- 14 Polling Division No. 6:-Comprising those parts of the 4th Concession from a line between Lots 10 and 11 to the west side of the Township, and that part of the 5th Concession from the line between Lots 10 and 11 to the line between Lots 28 and 29.

PROVINCE OF ONTARIO

108 DISTRICT OF GRENVILLE-DUNDAS

Exumeration Area

EDWARDSBURG TOWNSHIP (con.)

- 15
- Polling Division No. 7:-Comprising the rear half of the 4th Concession from the East side of the Township to the line between Lots 10 and 11 and those parts of the 5th, 6th and 7th Concessions from the East side of the Township to the line between Lots 10 and 11.
- 16 Polling Division No. 8:-Comprising those parts of the 8th Concession from a line between Lots 19 and 20 to the line between Lots 30 and 31, and also those parts of the 9th and 10th Concessions from a line between Lots 10 and 11 to the West side of the Township. Comprising parts of the 8th, 9th and 10th Concessions from the East side of the Township to the line between Lots 10 and 11.

MATILDA TOWNSHIP

- 17-23 Polling Sub-Division No. 1:-Comprising the Front Half of the 1st Concession from Lot 20 to East Commons inclusive.
- 18 Polling Sub-Division No. 2:-Comprising the Rear Half of Concession 1 from Lot 24 to East Commons inclusive and all of Concession 2 from Lot 24 to East Commons inclusive.
- 19 Polling Sub-Division No. 3:-Comprising 1st, 2nd and 3rd Concessions from Lot 25 to West Commons inclusive.
- 20 Polling Sub-Division No. 4:-Comprising from East Commons to Lot . 12 in the 3rd, 4th, 5th, 6th Concessions inclusive.
- 21 Polling Sub-Division No. 5:-Comprising Lots 13 to 24 inclusive in the 3rd Concession and to Lot 27^{*} in the 4th Concession and South Half of Lots 13 to 25 inclusive and ell of Lots 26 to 27 inclusive in the 5th Concession.
- 22 Polling Sub-Division No. 6:-Comprising the North Half of Lots 13 to 25 inclusive in Concession 5 and Lots 13 to 27 inclusive in the 6th Concession and Lots 13 to 24 inclusive in the 7th Concession and South Half Lots 25 to 27 inclusive in Concession 7 and Lots 13 to 22 inclusive in Concession 8. Polling Sub-Division No. 8:-Comprising from East Commons to Lots 12 inclusive in the 7th and 8th Concessions.

(3)

PROVINCE OF ONTARIO

108 DISTRICT OF GRENVILLE-DUNDAS

Enumeration Area

MATILDA TOWNSHIP (con.)

23 Polling Sub-Division No. 7:-Comprising from Lot 28 to West Commons inclusive in the 4th, 5th and 6th Concessions, from the Eastern Boundary. Polling Sub-Division No. 9:-Comprising North Half of Lots 25 to 27 inclusive in Concession 7 Lot 28 to West Commons inclusive Concession 7 Lot 23 to West Commons inclusive, Concession 8.

MOUNTAIN TOWNSHIP

- 24-29 Polling Sub-Division No. 1:-Comprising Lots 1 to 13 inclusive in Concessions, 1, 2 and 3.
- 25 Polling Sub-Division No. 2:-Comprising Lots 14 to 24 inclusive in Concessions. 1, 2, 3. and 4.
- 26 Polling Sub-Division No. 3:-Comprising Lots 14 to 24 inclusive in Concessions 5, 6 and 7 and Lots 16 to 24 inclusive in Concession 8.
- 27 Polling Sub-Division No. 4:-Comprising Lots No. 1 to 15 inclusive, in Concessions 8, 9 and 10.
- 28 Polling Sub-Division No. 5:-Comprising Lots 1 to 13 inclusive in the 4th, 5th, 6th and 7th Concessions.
- 29 Polling Sub-Division No. 6:-Comprising Lots 16 to 24 inclusive in the 9th, 10th, 11th and 12th Concessions. Polling Sub-Division No. 7:-Comprising Lots 1 to 15 inclusive in Concessions 11 and 12.

OXFORD TOWNSHIP

- 30-36 Polling Division No. 1:-Comprising Lots No. 1 to 15 inclusive in the 1st Concession; Lots 1 to 10 inclusive in the 2nd and 3rd Concession; Lots No. 1 to 8 inclusive in the 4th Concession.
- 31 Polling Division No. 2:-Comprising Lots 16 to 23 inclusive, in the 1st Concession; Lots 11 to 23, inclusive, in the 2nd Concession; Lots 11 to 22, inclusive, in the 3rd Concession.
- 32 Polling Division No. 3:-Comprising Lots No. 9 to 23, inclusive in the 4th Concession; Lots No. 1 to 23, inclusive in the 5th Concession. The front Half of Lots No. 8 to 20 inclusive, in the 6th Concession; Lots No. 21 to 22, inclusive, in the 6th Concession.

(4)

PROVINCE OF ONTARIO

108 DISTRICT OF GRENVILLE-DUNDAS

Enumeration Area

OXFORD TOWNSHIP (con.)

- 33 Polling Division No. 4:-Comprising Lots 1 to 7, inclusive, in the 6th Concession; the rear half of Lots No. 8, 9 and 10 in the 6th Concession; Lots No. 1 to 10 inclusive, in the 7th, 8th, 9th, 10th and 11th Concessions.
- 34 Polling Division No. 5:-Comprising the rear half of Lots 11 to 20, inclusive, in the 6th Concession; Lots 11 to 20, inclusive, in the 7th, 8th, 9th and 10th Concessions.
- 35 Polling Division No. 6:-Comprising Lots 23 to 30, inclusive, in the 6th Concession; Lots 21 to 30, inclusive, in the 7th, 8th, 9th and 10th Concessions.
- 36 Polling Division No. 7:-Comprising Lots No. 24 to 30, inclusive, in the 1st, 2nd 4th and 5th Concessions; Lots No. 23 to 30, inclusive, in the 3rd Concession.

SOUTH GOWER-TOWNSHIP

- 37 Polling Sub-Division No. 1:-Comprising the 1st, 2nd 3rd and 4th Concessions of South Gower and not including the 2nd and 3rd Concessions of South Gower which were formerly North Gower.
- 38 Polling Sub-Division No. 2:-Comprising the 5th, 6th, 7th, 8th and 9th Concessions of South Gower and also that part of the and and 3rd Concessions of South Gower which were formerly a part of North Gower.

WILLIAMSBURG TOWNSHIP

- 39-4/5 Polling Sub-Division No. 1:-Comprising 1st Concession from East Commons to Lot 23 all inclusive. Polling Sub-Division No. 2:-Comprising 2nd, 3rd and 4th Concessions from East Commons to Lots 11, 11 and 11 respectively all inclusive.
- 40 Polling Sub-Division No. 3:-Comprising 6th, 7th and 8th Concessions from Lots 13, 13 and 13 to Lots 18, 24 and 24 respectively all inclusive.
- 41 Polling Sub-Division No. 7:-Comprising 5th, 6th, 7th and 8th Concessions from East Commons to Lots 9, 12, 12, 12 respectively all inclusive.

PROVINCE OF ONTARIO

108 DISTRICT OF GRENVILLE-DUNDAS

Enumeration Area

WILLIAMSBURG TOWNSHIP (con.)

42 Polling Sub-Division No. 4:-Comprising 4th, 5th, 6th and 7th Concessions from 30, 29, 29 and 29 Respectively all inclusive to West Commons.

- 43 Polling Sub-Division No. 5:-Comprising 2nd and 3rd Concessions from Lot 23 and 23 respectively to the West Commons all inclusive. Polling Sub-Division No. 9:-Comprising 1st Concession Lots 24 to 27 and 33 to 37 and west Commons respectively, all inclusive, but exclusive of the Town of Morrisburg.
- 44 Polling Sub-Division No. 6:-Comprising 4th, 5th, 6th and 7th Concessions from Lots 23, 10 Centre Commons and 25 respectively to Lots 29, 28, 28 and 28 all inclusive. Polling Sub-Division No. 8:-Comprising 8th Concession from Lots 25 to the West Commons respectively all inclusive.
- 45 Polling Sub-Division No. 10:-Comprising 2nd, 3rd and 4th Concessions from Lots 12, 12, 12 to Lots 22, 22, 22 respectively all inclusive.

WINCHESTER TOWNSHIP

- 46-52 Polling Sub-Division No. 1;-Comprising the 1st, 2nd 3rd, 4th Concessions on the South side of the Nation River from Lots 13 to 24 inclusive excepting Lots 17 and 18 in Concession Four.
- 47 Polling Sub-Division No. 2:-Comprising the 2nd and 3rd Concessions from Lot 1 to 12 inclusive except Lot 7 and South half of Lots 5, 6 and 8 in the 2nd Concession. Polling Sub-Division No. 8:-Comprising the 1st Concession from Lot 1 to 12 inclusive and Lot No. 7 and the South Half of Lots 5, 6 and 8 in the 2nd Concession, Winchester Springs.
- 48 Polling Sub-Division No. 3:-Comprising the 4th and 5th Concessions from Lots 1 to 12 inclusive.
- 49 Polling Sub-Division No. 4:-Comprising the 6th, 7th and 8th Concessions from Lots 1 to 12 and from 4 to 12 in the 9th Concession inclusive.
- 50 Polling Sub-Division No. 5:-Comprising the 10th, 11th and 12th Concessions from Lots 1 to 12 inclusive and Lots 1, 2 and 3 in the 9th Concession.

(8)

PROVINCE OF ONTARIO

108 DISTRICT OF GRENVILLE-DUNDAS

Enumeration Area

WINCHESTER TOWNSHIP (con.)

- 51 Polling Sub-Division No. 6:-Comprising the 8th Concession from Lots 13 to 20 inclusive and the 9th, 10th, 11th and 12th Concessions from Lots 13 to 24 inclusive.
- 52 Polling Sub-Division No. 7:-Comprising the 4th, 5th, 6th and 7th Concessions from Lots 13 to 24 inclusive North of the Nation River excepting Lots 17 and 18 in the 4th Concession and Lots 21 to 24 inclusive in the 8th Concession.

WOLFORD TOWNSHIP

- 53 Polling Sub-Division No. 1:-Comprising all the Lots in the Township of Wolford from Lot No. 1 to Lot No. 18 inclusive in Concessions A, B, and 1, 2 and 3. Polling Sub-Division No. 3;-Comprising all the Lots in the Township of Wolford from Lot No. 19 to Lot No. 30 inclusive in Concessions A, B, C, D, E, 1, 2 and 3.
- 54 Polling Sub-Division No. 2:-Comprising all the Lots in the Township of Wolford from Lot No. 1 to Lot No. 14 inclusive in Concessions 4, 5, 6, 7 and 8. Polling Sub-Division No. 4:-Comprising all the Lots in the Township of Wolford from Lot No. 15 to Lot No. 30 inclusive in Concessions 4, 5, 6, 7 and 8.

PRESCOTT TOWN

- Folling Sub-Division No. 1:-Comprising all that part of said
 7-8
 7-8
 7-8
 7-8
 7-8
 7-8
 7-8
 7-8
 7-8
 8
 8
 9
 9
 9
 9
 9
 9
 9
 9
 9
 9
 9
 9
 9
 9
 9
 9
 9
 9
 9
 9
 9
 9
 9
 9
 9
 9
 9
 9
 9
 9
 9
 9
 9
 9
 9
 9
 9
 9
 9
 9
 9
 9
 9
 9
 9
 9
 9
 9
 9
 9
 9
 9
 9
 9
 9
 9
 9
 9
 9
 9
 9
 9
 9
 9
 9
 9
 9
 9
 9
 9
 9
 9
 9
 9
 9
 9
 9
 9
 9
 9
 9
 9
 9
 9
 9
 9
 9
 9
 9
 9
 9
 9
 9
 9
 9
 9
 9
 9
 9
 9
 9
 9
 9
 9
 9
 9
 9
 9
 9
 9
 9
 9
 9
 9
 9
 9
 9
 9
 9
 9
 9
 9
 9
 9
 9
 9
 9
 9
 9
 9
 9
 9
 9
 9
 9
 9
 9
 9
 9
 9
 9
 9
 9
 9
 9
 9
 9
 9
 9
 9
 9
 9
 9
 9
 9
 9
 9
 9
 9
 9
 9
 9
 9
 9
 9
 9
 9<
- 56 Polling Sub-Division No. 4:-Comprising all those parts of town from westerly side of Edward Street to Easterly side of Centre Street produced. Polling Sub-Division No. 5:-Comprising all those parts of town from Westerly side of Centre Street produced northerly, to Railway, to the Easterly side of George and Walker Streets.

(7)

PROVINCE OF ONTARIO

108 DISTRICT OF GRENVILLE-DUNDAS

Enumeration Area

PRESCOTT TOWN (con.)

57 Polling Sub-Division No. 6:-Comprising all those parts of town from Westerly side of George and Walker Streets to Easterly side of West Street produced northerly. Polling Sub-Division No. 7:-Comprising all those parts of town from the Westerly side of West Street produced to the Easterly side of St. Lawrence Street. Polling Sub-Division No. 8:-Comprising all those parts of Town from the Westerly side of St. Lawrence Street to the Westerly side of Town limits.

CARDINAL VILLAGE

58, 9-16 Polling Sub-Division No. 1 and 2:-Comprising all of the Village of Cardinal.

CHESTERVILLE VILLAGE.

59,44-52 Polling Sub-Division No. 1 and 2:-Comprising all of the Village of Chesterville.

IROQUOIS VILLAGE

60,17-23 Polling Sub-Division No. 1 and 2:-Comprising all of the Village of Iroquois.

KEMPTVILLE VILLAGE

- 61 Polling Sub-Division No. 1:-Comprising all that part of the Village lying South of the South Branch of the Rideau River.
- 62,30-36 Polling Sub-Division No. 2:-Comprising all that part of the Village lying North of the South Branch of the Rideau River.

MERRICKVILLE VILLAGE

63,53,54 Polling Sub-Division No. 1 and 2:-Comprising all of the Village of Merrickville.

MORRISBURG VILLAGE

64.45 Polling Sub-Division No. 1:-Comprising all those parts of 37-45 Village from the Easterly Limit to the Easterly side of Victoria Street. Polling Sub-Division No. 2:-Comprising all those parts of said Village from the Westerly side of Victoria Street to the Easterly side of the Nine Mile Road.

PROVINCE OF ONTARIO

108 DISTRICT OF GRENVILLE-DUNDAS

Enumeration Area

MORRISBURG VILLAGE (con.)

65

Polling Sub-Division No. 2:-Comprising all those parts of said Village from the Westerly side of the Mine Mile Road to the Easterly side of St. Lawrence Street. Polling Sub-Division No. 4:-Comprising all those parts of said Village from the Westerly side of St. Lawrence Street to the Westerly limits of the Village.

WINCHESTER VILLAGE

.

66 Polling Sub-Division No. 1 and 2:-Comprising all of the Village 46.52 of Winchester.

PROVINCE OF ONTARIO

109 DISTRICT OF GREY NORTH

Enumeration Area

COLLINGWOOD TOWNSHIP

- Polling Division No. 1 Comprising all lots in the lst, 2d and 3d Concessions from the southern boundary of the Township of Lot 5, inclusive. Polling Division No. 2 - Comprising lots 6 to 13, inclusive, in the 1st and 2d Concessions and lots 6 to 12 and Et 13, inclusive in the 3d Concession. Polling Division No. 12 -Comprising Lot 14, inclusive to the lake, in the 1st Concession and Lots 14 to 18 inclusive in the 2d Concession.
- Polling Division No. 3 Comprising Lot 19 to the Lake in the 2d Concession; E_2^1 Lots 18, 19 and all of 20, inclusive to the Lake in the 3d Concession. Lot 22, inclusive to the Lake, in the 4th Concession, and Lot 25, inclusive, to the Lake in the 5th and 6th Concessions. Polling Division No. 5 - Comprising lots W_2^1 13, all of 14 to 17 inclusive, and the W_2^1 of 18 and 19 in the 3d Concession. Lots 12 to 21 inclusive in the 4th Concession; lots 11 to 20 and the E_2^1 of 21 inclusive, in the 5th Concession, and the E_2^1 of Lots 16 and 17 in the 6th Concession. Polling Division No. 7 - Comprising lots W_2^1 21 and all of 22, 23 and 24 in the 5th Concession; lot 18 to 24, inclusive in the 6th Concession and Lots 18 to 25, inclusive in the 7th Concession.
 - Polling Division No. 4 Comprising lots 1 to 11, inclusive, in the 4th Concession; lots 1 to 10 inclusive in the 5th Concession, and lots 1 to 9 inclusive in the 6th and 7th Concession. Polling Division No. 6 - Comprising lots 10 to 15 and the W_{Σ}^{1} of Lots 16 and 17 inclusive, in the 6th Concession; lots 10 to 16 in the 7th Concession; lots 1 to 18 inclusive in the 8th and 9th Concession.
- 4 Polling Division No. 8 Comprising lots 1 to 15 inclusive, in the 10th and 11th Concessions. Polling Division No. 9 -Comprising lots 16 to 25 inclusive in the 10th and 11th Concessions.

5

3

Polling Division No. 10 - Comprising lot 31 in the 9th, 11th and 12th concessions and that part of the village of Clarksburg North of Clark St. Polling Division No. 11 - Comprising Lots 35 and 36 in the 10th Concession, Lot 32, inclusive to the lake in the 11th and 12th Concessions.

OENSUS 1951

PROVINCE OF ONTARIO

109 DISTRICT OF GREY HORTH

Area	,
6	Collingwood Township (Con.) Polling Division No. 13 - Comprising Lets 16 to 27 inclusive, in the 12th Concession. Polling Division No. 14 - Comprising lots 19 to 25 inclusive, in the 5th and 9th Concessions. Polling Division No. 15 - Comprising Lots 1 to 15 inclusive in the 12th Consession. Polling Division No. 16 - Comprising lot 26, inclusive to the lake in the 7th and 5th Concessions, and lots 26 to 30 inclusive in the 9th, 10th and 11th Concessions, lots 28 to 30 inclusive in the 12th Concession, and all of the village of "Charksburg, south of Chark Street.
7-9	DERBY TOWESHIP Polling Division No. 1 - Comprising the whole of Concessions 1 and 2; lots 1 to 15, both inclusive, Concession 3. Polling Division No. 2 - Comprising lots 1 to 11, both inclusive, Concessions 4 and 5; and 1 to 14, both inclusive, Concessions 6 and 7; lots 9, 10, 11, Concession 5.
8	Polling Division No. 3 - Comprising lots 1 to 8, both inclusive, Concession 8, 1 to 9 inclusive, Concessions 9 and 10, and 1 to 10, both inclusive, Concessions 11 and 12. Polling Division No. 4 - Comprising the residue of the lots in Concessions 8, 9, 10, 11, 12, not included in Polling Divisions 2 and 3; lots 5 to 20 in the Half-Mile Strip.
9	Polling Division No. 5 - Comprising the residue of lots in Concessions 3, 4, 5, 6 and 7 not included in Polling Sub- divisions Nos. 1 and 2, lots 1 to 7 inclusive in Half-Mile Strip and also Park Lots at Bast Mind of Half-Mile Strip.
10-13-	RUPHRASIA TOWNSHIP Polling Division No. 1 - Comprising all the lots in the lst, 2d and 3d Concessions from the townline of Artemesia and Ruphrasis, to the 12th and 13th sideline, except the We of lot 9, SW2 of lot 10, We of Lot 11,, We of Se 12, No 12, Concession 3. Polling Division No. 4 - Comprising all the lots in the 4th and 5th Concessions from the Township Line of Ruphresia and Artemesia to Sideline 15 and 16, together with the We of Lot 9, SW2 3D, We 21, We 22, No. 12, and 1946 23, 12, 12 and 15 in the 3d Moncession.

м

ORNSUS 1931

PROVINCE OF ONTARIO

109 DISTRICT OF GREY NORTH

Enumeration
Area

MUPHRASIA TOWNSHIP (Con.)

11

Polling Division No. 3 - Comprising all the lots in the 1st and 2d Concessions, from side-line 12 and 13 to the Township Line of Ruphrasia and St. Vincent, together with lots 16, 17, 18, 19, 20, 21, 22 and 23 in the Third Concession; also the southeast quarter of lot 16 in the 4th Concession. Polling Division No. 3 -Comprising lots Nos. 24, 25, 26, 27, 28, 29, and 30 in the 3d, 4th and 5th Concessions.

- 12 Polling Division No. 5 Comprising the west part of lot 16 and 17, 18, 19, 20, 22 and 23 in the 4th and 5th Concessions, together with all the lots in the 5th and 7th Concessions, from lot 14 to the Township Line of Buphrasia and St. Vincent.
- 13 Polling Division No. 6 Comprising all the lots in the Ninth Concession, which lie between sideline 6 and 7 and sideline 24 and 25, except W2 lot 24 in the 9th Concession and in the Nighth Concession, all lots from lot 10 to Sideroad 24 and 25. Polling Division No. 9 - Comprising the 13 southerly lots in the 6th and 7th Concessions; also lots 2 to 10 in the 8th Concession of the Township of Suphrasia.
- 14 Polling Division No. 7 Comprising the 6 southerly lots in the Ninth Concession and lot 1 in the Sth Concession, togehter with all the lots in the 10th, 11th and 12th Concessions, which lie between the sideline 15 and 16, and the Township Line of Euphresia and Artemesia.
- 15 Polling Division No. 8 Comprising the 6 northerly lots in the 8th and 9th Concessions, together with all lots in the 10th, 11th and 12th Concessions, which lie between sidelines 15 and 16 and the township line of Suphrasia and St. Vincent; else the west half of lot 24 in the 9th Concession.

KEPPEL TOWNSHIP

16-19 Polling Division No. 1 - Comprising Concession A, from lots 1 to 22 inclusive, Concessions B, 3 and 4, from lots 1 to 15, both inclusive; Concession B, lots 1 to 9 inclusive; Concession 5, lots 1 to 9 inclusive, Concession 6, lots 1 to 5 inclusive. Polling Division No. 2 - Comprising Con. A, lots 23 to 26, inclusive; Con. 3, lots 16 to 24, inclusive; Con. 4, lots 16 to 24, inclusive; Con. 5, lots 10 to 17, inclusive; Con. 6, lots 9 to 16, inclusive; Con. 7, lots 1 to 7 inclusive; Con. 8, lots 1 to 7 inclusive; Con. 2, \$.Q.D., lots 1 to 25 inclusive; Con. 1, S.C.D., lots 1 to 25 inclusive; Con. 1, N.C.D., lots 2 to 18 inclusive.

PROVINCE OF ONTARIO

109 DISTRICT OF GREY NORTH

Mnumeration _____

17

19

50

KEPPEL TOWNSHIP (Con.) Polling Division No. 3 - Comprising Concession 1 S.C.D., lots 26 to 34; Con. 1 N.C.D., lots 26 to 36; Cen. 2, N.G.D., lots 24 to 38; Con. 13, lots 9 to 15; Con. 14, lots 6 to 15;/lots 1 to 16; Con. 16, lots 1 to 16; Con. 2 S.C.D., lots 26 to 30; Con.9, lots 2 and 3, ..., all inclusive. Polling Division No. 4 - Comprising Con. 11, lots 15 to 32; Con. 12; lots 15 to 33, Con. 13, lots 16 to 34; Con. 14, lots 16 to 34; Son. 15, lots 17 to 35; Concession 2 N.C.D., lots 19 to 22; Con. 16, lots 17 to 35; Con. 7, let 30; Con. 8, lots 27 to 30; Con 9, lots 22 to 31; Con. 10, lots 21 to 32 all lots inclusive.

18 Polling Division No. 5 - Comprising Cons. 17, 18, 19 and 20, east from lots 1 to 25, both inclusive. Polling Division No.6 -Comprising as follows: Con. 21 from lot 1 to 25, both inclusive; Con. 22, from lot 6 to 25, both inclusive; Con. 23, from lot 10 to 25, both inclusive; Con. 24, Lots 11 to 25, both inclusive; Con. 25, from lot 12 to 25, both inclusive; Con. 26 from Lot 21 to 25, both inclusive; Jones' Hange, Colpeys' Hange, from lot 12 to 25, both inclusive.

> Polling Division No. 7 - Comprising as follows: Con. 17 from let 26 to 36, both inclusive; Con. 18 from let 26 to 41, both inclusive; Con. 19 from let 26 to 43, both inclusive; Con. 19 from let 26 to 43, both inclusive; Con. 21 from let 26 to 43, both inclusive; Con. 21 from let 26 to 44, both inclusive; Con. 22 from let 26 to 45, both inclusive; Con. Georgian Range from let 8 to 26, both inclusive. Polling Division No. 8 -Comprising as follows: Con. 23, from let 26 to 45, both inclusive; Con. 24 from let 26 to 45, both inclusive; from lets 26 to 45, both inclusive; Con. 25, both inclusive; Con. 24 from let 26 to 45, both inclusive; from lets 26 to 45, both inclusive; Con. 26 to 35, both inclusive; Con. Colpoy's range from let 26 in 45, both inclusive; fon. Georgian Range, from lets A to 7, both inclusive; White Oloud and Griffith's Islands.

SARAWAK TOWNSHIP

Polling Division Nos. 1 & 2 - Comprising from Owen Sound boundary north to Townline of Sarawak, including lots 1 to 9, inclusive, Concession 1, Sarawak. Polling Division No. 3 - Comprising from the Town Plot of Brooke at lot 10 north to Sideroad between lots 22 and 25, 1st, 2d and 3d Concessions. Polling Division No. 4 -Comprising from Sideroad between lots 22 and 25 north of Townline, 1st, 2d and 3d Concessions.

PROVINCE OF ONTARIO

109 DISTRICT OF GREY NORTH

Enumerstion Area	
21 - 26	ST. VINCENT TOWNSHIP Polling Division No. 1 - Comprising the whole of the 1st, 2d and 3d Concessions. Polling Division No. 2 - Comprising the whole of the 4th and 5th Concessions.
55	Polling Division No. 3 - Comprising all of the lots south of the line between lots 17 and 18 in the 6th and 7th Concessions.
23	Polling Division No. 4 - Comprising so much of the 8th, 9th, 19th, 11th and 12th Concessions as lies south of the line between lots 12 and 13.
24	Polling Division No. 9 - Comprising so much of the 6th and 7th Concessions as lies between lots 17 and 31. Polling Division No. 6 - Comprising so much of the 8th and 9th Concessions as lies between lots 12 and 31.
25	Polling Division No. 7 - Comprising so much of the 10th, 11th and 12th Concessions as lies between lots 12 to 28.
26	Polling Division No. 8 - Comprising all that portion of the Wownship lying north of the line between lots 27 and 28 and south of the line between lots 35 and 36 in the 10th and 11th Concessions, and all lots north of the line between lots 27 and 28 in the 12th Concession. Polling Division No. 9 - Comprising all that portion of the Township lying north of the line between lots 30 and 31 and east of the line between the 9th and 10th Concessions; also all lots north of the line between lots 35 and 36 in the 10th and 11th Concessions.
27-32-	SYDENHAM TOWNSHIP Polling Division No. 1 - Comprising from lot No. 1 to Lot No. 10 in the 1st Concession; lot No. 1 to lot No. 10 and the west half of lots Nos. 11, 12 and 13, in the 2d Concession; Lot No. 1 to lot No. 13 in the 3d Concession; all numbers inclusive. Polling Division No. 5 - Comprising from lot No. 1 to lot No.12 in the 4th and 5th Concessions; lot No. 1 to lot No. 11 in the 6th and 7th Concessions. All numbers inclusive.
26	Polling Division No. 2 - Comprising from lot 1 to lot 10 in the 8th Concession, lot No. 1 to lot No. 12 in the 9th, 10th and 11th Concessions; lot No. 1 to 52 lot No. 18 in the 12th Concession; All numbers inclusive.

ș.

•

.

.

.

(5

PROVINCE OF ONTARIO

109 DISTRICT OF GREY NORTH

Enumeration Area

29

SYDENHAM TOWNSHIP (Con.)

Polling Division No. 3 - Comprising lots Nos. 14 and 15 in the 3d Concession; lots Nos. 13, 14 and 15 in the 4th Concession; lots Nos. 13, 14, 15 and 22 in the 5th Concession; lots Nos. 12, 13, 14, 15 in the 6th Concession; lot No. 9 to 1et No. 22 in the let Concession, both north and south of the Centre Boad; lot No. 8 to lot No. 20 in the 2d Concession south of the Centre Boad; lot No. 8 to lot No. 20 in the 2d Concession north of the Centre Boad; lot No. 10 to lot 20 in the 2d Concession north of the Centre Boad; All numbers inclusive. Polling Division No. 10 - Comprising lots 11, 12, 13, 14, 15 and 21 in the lst Concession; lots Hell, By 12, Hy 13, 14, 15 and 8y 22 in the 2d Concession; lots Hell, to lot No. 8 in the lst Concession, north and south of the Centre Boad and lots No. 1 to lot No. 7 in the 2d Concession north and south of the Centre Boad; all numbers inclusive.

30

Polling Division No. 4 - Comprising lots Nos. 30, 31, 32 and 33 in the 4th Concession; lots Nos. No 25, 29 and 30 in the 5th Concession; lot No. 11 to lot No. 27 in Concessions A, B and Broken Fronts; lot No. 11 to lot No 27 in Concessions C; all numbers inclusive. Polling Division No. 8 - Comprising lots Nos. 24, So 25 and No 27, in the 5th Concession; lot No. 22 to lot No. 27 in the 6th Concession; let No. 22 to lot No. 25 in the 7th Concession; lot No. 22 in the 8th Concession; let No 25 in the 7th Concession; lot No. 28 to lot No. 37 in the Broken Fronts; lot No. 28 to Lot No. 39 in Concession A and B; Let No 28 to let 40 in Concession C; lots Nos. 21, 22, 23 and 24 in the 2d Concession, north of the Centre Road; all numbers inclusive.

Polling Division No. 6 - Comprising lot No. 12 to lot 15 in the 7th Concession; lot No. 11 to lot No. 15 in the Sth Concession; lots Nos. 13, 14 and 15 in the 9th Concession; lot No. 13 to lot Si 24 in the 10th Concession; lots Nos. 13 and 14 in the 11th Concession; lot N_2^{-} 14, 12th Concession; lots No. 23 to lot 27 in the 1st Concession; Noth north and south of the Centre Read; lot 21 to 27 in the 2d Concession B; lots Nos. 41 and 42 in Concession C; all numbers inclusive; Ranges 1 to 11, E.G.R., and A.B.C., B.S.Ranges.

PROVINCE OF ONTARIO

109 DISTRICT OF GREY NORTH

Enumeration Area

32

SYDENHAM TOWNSHIP (Con.)

Polling Division No. 7 - Comprising from lot No. 23 to Lot No. 32 in the 1st Concession; lot N= 22 to 32 in the 2d Concession; lot No. 22 to lot No. 32 in the 3d Concession; lot No. 22 to lot No. 29 in the 4th Concession; lots Nos. 23 N= 25, 26, N= 27 and S= 28, in the 5th Concession; lots Nos. 8 and 9 in the 2d Concession, north of the Centre Road, all numbers inclusive. Polling Division No. 9 - Comprising Lots 33, 34 and 35 in the 1st Concession; lots Nos. 1 to lot No. 10 in Concession A, B and C and Broken Fronts, all numbers inclusive.

MEAFORD TOWN

- 33-35" Polling Division No. 1 Comprising so much of the East Ward as lies north of the Centre Line to Boucher Street, Miller Street.
 21-26 Polling Division No. 2 Comprising so much of the East Ward as lies south of the Centre Line to Boucher Street.
 - 34 Polling Division No. 3 Comprising so much of the West Ward as lies north of the Centre Line of Miller Street and Boucher Street. Folling Division No. 4 - Comprising so much of the West Ward as lies south of the Centre line of Boucher Street and Miller Street.
 - 35 Polling Division No. 5 Comprising so much of the North Ward as lies east of Syke Street and Bayfield Street and south of Collingwood Street; and also so much of the east half of lot 16 in the 6th Concession of the Township of St. Vincent as lies within the limits of the said North Ward of the said Town. Polling Division No. 6 Comprising so much of the North Ward es lies west of Syke St. and Bayfield St. end north of Collingwood Street and the dividing line between the east halves of lots 16 and 17 in the 6th Concession of the Township of St. Vincent.

36-47 OWEN SOUND CITY

Polling Division No. 1 - Comprising all that part of the City of Owen Sound known as Bay Ward, which is bounded as follows: On the west by River Sydenham; on the south by 10th Street; on the east by the rear line of lots on the east side of 2d Ave. east; on the north by 12th Street **Mast**. Polling Division No. 2 -Comprising all that part of the City of Owen Sound known as Bay Ward which is bounded as follows: on the west by the rear line of lots on the west side of 3d Avenue Mast; on the south by 10th Street Mast; on the east by the rear line of lots on the east side of 3d Ave. Mast and West of 3d Avenue A east; on the morth

OENSUS 1931

PROVINCE OF ONTARIO

109 DISTRICT OF GREY NORTH

Enumeration Area	
	OWEN SOUND CITY (Con.)
36 (Oon.)	by 12th Street Mest. Polling Division No. 4 - Comprising ell that part of the City of Owen Sound known as Bay Ward which is bounded as follows : on the west by the River Sydenham; on the south by 12th Street; on the east by the rear line of lots on the east side of 3d Ave. Mast; on the north by 14th St. J.
37	Polling Division No. 3 - Comprising all that part of the City of Owen Sound known as Bay Ward which is bounded as follows: On the west by the rear line of lots on the west side of 4th Avenue East, east of 3d Avenue A. Mast; on the south by 10th Street East; on the east by the rear line of lots on the east side of 4th Avenue East; on the north by 14th St. Test. Polling Division No. 5 - Comprising all that part of the City of Oven Sound known as Bay Ward which is bounded as follows: On the west by River Sydenham; on the south by 14th Street East; on the east by the Fear line of lots on the east side of 4th Ave. East; on the north by 18th St. E.
38	Polling Division No. 6 - Comprising all that part of the City of Owen Sound known as Bay Ward, that contains the lots north of 18th Street/which lie below the Hill, including the Park lots in the Bay Shore Bange, and northward to the City line. Polling Division No. 7 - Comprising all that part of the City of Owen Sound known as Bay Ward, which is bounded as follows; On the west by the rear line of lots on the east side of 4th

Polling Division No. 7 - Comprising all that part of the Gity of Owen Sound known as Bay Ward, which is bounded as follows: On the west by the rear line of lots on the east side of 4th Ave. Hest; on the south by 10th Street E.; on the east by the easterly limit of the City; on the north by 17th Street Mast. Polling Division No. 8 - Comprising all that part of the City of Owen Sound known as Bay Ward, which is bounded as follows: On the west by the rear line of lots on the east side of 3d Avenue Mast; on the south by 17th Street East; on the east by the easterly limit of the City; on the north by the north limit of the City.

Polling Division No. 9 - Comprising all that part of the City of Owen Sound known as West Ward, which is bounded as follows: On the west by the rear line of lots on the west side of 4th Avenue West; on the south by the River Pottewatamie; on the east by the Bay Shore; on the north by the northern limit of the city. Polling Division No. 10 - Comprising all that part of the City of Owen Sound known as West Ward, which is bounded as follows: On the west by the westerly limit of the city; on the south by the River Pottewatamie; on the east by the rear line of lots on the east side of 5th Avenue West; on the north by the northern limit of the city.

39

(8

PROVINCE OF ONTARIO

109 DISTRICT OF GREY NORTH

Enumeration Area

OWEN SOUND CITY (Con.)

40

- Polling Division No. 11 Comprising all that part of the City of Owen Sound known as West Ward, which is bounded by Alpha Street, the River Pottawatamie and the northern and western limits of the City. Polling Division No. 12 - Comprising all that part of the City of Owen Sound known as West Werd, which is bounded as follows: On the west by 6th Avenue West; on the south by 12th Street West; on the east by 4th Avenue West; on the north by the Aver Pottawatamie. Polling Division No. 13 -Comprising all that part of the City of Owen Sound known as West Ward, which is bounded by 10th Street West, 4th Avenue West, 12th Street West, 9th Avenue West and Alpha Street.
- Polling Division No. 14 Comprising all that part of the City 41 of Owen Sound known as West Ward, which is bounded as follows: on the west by 4th Avenue W.; on the south by the southerly limit of Park lot 13; on the east by 2d Avenue West; on the north by the River Pottawatamie. Polling Division No. 15 - Comprising all that part of the City of Owen Sound known as West Ward, which is bounded as follows: On the west by 4th Avenue W.; on the south by 10th Street West; on the east by 2d Avenue West; on the north by the north limit of Park Lot No. 12. Polling Division No. 16 - Comprising all that part of the City of Owen Sound known as West Ward, which is bounded as follows: On the west by 2d Avenue W., on the south by 10th Street West; on the east by the River Sydenhead; on the north by the River Pottawatemie.
- Polling Division No. 17 Comprising all that part of the City 42 of Owen Sound known as West Ward, which is bounded as follows: On the west by the westerly limits of the City; on the south by 8th Street West; on the east by 4th Avenue West; on the north by 10th Street West. Polling Division No. 18 - Comprising all that part of the City of Owen Sound Decown as West Ward which is bounded as follows: On the west by 4th Avenue W.; on the south by Sth Street West; on the east by the River Sydenham; on the north by 10th Street West.
- 43

Polling Division No. 19 - Comprising all that part of the City of Owen Sound known as River Ward, which lies west of River Sydenham, bounded on the south by 5th Street West, and on the north by 8th Street West. Polling Division No. 20 - Comprising ell that part of the City of Owen Sound known as River Ward, which lies south of the River Sydenham . and 5th Street W.

UENSUS 1931

PROVINCE OF ONTARIO

109 DISTRICT OF GREY NORTH

Enumeration Area_ OWEN SOUND CITY (Con.) ղղ Polling Division No. 21 - Comprising all that part of the City of Owen Sound known as River Ward, which is bounded by 2d Avenue East, Sth Street East and the River Sydenham. Polling Division No. 22 - Comprising all that part of the City of Owen Sound known as River Ward, which is bounded as follows: On the west by 2d Ave. East; on the south by the River Sydenham; on the east by 4th Ave. Bast; on the north by 6th Street Bast. Polling Division No. 23 - Comprising all that part of the City of Owen Sound known as River Ward, which is bounded as follows: On the West by 2d Ave. Best; on the south by 6th Street East; on the east by 4th Avenue E.; on the north by 7th StreetEast. 45 Polling Division No. 24 - Comprising all that part of the City of Owen Sound known as Biver Ward, which is bounded as follows: On the west by 2d Ave. Rest, on the south by 7th Street East; on the east by 4th Avenue E.; on the north by Sth Street Bast. Polling Division No. 25 - Comprising all that part of the Oity of Owen Sound known as River Ward, which is bounded as follows; On the west by 4th Ave. Mast; on the south by the River Sydenham; on the east by 5th Ave. Mast; on the north by 8th Street Mast. Polling Division No. 26 - Comprising all that part of the City of Owen Sound known as River Ward which is bounded as follows: On the west by 5th Ave. Mast; on the south by the southerly limit of the City; on the east by the easterly limit of the City; on the north by Sth Street Mast. 46 Polling Division No. 27 - Comprising all that part of the City of Owen Sound known as Centre Ward, which is bounded as follows: On the west by 7th Ave. East; on the south by 8th Street East; on the east by the easterly limit of the City; and on the north by 10th Street Mast. Polling Division No. 28 - Comprising all that part of the City of Owen Sound/as Centre Ward, which is bounded as follows: On the west by the line in the rear of the lots on the east side of 5th Avenue East; on the south by 8th Street East; on the east by 7th Avenue Eest; on the north by 10th Street East.

47 Polling Division No. 29 - Comprising all that part of the City of Owen Sound known as Centre Ward, on 4th Avenue Mast and on 5th Avenue East, from lots No. 1 to lots No. 12, both inclusive. Polling Division No. 30 - Comprising all the lots in that part of the City of Owen Sound known as Centre Ward on 3d Avenue East; from lot No. 1 to lot No. 12, both inclusive.

(10

OENSUS 1931

PROVINCE OF ONTARIO

109 DISTRICT OF GREY NORTH

Emumeration
Ares "

48

OWEN SOUND CITY (Con.)

47 (Con.) Polling Division No. 31 - Comprising all that part of the City of Owen Sound known as Centre Ward, which is bounded as follows: on the west by the River Sydenham; on the south by Sth Street East; on the east by the line in the rear of the lots on the east side of 2d Ave. East; on the north by 10th Street East.

THORNBURY TOWN

Polling Division No. 1 - Comprising all of the First Ward, bounded on the west side by the Beaver River; on the south by Russell Street; and on the east and north by the Georgian Bay. Polling Division No. 2 - Comprising the Second Ward; bounded on the southwest by Alice Street; on the north by Peel Street; on the northwest by Georgian Bay; on the southeast by the Beaver River. Polling Division No.3 -Comprising the Third Ward; bounded on the south by Russell St.; on the west by the Tenth Concession Line of the Tp. of Collingwood; on the north by Peel Street; on the northeast by Alice Street; on the southwest by the Beaver River.

49 16-19

đ

SHALLOW LAKE VILLAGE

Polling Division No. 1 - Comprising ell the parcels of land lying and being within the boundaries of the Village of Shallow Lake.

PROVINCE OF ONTARIO

110 DISTRICT OF GREY, SOUTH-EAST

Enumeration/ Area

2

3

5

6

7

ŋ

ARTEMESIA TOWNSHIP

- 1-8 Polling Division No. 1:-Comprising all Lots 94 to 134, Concession 1, N.E.T & S.R.; 93 to 134, Concession 2, N.E.T. 7 S.R.; 99 to 134, Concession 3, N.E.T. & S.R.; N.E.T. & S.R.; 111 to 134, Concession 1, S.W.T. & S.R.; 111 to 130, Concession 2, S.W.T. & S.R.; 111 to 130, Concession 3, S.W.T. & S.R.; all inclusive.
 - Polling Division No. 2:-Comprising Lots 135 to 173, Concession 1, N.B.T. & S.R.; 135 to 170 and S.W. parts Lots 171 and 172, Concession 2, N.E.T. & S.R.; 135 to 170, Concession 3, N.E.T. & S.R.; 135 to 173, Concession 1, S.W.T. & S.R.; all inclusive.
 - Polling Division No. 3:-Comprising Lots 174 to 210, Concession 1, N.E.T. & S.R.; 174 to 190, Concession 1, S.W.T. & S.R.; 164 to 190, Concession 2, S.W.T. & S.R.; 165 to 190, Concession 3, S.W.T. & S.R.; inclusive the Village of Proton in Artemesia; Lots 3d to 43, Concession 2, 4S.D.R.; 36 to 45, Concession 3, S.D.R.: Well inclusive.
- Polling Division No. 4:-Comprising Lots 131 to 163, Concession 2, S.W.T. & S.R.; 131 to 164, Concession 3, S.W.T. & S.R.; 14 to 28, Concession 2, N.D.R.; 14, to+27, Concession 3, N.D.R.; 1 to.11, Concession 4; 1 to 9, Concession 5; 1 to 7, Concession 6; 1 to 5 Concession 7, and 1 to 3, Concession 8, inclusive Flesherton Station.
 - Polling Division No. 5:-Comprising Lots 1 to 35, Concession 3, S.D.R., 1 to 35 Concession 2, S.D.R.; 1 to 36, Concession 1, S.D.R.; 1 to 36, Concession 1, N.D.R.; 1 to 15, Concession 2, N.D.E.; 1 to 15, Concession 3, N.D.R., including the Willage of Priceville.
 - Polling Division No. 6:-Comprising Lots 21, Concession'8; 21 to 23, Concession 9; Lots 17 to 23, Concession 10, Lots 18 to 23, Concession 11; Lots 13 to 23, Concession 12; Lots 13 to 24, Concession 13, Lots 9 to 25, Concession 14, all inclusive.

Polling Division No. 7:-Comprising lots 25 to 40, Concession 6; 24 to 40, Concession 7; 22 to 40, Concession 8; 24 to 40, Concession 9, 10, 11, 12, 13 and 25 to 40, Concession 14, including the Town 22 lot of Eugenia.

Polling Division No. 8:-Comprising Lots N.E. parts 171 and 172 to 180, Concession2, ".E.T. & S.R.; Lots 73 to 80, Concession 1, S.D.R.; 72 to 80; Concession 1, N.D.R.; 64 to 80, Concession 2, M.D.R.; 63, to 80, Concession 3, N.D.R.; 29 to 40, Concession 4, and 28 to 40, Concession 5, all inclusive.

PROVINCE OF ONTARIO

110 DISTRICT OF GREY, SOUTH-EAST

Enumeration Area

wied.

BENTINCK TOWNSHIP

- 9-/5 Polling Division No. 1:-Comprising Lots First Division of 1 to Third Division of 9 in Concessions 1, W.G.R.; Lots 1 to 21 in Concessions 2 and 3, W.G.R.; and Lots 31 and 32 in Concessions 10, 11, 12, 13, 14 and 15, all inclusive. Polling Division No. 2:-Comprising Lots First Division of 10 to Third Division of 21; Concession 1, W.G.R.; Lots 22 to 49 in Concessions 2 and 3, W.G.R.; and Lots 29 to 32 in Concessions 4,5,6,7,8 and 9, all inclusive.
- 10 Polling Division No. 3:-Comprising Lots First Division of 22 to Third Division exclusive of Durham of 30 in Concession 1, W.G.R.; Lots 50 to 70 in Concessions 2 and 3, W.G.R. and Lots 58, 59, 60, 61, 62, 63 and 64 in Concessions 1, 2, 3, S. and N. of the Durham Road.
- 11 Polling Division No. 4:-Comprising Lots 21 to 57, inclusive, in Concessions 1, 2, and 3, South and North of the Durham Road.
- 12 Polling Division No. 5:-Comprising South half of Lots 5 and 6, Lots 7 to 20, in Concession 1, S.D.R.; Lots 1 to 20, in Concessions 2 and 3, S.D.R.; North Half of Lots 5 and 6, and Lots 7 to 20 in Concession 1, N.D.R.; Lots 1 to 20 in Concessions 2 and 3, N.D.R., and Lots 1 to 5 in Concessions 4 and 5, all inclusive.
- 13 Polling Division No. 6:-Comprising Lots 8 to 28 in Concessions 4 and 5; Lots 6 to 28 in Concessions 6 and 7; Lots 8 to 28 in Concessions 8 and 9, all inclusive.
- 14 Polling Division No. 7:-Comprising Lots 11 to 30 in Concessions 10 and 11, and Lots 6 to 30 in Concessions 12, 13, 14 and 15, all inclusive.
- 15 Polling Division No. 8:-Comprising Lots 1 to 5 in Concessions 6 and 7; Lots 1 to 7 in Concessions 8 and 9; Lots 1 to 10 in Concessions 10 and 11; Lots 1 to 5 in Concessions 12, 13, 14,15 and the Village of Elmwood.

EGREMONT TOWNSHIP

16-1; Polling Division No. 1:-Comprising Lots 1 to 2 of 9, inclusive, Concession 1; Lots 1 to 21, inclusive, Concessions 2 and 3; and Gore A to Lot 10, inclusive, Concessions 17, 18, 19, 20, 21 and 22.

(2)

PROVINCE OF ONTARIO

110 DISTRICT OF GREY, SOUTH-EAST

Enumeration Area	· · ·
	EGREMONT TOWNSHIP (Con.)
17	Polling Division No. 2:-Comprising Lots 11 to Proton Townline, Concessions 17, 18, 19, 20, 21 and 22, all inclusive.
18	Polling Division No. 3:-Comprising Lots 1 of 10 to 1 of 25, inclusive, Concession 1; Lots 22 to 57, inclusive, Concessions 2 and 3; and Gore A. to Lot 5, inclusive, Concessions 11, 12, 13, 14, 15 and 16.

- 19 Polling Division No. 4:-Comprising Lots 6 to Proton Townline, Concessions 11, 12, 13, 14, 15 and 16, all inclusive.
- 20 Polling Division No. 5:-Comprising Lots 3 of 25 to 2 of 32, inclusive, Concession 1; Lots 58 to 63, inclusive, Concession 2: Lots 58 to 69. inclusive. Concession 3; Gore A to Lot 13. inclusive, Concession 4; Gore A. to Lot 10, inclusive, Concessions 5, 6, 7, 8, 9 and 10.
- Polling Division No. 6:-Comprising Lot 14 to Proton Townline, 21 Concession 4; and Lots 11 to Proton Townline, Concessions 5, 6, 7, 8, 9 and 10, all inclusive.

GLENELG TOWNSHIP

- 22-26 Polling Division No. 1:-Comprising Lots 16 to 30, inclusive, Concession 1, exclusive of Durham E.G.R.; Lots 36 to 70, inclusive, Concessions 2 and 3. E.G.R.; Lots 1 to 12, inclusive, Concessions 1, 2 and 3, S.D.R.; Lots 1 to 6, inclusive, Concession 4, S.D.R.; and Lots 1 to 12, inclusive, Concessions 1, 2 and 3, N.D.R.
- Polling Division No. 2:-Comprising Lots 13 to the Townline of 23 Artemesia, Concessions 1, 2 and 3, S.D.R.; Lot 7 to the Townline of Artemesia, Concession 4, S.D.R.; and Lot 13 to the Townline of Artemesia, Concession 1 and 2, N.D.R.
- 24 Polling Division No. 3:-Comprising Lots 6 to 28, inclusive, Concessions 8 and 9; Lots 6 to 3rd Range, S.W.T. & S.R. Concession 10, 11, 12, 13, 14 and 15; Lots 81 to 110 inclusive Concessions 1, 2, 3, S.W.T. & S.R.
- 25 Pelling Division No. 4:-Comprising Lots 1 to 15 inclusive, Concession 1, E.G.R.; Lots 1 to 35, inclusive, Concessions 2 and 3, E.G.R.; Lots 1 to 5, inclusive, Concessions 8, 9, 10, 11, 12, 13, 14 and 15.

(8)

PROVINCE OF ONTARIO

110 DISTRICT OF GREY, SOUTH-EAST

Enumeration

Area

GLENELG TOWNSHIP (con.)

26 Polling Division No. 5:-Comprising Lots 13 to the Townline of Artemesia, Concession 3, N.D.R.; Lets 1 to Townline of Artemesia, Concession 4, N.D.R.; Lots 1 to Townline of Artemesia, Concessions 5, 6 and 7.

HOLLAND TOWNSHIP

27-32

- 28 Polling Division No. 2:-Comprising Lots 1 to 8 in the 9th Concession and Lots 1 to 15 in the 10th, 11th and 12th Concessions, all inclusive.
- 2 Polling Division No. 1:-Comprising Lots 1 to 15, Compession 1; Lots 1 to 35, Concession 2; Lots 1 to 21, Concession 3, E.G.R.; and Lots 1 to 10 in the 1st and 2nd Ranges East and West Toronto and Sydenham Road, all inclusive.
- 29 Polling Division No. 3:-Comprising Lots 16 to 23 in the 12th Concession; Lets 16 to 20 in the 11th Concession; Lets 16 to 18 in the 10th Concession; Lots 28 to 30 in the 8th Concession, and Lots 25 to 30 in the 7th Concession and all the Toronto Line Survey South of Lot 45.
- 30 Polling Division No. 4:-Comprising Lots 16 to 30 in the 1st Concession; Lots 36 to 70 in the 3rd and 2nd Concessions; Lots 22 to 30 in the 4th Concession; Lots 24 to 30 in the 5th and 6th Concessions.
- Polling Division No. 5:-Comprising Lots 11 to 45, Concessions
 1 and 2, W.T. & S.R.; Lots 11 to 45, Concessions 1, 2 and 3, East
 T. & S.R.; Lots 16 to 30, Concession 4, E.T. & S.R.; Lot 10,
 Concession 7; and Lots 9 to 15, Concessions 8 and 9, inclusive.
- 32 Polling Division No. 6:-Comprising Lots 1 to 6, Concessions 4 and 5; Lots 1 to 8, Concession 6, Lots 1 to 9, Concessions 7 and 8; Lots 1 to 10, Concessions 3, E.T. & S.R., and Lots 6 to 15, Concession 4, E.T. & S.R., all inclusive.

NORMANBY TOWNSHIP

33-38 Polling Division No. 1:-Comprising Lots 1 to 25, inclusive, Concessions 4, 5 and 6; Lets 1 to 14, inclusive, Concessions 7 and 8.

(4)

PROVINCE OF ONTARIO

110 DISTRICT OF GREY, SOUTH-EAST

•

* •

×

.

۰ ۲

۰ł

Enumeration Area	
	NORMANBY TOWNSHIP (con.)
34	Polling Division No. 2:-Comprising Lots 15 to 25, inclusive, Concessions 7 and 8; Lots 1 to 31, inclusive, Concessions 9, 10, 11 and 12, including the Village of Ayton.
3 5	Polling Division No. 3:-Comprising Lots 1 to 15, inclusive, in Concessions 13, 14, 15, 16, 17 and 18.
36	Polling Division No. 4:-Comprising Lots 16 to 31, inclusive, in Concessions 13, 14, 15, 16, 17 and 18.
37	Polling Division No. 5:-Comprising Lots 1 to 13, Concession 1, Lots 1 to 33, Concession 2 and Lots 1 to 30, Concession 2, all inclusive. Polling Division No. 6:-Comprising North Half Lots 13 to 20, Concession 1; Lots 34 to 49, Concession 2; Lots 32 to 50 Concession 3; Lots 26 to 31, Concessions 7 and 8.
38	Polling Division No. 7:-Comprising Lots 21 to 32, Concession 1; Lots 50 to 75, Concessions 2 and 3; Lots 70 to 75, Concession A; Lots 61 to 75, Concession B; Lots 26 to 31, Concessions 4, 5 and 6, all inclusive.
	OSPREY TOWNSHIP
39~¥3	Polling Division No. 1:-Comprising Lots 1 to 24, inclusive, in Concession 3, S.D.R.; Lots 1 to 40, inclusive, in Concession 2, S.D.R.; Lots 1 to 28, inclusive, in Concessions 1, S.D.R., and 1. N.D.R. Polling Division No. 8:-Comprising Lots 1 to 50, inclusive, in Concessions 2 and 3, N.D.R.; Lots 29 to 40, inclusive, in Concessions 1, N.D.R., and 1, S.D.R.
40	Pelling Division No. 2:-Comprising Lots 1 to 20, inclusive, in Concessions 4 and 5; Lots 1 to 23, inclusive, in Concessions 6 and 7; Lots 1 to 10, inclusive, in Concessions 8 and 9, including Charleston.
41	Polling Division No. 3:-Comprising Lots 11 to 25, inclusive, in Concessions 8 and 9; Lots 1 to 26, inclusive, in Concessions 10 and 11; Lots 1 to 20, inclusive, in Concessions 12, 13 and 14, including Feversham.

PROVINCE OF ONTARIO

110 DISTRICT OF GREY, SOUTH-EAST

Enumeration Area

OSPREY TOWNSHIP (con.)

- 42 Pelling Division No. 4:-Comprising Lots 32 to 37, inclusive, in Concession 6; Lots 31 to 37, inclusive, in Concession 7; Lots 26 to 37, inclusive, in Concessions 8 and 9; Lets 35 to 37, inclusive, in Concessions 10 and 11; Lots 1 to 28, inclusive, in Concession A; Lots 75 to 80, inclusive, in Concessions 2 and 3, N.D.R., including Singhempton and Kelvin. Polling Division No. 6:-Comprising Lots 27 to 34, inclusive. in Concessions 10 and 11, Lots 21 to 37, inclusive, in Concessions 12, 13 and 14.
- 45 Pelling Division No. 5:-Comprising Lots 5 to 74, inclusive, in Concessions 2 and 3, N.D.R.; Lots 21 to 37, inclusive, in Concesssions 4 and 5; Lots 24 to 51, inclusive, in Concession 6; Lots 24 to 30, inclusive, in Concession 7. Polling Division No. 7:-Comprising Lots 25 to 80, inclusive, in Concession 3 S.D.R.; Lots 41 to 80, inclusive, in Concessions 1 and 2, S.D.R., and 1, N.D.R.

PROTON TOWNSHIP

- 44-48 Pelling Division No. 1:-Comprising all Lots commencing at the West Boundary Line of Proton and ending with Lot 15, inclusive, in Concessions 1, 2 and 3, with Lot 17, inclusive, in Concessions 4, 5, 6 and 7, and with Lot 5, inclusive, in Concession 8.
- 45 Pelling Division Ne. 2:-Comprising all Lets Commencing at West Boundary Line of Proton and Egrement and ending with Let 23, inclusive, in Concessions 8, 9, 10, and 11, and with Lot 27, inclusive, in Concessions 12 and Lot 29 in Concession 13.
- 46 Polling Division No. 3:-Comprising all Lots commencing with Lot 1 and ending with Lot 27, inclusive, in Concessions 14, 15, 16 and 17, and with Lot 22, inclusive, in Concessions 18 and 19. Polling Division No. 8:-Comprising all Lots commencing with Lot 191 and ending with Lot 208 in Ranges 1, 2, 3 and 4, and beginning with Lot 28 and ending with last Lot in Concessions 16 and 17, and beginning with 23 and ending with Last Lot in Concessions 18 and 19, all inclusive.
- 47 Pelling Division No. 4:-Comprising all Lots commencing with Lot 24 and ending with Lot 42, inclusive, in Concessions 8, 9, 10 and 11, and with Lot 27 to the last Lot in Concessions 12 and with Lot 30 to the last Lot in Concession 13. Pelling Division No. 5:-Comprising all Lots commencing with Lot 209 and ending with Lot 240 in Ranges, 1, 2, 3 and 4, and Lots 28 to 37 in Concession 14, and beginning with Lot 28 and ending with last Lot in Concessions 15 all inclusive.

(6)

PROVINCE OF ONTARIO

110 DISTRICT OF GREY, SOUTH-EAST

Enumeration Area

PROTON TOWNSHIP (con.)

48

Polling Division No. 6:-Comprising all Lots commencing with Lot 16 and ending with Lot 27 in Concessions 1, 2 and 3, and beginning with Lot 18 and ending with Lot 27 in Concessions 4, 5, 6 and 7, all inclusive. Polling Division No. 7:-Comprising all Lots commencing with Lot 28 and ending with Lot 42 in Concessions 1, 2, 3, 4, 5, 6 and 7, all inclusive.

SULLIVAN TOWNSHIP

- 49-53 Folling Division No. 1:-Comprising Lots 1 to 15, both inclusive, and lots lettered A, B, C, D, E, F, G, H, I, J, K, L and M, in Concessions 1, 2, 3, 4 and 5; and Lots 1 to 8, both inclusive, in Concession 6, excepting that portion of Lot 4 and the 1st and 2nd Divisions of Lot 5, which are incorporated in the Village of Chatsworth.
- 50 Polling Division No. 2: Comprising Lots 16 to 30, inclusive, in Concessions 1, 2, 3, 4, 5 and 6.
- 51 Polling Division No. 3:-Comprising Lots 1 to 9, inclusive, in Concession 9, and Lots 1 to 15, both inclusive, in Concessions 10, 11, 12, and 13.
- 52 Polling Division No. 4:-Comprising Lots 15 to 30, both inclusive, in Concessions 9, 10, 11, 12 and 13.
- 53 Polling Division No. 5:-Comprising Lots 9 to 15, both inclusive, in Concession 6, and Lots 10 to 15, both inclusive, in Concesssion 9; Lots 1 to 30, both inclusive, in Concessions 7 and 8.

DURHAM TOWN

- 54,7,15 Polling Division Nos. 1,2 and 3:-Comprising the Town of Durham. HANOVER TOWN
- 55-57 Comprising Wards 1 and 2 of the Town of Hanover.
- 56,9-15 Comprising Ward 3 of the Town of Hamover.
- 57 Comprising Ward 4 of the Town of Hanover.

CHATSWORTH VILLAGE

58 49-53 Polling Division No. 1:-Comprising all of the incorporated Village of Chatsworth.

PROVINCE OF ONTARIO

110 DISTRICT OF GREY, SOUTH-BAST

Enumeration Area	
	DUNDALK VILLAGE
59 44-48	Polling Division No. 1:-Comprising all of the incorporated Village of Dundalk.
	FLESHERTON VILLAGE
60	Polling Division No. 1:-Comprising all of the incorporated Village of Flesherton.
	MARKDALE VILLAGE
61	Polling Division No. 1:-Comprising all of the incorporated Village of Markdale.
	NEUSTADT VILLAGE
62	Polling Division No. 1:-Comprising all of the incorporated Village of Neustadt Village.

(8)

۰.

PROVINCE OF ONTARIO

111 DISTRICT OF HALDIMAND

Enumeration Area

CANBORO TOWNSHII

- Polling Sub-Division No. 1:-Comprising all land north of the Canadian National Railway to the Moote Road.
- 2 Polling Sub-Division No. 2:-Comprising all land north of the Canadian National Railway to School Section 4. Polling Sub-Division No. 3:-Comprising School Section No. 4, except that part north of the Canadian National Railway and Moote Road, Union School Section and all lands east of the Moote Road and School Section No. 3.

NORTH CAYUGA TOWNSHIP

- Polling Sub-Division No. 1:-Comprising that portion of the First Concession north of the Talbot Road and west of the Grand River; that portion of the First Concession south of the Talbot Road and west of the Sideroad between Lots 36 and 37; that portion of the Second Concession west of the sideroad between Lots #2 and 43, and the north half of Lot 36, First Concession South. Polling Sub-Division No. 2:-Comprising the south halves of Lots Nos. 32, 33, 34, 35 and 36 in the First Concession south for the Talbot Road; that portion of the Second Concession west of the Grand River and east of the sideroad between Lots Nos. 42 and 43, and all other portions of the Township west of the Grand River and south of the said Second Concession.
- 4 Polling Sub-Division No. 3:-Comprising these portions of the First Concession north and south of the Talbot Road, east of the Grand River and west of and including Lot 16 in said Concession. Polling Sub-Division No. 4:-Comprising that portion of the said Cownship lying east of the Grand Piver and South of the First Concession.
- 5 Polling Sub-Division No. 5:-Comprising those portions of the First+Concession north and south of the Talbot Road and east of Lot 16.

SOUTH CAYUGA TOWNSHIP

6-8 Polling Sub-Division No. 1:-Comprising all the lands west and north of the line being the sideroad between Lots 12 and 13, commencing at the Grand River and running south to the centre of Concession 5; thence west to and including south part of Lot 17; thence south to road between Concessions 5 and 6; thence west to Townline. Polling Sub-Division No. 2:-Comprising all the lands east and south of a line, being the sideroad between lots 12 and 13, commencing at the Grand River and running south to the centre of Concession 5; thence west to and including south part of Lot 17; thence south to the road between Concessions 5 and 6; thence west to Townline.

PROVINCE OF ONTARIO

111 DISTRICT OF HALDIMAND

Enumeration Area

DUNN TOWNSHIP

- 7 Polling Sub-Division No. 1:-Comprising all that portion lying east of the Marshall sideline, save and except that portion lying east of the River Road, from the line between Lots 8 and 9 to Lake Erie. Polling Sub-Division No. 3:-Comprising all that portion of the Township lying east of the River Road from the line between Lots 8 and 9, extending to Lake Erie.
- 8 Polling Sub-Division No. 2:-Comprising all that portion of the Municipality lying west of the sideline between lots 12 and 13, extending from the Grand River to Lake Erie.

MOULTON TOWNSHIP

- 9-// Polling Sub-Division No. 1:-Comprising Lots numbered from 1 to 16 inclusive in the First Concession from Canboro; Lots numbered from 5 to 15 in the Second Concession from Canboro; Lots numbered from 11 to 14 inclusive in the Third Concession from Canboro, and Lots 1 and 2 in the Second Range from the Grand River. Polling Sub-Division No. 5:-Comprising the Lots numbered from 17 to 21, inclusive, in the First Concession from Canboro; Lotsnumbered from 16 to 21, inclusive, in the Second Concession from Canboro Lots numbered from 1 to 10, inclusive, in the Third Concession from Canboro, and the whole of Gore A.
- 10 Polling Sub-Division No. 2:-Comprising Lots numbered from 6 to 9 in the Fourth Cross Concession; Lots numbered from 6 to 9 inclusive in Gore B; the Concession north and south of the Forks Road from 20 to 26; the First Concession from the Grand River, from Lot 5 to 18, and the Second Concession from the Grand River, from Lot 2 to 18. Polling Sub-Division No. 6:-Comprising all the Lots westerly from Lot 15, inclusive, in the Second Concession from Lake Erie; Lots numbered from 8 to 24 in the Third Concession from Lake Erie; Lots numbered from 1 to 5, inclusive, in the Fourth Cross Concession; Lots numbered from 3 to 5, inclusive in Gore B; Lots numbered from 19 to 25 in both the First and Second Concessions from the Grand River.
- 11 Polling Sub-Division No. 3:-Comprising all of the lots east and west of the Bolton Ditch; all of the First Concession from Lake Erie, and all the lots east of Lot 14, inclusive, in the Second Concession from Lake Erie. Polling Sub-Division No. 4:-Comprising Concessions north and south of the Forks Road to Lot 20; First, Second and Third Cross Concessions from Lake Erie to Lot 7.

(2)

PROVINCE OF ONTARIO

111 DISTRICT OF HALDIMAND

Enumeration Area

ONEIDA TOWNSHIP

- 12
- Polling Sub-Division No. 1:-Comprising the First Concession north of the rear boundary of Cayuga, except the River Range, and that part of the 1st and 2nd and south half of the 3rd Concession lying east of Lots Nos. 18 and 30, on the Plank Road Range. Polling Sub-Division No. 3:-Comprising that part of the 5th, 4th, and north half of the 3rd Concession lying east of Plank Road Ranges, including the McKenzie Block, excepting Lot 58 in Concession 5.
- 13 Polling Sub-Division No. 2:-Comprising the Plank Road Range east and west, south of Lot No. 6, also that part of the lst, 2nd, 3rd and 4th Concessions lying west of the Plank Road Range, and that part of the Indian Reserve within the limits of Haldimand and south of the 6th line. Polling Sub-Division No. 4:-Comprising the 6th Concession except the McKengie Block, the Plank Road Range north of Lot No. 11, together with the River Range and all other lots or blocks lying to the Northward of Lot No. 43 on the River Range. Polling Sub-Division No. 5:-Comprising Lots 42 and 43 on the River Range, and John Nelles' Block, together with all that part of the Township lying southward of Lot 43 on the River Range.

SHERBROOKE TOWNSHIP

14 Comprising the Whole of the Township.

RAINHAM TOWNSHIP

- 15-17 Polling Sub-Division No. 1: Comprising from the eastern limit of the Township on the lake shore, then west on the shore of the lake to the line between Lots 9 and 10, then following the line of the said Concession to the line between Lots 11 and 12, then north to the Indian Line, then following the Indian Line southeasterly to the place of beginning.
- 16
 - Polling Sub-Division No. 2:-Commencing from the Lake shore of the Townline between Rainham and Walpole, then north on the said line allowance for road between the Fourth and Fifth Concessions, then east to the line between Lots 3 and 4, then south to the allowance for road between the 3rd and 4th Concessions, then east to the Road allowance between Lots 6 and 7, then south to the centre of the Third Concession, and then east on the centre of said Third Concession to the Line between Lots 9 and 10, then south to the shore of Lake Erie, then west on the lake shore to the place of beginning.

PROVINCE OF ONTARIO

111 DISTRICT OF HALDIMAND

Enumeration Area

RAINHAM TOWNSHIP (con.)

17

Polling Sub-Division No. 3:-Comprising that portion of the Towns ship commencing on the Townline between Rainham and Walpole at the end of the road allowance between the 4th and 5th Concessions, thence easterly to the line between Lots 3 and 4, thence southerly along said line to the road allowance between the 3rd and 4th Concessions, thence easterly to the road allowance between Lots 6 and 7, thence southerly to the centre of the 3rd Concession, then easterly along said centre to the line between Lots 11 and 12 then northerly to the Indian Line, then northwesterly to the centre of the 6th concession, then westerly along the centre of the 6th concession to the Town line, then southerly to the place of beginning. Polling Sub-Division No. 4:-Comprising that portion of the Township commencing at the Townline between Rainham and Walpole in the centre of the 6th concession, thence easterly along said centre of the 6th concession to the Indian Line, thence northwesterly to the northwest angle of the Township, thence southerly along the aforesaid Town Line to the place of beginning.

SENECA TOWNSHIP

18-21 Polling Sub-Division No. 1:-Commencing at the Town line between Seneca and North Cayuga, where the Canadian National Railway 32 intersects said Town Line, thence following said railway till it intersects Montgomery's sideroad, thence following said sideroad between Lots 16 and 17 to the Third Line, thence easterly along said Third Line to the Town Line between Seneca and Gaistor, thence following the Town Line around the Township to the place of beginning. Polling Sub-Division No. 2:-Commencing at the same point as No. 1 Polling Sub-Division, thence following the Canadian National Railway to where it intersects the Montgomery sideroad, , thence to Second Line, thence following the Second Line west to rear end of the Weir tract, thence southerly along Rear end of Weir tract to the line between Louis Nelles and Levi Bradt, thence following said line to the Grand River, thence along the Grand River to the Town line between Seneca and North Cayuga, thence along Town Line to the place of beginning.

(4)

PROVINCE OF ONTARIO

111 DISTRICT OF HALDIMAND

Enumeration Area

SENECA TOWNSHIP (con.)

19

20

Polling Sub-Division No. 3:-Commencing on River Road at the line between Levi Bradt and Louis Nelles, thence easterly along said line to the rear end of Weir tract, thence northerly along the rear end of said tract to the Second Line, thence along the Second Line to McLelland's sideroad, thence northerly along said sideroad to the Third Line, thence westerly along Third Line to the Canadian National Railway, thence along westerly side of said railway to the Stoney Creek Road, thence along said road to the easterly boundary of the land of Mrs. F. Langford, thence along the easterly boundary of the Nelles Tract, thence to the Canadian National Railway, and continuing westerly along the said Railway to Road Division 7, east of the Plank Road, thence following said road division in a southerly direction to a line between Seneca and the Village of Caledonia, thence to the Grand River, thence following said river to the place of beginning. The lands of W. A. Hall and A. Emerson are added to this division.

Polling Sub-Division No. 4:~Commencing on the Town Line between Seneca and Gaistor, at the easterly limit of the Third Line; thence following Third Line westerly till it intersects the Canadian National Railway; thence along the east side of said railway to the Stoney Creek Road; thence along Stoney Creek Road to east boundary of land of Mrs. F. Langford; thence along the easterly boundary of the Nelles Tract; thence to the Canadian National Railway; thence along the said line between Lots 10 and 12 to the Town Line between Seneca and Glanford; thence easterly along the Town Line to the place of beginning.

21 Pelling Sub-Division No. 5:-Commencing on the Town Line between Senese and Glanford, between Lots 10 and 11, thence southerly along the sideroad to the line between Lots 19 and 20 in the Bain Tract; thence southerly along the line between Lots 21 and 22 to the Canadian National Railway; thence following the northerly side of said railway to Road Division 11; thence southerly along the said road division to the Town Line between Seneca and Caledonia; thence following the northerly boundary of the Village of Caledonia to the line between the said Village and the lands of Sam Moore; thence southerly along said line to the Grand River; thence westerly along said river to the Town Line between Seneca and Onondaga; thence northerly along said Town Line to the Town Line between Seneca and Ancaster; thence easterly along the said Town Line to the place of beginning.

(5)

PROVINCE OF ONTARIO

111 DISTRICT OF HALDIMAND

Enumeration Area

WALPOLE TOWNSHIP

- 22-27 Polling Sub-Division No. 1:-Comprising Lots 1 to 12, inclusive, in the 1st, 2nd and 3rd Concessions. Polling Sub-Division No. 3:-Comprising Lots 1 to 12, inclusive, in the 4th, 5th, 6th and 7th Concessions, except the northern part of Lots 3, 4 and 5 in the 7th Concession lying within the limits of the Village of Jarvis.
- 23 Polling Sub-Division No. 2:-Comprising Lots 13 to 20, inclusive, in the 1st Concession; Lots 13 to 20, both included and north half of Lots 21 and 22 in the 2nd Concession; Lots 13 to 22 in the 3rd Concession; south half Lots 13, 14, 15 and 16 and Lots 17 to 22 in the 4th Concession; and Lots 18 to 22 inclusive in the 5th Concession.
- Polling Sub-Division No. 4:-Comprising the north half of Lots 13, 14, 15 and 16 in the 4th Concession; Lots 13 to 17, inclusive, in the 5th Concession, Lots 13 to 22, inclusive, and north half of Lots 23 and 24 in the 6th Concession, and Lots 13 to 24, both included, in the 7th Concession; 13 to 24 inclusive, in the 8th and 9th Concessions, and all Lots east of Lot 16 in the 10th and 11th Concessions.
- 25 Polling Sub-Division No. 5:-Comprising Lots 1 to 12, inclusive, in the 8th and 9th Concessions, excepting that part of Lots 4 and 5 in the 8th Concession within the limits of the Village of Jarvis. Polling Sub-Division No. 6:-Comprising the north half of all Lots in the 13th Concession, and all Lots in the 14th, 15th, 16th, 17th and 18th Concessions.
- 26 Polling Sub-Division No. 7:-Comprising Lots 1 to 16 in the 10th and 11th Concessions, all Lots in the 12th Concession, and the south half of all lots in the 13th concession.
- 27 Polling Sub-Division No. 8:-Comprising Lots 21 to 24, inclusive, in the 1st Concession, the south half of Lots 21 and 22, and Lots 23 and 24 in the 2nd Concession, Lots 23 and 24 in the 3rd, 4th and 5th Concessions, and the South half of Lots 23 and 24 in the 6th Concession.

DUNNVILLE TOWN

28-3/ Polling Sub-Division No. 1:-Comprising all that portion of the 9-// Municipality lying east of the centre of Maple Street and south of the Canadian National Railway lands, including all of that portion of the Municipality south of the Welland Canal Feeder.

(8)

PROVINCE OF ONTARIO

111 DISTRICT OF HALDIMAND

Enumeration	
Area	

DUNNVILLE TOWN (con.)

- 29 Polling Sub-Division No. 2:-Comprising all that portion of the Municipality lying between the centre of Maple Street on the east and the centre of Pine Street on the west, the Welland Canal Feeder and the Grand River on the south, and the northerly limits of the Canadian National Railway lands on the north, and including all the lands of the Canadian National Railway lands on the north, and including all the lands of the Canadian National Railway situated within the limits of the Municipality.
- 30 Polling Sub-Division No. 3:-Comprising all that portion of the Municipality lying west of the centre of Pine Street and south of the Canadian National Railway lands.
- 31 Polling Sub-Division No. 4:-Comprising all that portion of the Municipality lying north of the Canadian National Railways lands.

CALEDONIA VILLAGE

32 Polling Sub-Divisions Nos. 1 and 2:-Comprising the whole of the 18-2/ Village of Caledonia.

CAYUGA VILLAGE

33 Consisting of the whole of said Village.

HAGERSVILLE VILLAGE

34,12,13 Polling Sub-Divisions Nos. 1 and 2:-Comprising the whole of the J_2-27 Village of Hagersville.

JARVIS VILLAGE

35 Consisting of the whole of said Village.

INDIAN RESERVE

36 Oneida (Haldimand) (Tuscarora (Brant)) See Dist. 94 /29/42

PROVINCE OF ONTARIO

112 DISTRICT OF HALTON

Enumeration Area

ESQUESING TOWNSHIP

- 1-8 For Polling Division No. 1:-Comprising Lots 1 to 10 inclusive, in cons. 1, 2 and 3, and in west half on con. 4.
- 2 For Polling Division No. 7:-Comprising lots 1 to 10 inclusive, in east half of con. 4, and in cons. 5, 6, 7 and 8; also lots 1 to 7 inclusive, in con. 9. and in west half of con. 10.
- 3 For Polling Division No. 2:-Comprising lots 8 to 14 inclusive, in con. 9, and in west half of con. 10; also lets 1 to 14 inclusive, in con. 11, and in east half of con. 10.
- 4 For Polling Division No. 6:-Comprising lots 15 to 32 inclusive, in cons. 9, 10 and 11.
- 5 For Polling Division No. 3:-Comprising lots 11 to 21 inclusive, in east half of con. 4, and in cons. 5, 6, 7 and 8.
- 6 For Polling Division No. 4:-Comprising lots 11 to 32 inclusive, in cons. 1, 2 and 3, and lots 11 to 21 inclusive, in west half of con. 4.
- 7 For Boiling Division No. 5:-Comprising Lots 27 to 32 inclusive, in cons. 4, 5 and 6, and lots 22 to 32 inclusive, in cons. 7 and 8.
- 8 For Polling Division No. 8:-Comprising lots 22 to 26 inclusive, in cons. 4, 5 and 6.

NASSAGAWEYA TOWNSHIP

- 9 13 For Polling Division No. 1A:-Comprising lots 1 to 10, inclusive, in cons. 1, 2 and 3 and the Village of Campbellville.
- 10 For Polling Division No. 1B:-Comprising lots 1 to 10 inclusive, in cons. 4, 5, 6 and 7, exclusive of the Village of Campbelleville.
- 11 For Polling Division No. 2A:-Comprising lots 11 to 24 inclusive, in cons. 1, 2 and 3.
- 12 For Polling Division No. 2B:-Comprising lots 11 to 24 inclusive, in cons. 4, 5, 6 and 7.
- 13 For Polling Division No. 3:-Comprising lots 25 to 32 inclusive, across the whole township.

OENSUS 1931

PROVINCE OF ONTARIO

112 DISTRICT OF HALTON

.

,

<u>14-22</u>	NELSON TOWNSHIP For Polling Division No. 1 A - Comprising that portion of Brant's Block lying west of Brant Street.					
15	For Polling Division No. 1 B - Comprising that portion of Brant's Block lying east of Brant Street and lots 16 to 18 inclusive, in cons. 2 and 3, south of Dundas Street.					
16	For Polling Division No. 2 - Comprising lots 7 to 24 inclusive, in cons. 1, south of Dundas Street and lots 1 to 24 inclusive, in cons. 1 and 2, north of Dundas Street.					
17	For Polling Division No. 3 - Comprising cons. 1 and 2, new survey, and westerly halves of lots 7 to 15 inclusive in con. 3 new survey.					
18	For Polling Division No. 4 - Comprising lots 1 to 6 inclusive, and easterly halves of lots 7 to 15 inclusive, in con. 3, new survey; all of con. 4 and lots 1 to 10 inclusive, in con. 5 new survey.					
19	For Polling Division No. 5 - Comprising lots 11 to 15 inclusive, in con. 5 and all of cons. 6 and 7, new survey.					
20	For Polling Division No. 6 - Comprising lots 1 to 6 inclusive, in con. 1, south of Dundas Street; Lots 1 to 15 inclusive, in con. 2, south of Dundas Street and northerly halves of lots 1 to 15 inclusi in con. 3, south of Dundas Street.					
21	Fo Polling Division No. 7 A (Port Nelson). Comprising that portio of con. 4 south of Dundas street, lying west of Pine Cove Road and extending westerly to easterly limits of Burliggton.					
22	For Polling Division No. 7 B - Comprising the southerly halves of lots 1 to 15 inclusive, in con. 3, south of Dundas Street, and thet portion of con. h south of Dundas Street, lying between Trefalgar- Nelson Town Line and Pine Cove Road.					
23-33	TRAFALGAR TOWNSHIP For Polling Division No. 1 - Comprising cons. 1, 2 and 3, new surve					
24	For Polling Division No. 2 \blacktriangle - Comprising cons. 4, 5, 6 and 7, new survey,					
25	For Polling Division No. 2 B - Comprising cons. 8, 9, 10 and 11, new survey.					

, .

.

• •

PROVINCE OF ONTARIO

\$

í.

۹

+

•

.

112 DISTRICT OF HALTON

Enumeration Area	
26	For Polling Division No. 3:-Comprising lots 1 to 15 inclusive, in cons. 1 and 2, North of Dundas Street, and lots 1 to 15 inclusive, in con. 1, South of Dundas Street.
27	For Polling Division No. 4:-Comprising lots 16 to 25 inclusive, in cons. 1 and 2, North of Dundas Street; lots 16 to 25 inclusive, in con. 1, South of Dundas Street, and lots 16 to 25 inclusive, in northerly half on con. 2, South of Dundas Street.
28	For Polling Divisions No. 5:-Comprising Lots 26 to 35 inclusive, in cons. 1 and 2, North of Dundas Street, and lots 26 to 35 inclusive, in Cons. 1 and 2, South of Dundas Street.
29	For Polling Division No. 6:-Comprising lots 17 to 25 inclusive, in cons. 2 and 4, South of Dundas Street, and lots 16 to 25 inclusive, in the south half of con. 2, South of Dundas Street.
30	For Polling Division No. 7A:-Comprising that portion of son. 4, South of Dundas Street lying east of Oakville, and lots 1 to 5 inclusive, in cons. 2 and 3, South of Dundas Street.
31	For Polling Division No. 7B:-Comprising lots 6 to 11 inclusive, in con. 3, South of Dundas Street, and lots 6 to 15 inclusive, in con. 2 South of Dundas Street.
32	For Polling Division No. 8:-Comprising that portion of cons. 3 and 4, South of Dundas Street, lying between Nelson-Trafalgar Town Line and Trafalgar Street.
33	For Polling Division No. 9:-Comprising that portion of cons. 3 and 4, South of Dundas Street, lying between Trafalgar Street and 3rd line, Trafalgar Township.
	TOWN OF BURLINGTON
34 - 36 14-22	For Polling Division No. 1:-Comprising that portion lying east of Pearl Street, South of Caroline Street and west of Smith Street and Crosby Street. For Polling Division No. 2:-Comprising that portion lying east of Smith and Crosby Streets and south of Caroline Street. For Polling Division No. 3:-Comprising that portion lying east of Brant Street, south of Caroline Street and west of Pearl Street.
35	For Polling Division No. 4:-Comprising that portion lying north of Caroline Street and east of Brant Street. For Polling Division No. 5:-Comprising that portion lying west of Brant Street, north of Ontario Street and south of Birch Street.

.

(3)

PROVINCE OF ONTARIO

112 DISTRICT OF HALTON

Enumeration

Area

TOWN OF BURLINGTON (con.)

36 For Polling Division No. 6:-Comprising that portion lying west of Brant Street and north of Birch Street. For Polling Division No. 7:-Comprising that portion lying west of Brant Street and south of Ontario Street including the Beach.

GEORGETOWN TOWN

- For Polling Division No. 1:-Comprising that portion lying north
 of Church Street and west of Main Street. For Polling Division
 No. 2:-Comprising that portion lying north east of No. 7 Highway,
 north of John Street and west of the creek. For Polling Division
 No. 3:-Comprising that portion lying south of Church Street and
 west of Main Street.
- For Polling Division No. 4:-Comprising that portion lying east of Main Street and south of No. 7 Highway. For Polling Division No. 5:-Comprising that portion lying east of the creek and north of C.N.R. main line. For Polling Division No. 6:-Comprising that portion lying south of C.N.R. main line, east of the creek, south of that portion of John Street lying west of the creek and north of No. 7 Highway.

MILTON TOWN

- 39 For Polling Division No. 1:-Comprising that portion lying north 23.33 of Main Street and east of James Street. For Polling Division No. 2:-Comprising that portion lying north of Main Street and west of James Street.
 - 40 For Polling Division No. 3:-Comprising that portion lying south of Main Street and west of Hugh Street (excepting the block bounded by Main, Brown, and west Mary and Hugh Streets. For Polling Division No. 4:-Comprising that portion lying south of Main Street and east of Hugh Street and west of Charles Street; also the block bounded by Main, Brown, West Mary and Hugh Streets. For Polling Division No. 5:-Comprising that portion lying south of Main Street and east of Charles Street.

OAKVILLE TOWN

41-44 For Polling Division No. 1:-Comprising that portion lying west of
3.33 Navy Street and south of John Street. For Polling Division No.
2:-Comprising that portion lying north of John Street, west of
Stateen Mile Creek and south of Bond Street and Deane Avenue. For
Polling Division No. 3:-Comprising that portion lying north of
Bond Street and Deane Avenue and west of Stateen Mile Creek.

(4)

PROVINCE OF ONTARIO

112 DISTRICT OF HALTON

Enumeration Area

ŧ.

OAKVILLE TOWN (con.)

- 42 For Polling Division No. 4:-Comprising that portion lying east of Navy Street, south of Colborne Street and west of Reynold's Street. For Polling Division No. 5:-Comprising that portion lying south of Colborne Street and east of Reynold's Street. For Polling Division No. 6:-Comprising that portion lying north of Colborne Street, east of Sixteen Mile Creek, south of Randall Street and west of Reynold's Street.
- 43 For Polling Division No. 7:-Comprising that portion lying north of Randall Street, east of Stateen Mile Creek, south of Summer Avenue and west of Reynold's Street; (also that portion lying south of Summer Avenue, east of Reynold's Street, and north of Colborne Street.
- 44 For Polling Division No. 8:-Comprising that portion lying north of Summer Avenue, east of Syxteen Mile Creek and south of Lawson Street and Galt Avenue. For Polling Division No. 9:-Comprising that portion lying north of Lawson Street, east of Sixteen Mile Creek and west of Allan Street. For Polling Division No. 10:-Comprising that portion lying north of Galt Avenue, east of Allan Street.

ACTON VILLAGE

- 45 For Polling Division No. 1:-Comprising that portion lying south /-S of Mill Street and west of Willow Street and extension. For Polling Division No. 2:-Comprising that portion lying south of Mill Street and east of Willow Street and extension.
- 46 For Polling Division No. 3:-Comprising that portion lying north Mill Street and west of John Street and Arnold's Factory. For Polling Division No. 4:-Comprising that portion lying north of Mill Street and east of John Street and Arnold's Factory.

(5)

PROVINCE OF ONTARIO

113 DISTRICT OF HAMILTON EAST

Enumeration Area

CITY OF HAMILTON (Urban)

WARD No. 1

1-72 Polling Division No. 1:-Comprising the area bounded as follows: On the North by Main Street; on the South by King Street; on the East by Ottawa Street; and on the West by Rosslyn Avenue. Polling Division No. 2:-Comprising the area bounded as follows: On the North by King Street; on the South by City Mimits; on the Bast by Ottawa Street; and on the West by Grossenfor Avenue. Polling Division No. 3:-Comprising the area bounded as follows: On the North King Street; on the South by Cumberland Avenue; on the East by Grosvenor Avenue; and on the West by Rosslyn Avenue.

Polling Division No. 4:-Comprising the area bounded as follows: On the North by Cumberland Avenue; on the South by the City Limits; on the East by Grosvener Avenue; and on the West by Balmoral Avenue. Polling Division No. 5:-Comprising the area bounded as follows: On the North by Cumberland Avenue; on the South by the City/Limits; on the East by Balmoral Avenue; and on the West by Rosslyn Avenue. Polling Division No. 6:-Comprising the area bounded as follows: On the North by Cumberland Avenue; on the South by the City Limits; on the East by Rosslyn Avenue; and on the West by Kensington Avenue.

Polling Division No. 7:-Comprising the area bounded as follows: On the North by Main Street; on the South by Cumberland Avenue; on the East by Rosslyn Avenue and on the West by Kensington Avenue. Polling Division No. 8:-Comprising the area bounded as follows: : On the North by Main Street from Gage Avenue to King Street, and by King Street, from Main Street to Kinsington Avenue; on the south by the City limits; on the East by Kensington Avenue; and on the West by Gage Avenue.

Folling Division No. 9:-Comprising the area bounded as follows: 4 On the north by King Street; on the South by Main Street; on the East by the intersection of King and Main Streets; and on the West by Hilda Street. Polling Division No. 10:-Comprising the area bounded as follows: On the North-by King Street; on the South by Main Street; on the East by Hilda Street; and on the West by East Bend Avenue.

Polling Division No. 11:-Comprising the area bounded as follows: On the North by King Street; on the South by Main Street; on the East by East Bend Avenue; and on the West by Gage Avenue. Polling Division No. 12:-Comprising the area bounded as follows: On the North by King Street; on the South by Main Street; on the East by Gage Avenue; and on the West by Balsam Avenue.

2

3

5

PROVINCE OF ONTARIO

113 DISTRICT OF HAMILTON EAST

Enumeration

Агеа

CITY OF HAMILTON (Urban)

WARD No. 1 (con.)

- 6 Polling Division No. 13:-Comprising the area bounded as follows: On the North by Main Street; on the South by Maple Avenue; on the East by Gage Avenue; and on the West by Prospect Street. Polling Division No. 14:-Comprising the area bounded as follows: On the North by Maple Avenue; on the South by the Mountain Brow; on the East by Gage Avenue; and on the West by Balsam Avenue.
- 7 Folling Division No. 18:-Comprising the area bounded as follows: On the North by Maple Avenue; on the South by the Mountain Brow; on the East by Balsam Avenue and the continuation thereof south to the Mountain Brow; and on the West by Cedar Avenue and the continuation thereof south to the Mountain Brow. Folling Division No. 16:-Comprising the area bounded as follows: On the north by Maple Avenue; on the South by the Mountain Brow; on the East by Cedar Avenue and the continuation thereof south to the Mountain Brow; and on the West by Prospect Street and the continuation thereof south to the Mountain Brow.
- 8 Polling Division No. 17:-Comprising the area bounded as follows: On the North by Maple Avenue; on the South by the Mountain Brow; on the East by Prespect Street and the continuation thereof southerly to the Mountain Brow; and on the West by Lorne Avenue and the continuation thereof southerly to the Mountain Brow. Polling Division No. 18:-Comprising the area bounded as follows: On the North by Main Street; on the South by Maple Avenue; on the East by Prospect Street; and on the West by Blake Street.
- 9 Polling Division No. 19:-Comprising the area bounded as follows: On the North by King Street; on the South by Main Street; on the East by Balsam Avenue; and on the West by Prospect Street. Polling Division No. 20:-Comprising the area bounded as follows: On the North by Dunsmure Road, from Spadina Avenue to Melrose Avenue, then by King Street from Melrose Avenue to Prospect Street; on the South by Main Street; on the East by Prospect Street; and on the West by Melrose Avenue, from King Street to Dunsmure Road, and by Spadina Avenue from Dunsmure Road to Main Street.
- 10 Polling Division No. 21:-Comprising the area bounded as follows: On the North by King Street; on the South by Vineland Avenue; on the East by Melrose Avenue; on the West by Barnesdale Avenue. Polling Division No. 22:-Comprising the area bounded as follows: On the North by Vineland Avenue; on the South by Dunsmure Road; on the East by Melrose Avenue; and on the West by Barnesdale Avenue.

(2)

PROVINCE OF ONTARIO

113 DISTRICT OF HAMILTON EAST

Enumeration Area

CITY OF HAMILTON (Urban)

WARD No. 1 (con.)

11

- Polling Division No. 23:-Comprising the area bounded as follows: On the North by Dunsmure Road; on the South by Main Street; on the East by Spadina Avenue; and on the West by Barnesdale Boulevard. Polling Division No. 24:-Comprising the area bounded as follows: On the North by King Street; on the South by Main Street; on the East by Barnesdale Avenue and Boulevard; and on the West by Fairhold Road. Polling Division No. 25:-Comprising the area bounded as follows: On the North by King Street; on the South by Main Street; on the East by Fairholt Road; and on the West by Garfield Avenue.
- 12 Polling Division No. 26:-Comprising the area bounded as follows: On the North by King Street; on the South by Dunsmure Road; on the East by Garfield Avenue; and on the West by Proctor Boulevard. Polling Division No. 27:-Comprising the area bounded as follows: On the North by Dunsmure Road; on the South by Main Street; on the East by Garfield Avenue; and on the West by Proctor Boulevard.
- 13 Polling Division No. 28:-Comprising the area bounded as follows: On the North by Maple Avenue; on the South by the Mountain Brow; on the East by Lorne Avenue and the continuation thereof southerly to the Mountain Brow; and on the West by Norway Avenue and the continuation thereof southerly to the Mountain Brow. Polling Division No. 29:-Comprising the area bounded as follows: On the North by Maple Avenue; on the South by the Mountain Brow; on the East by Norway Avenue and the continuation thereof southerly to the Mountain Brow, and on the West by Blake Street and the continuation thereof southerly to the Mountain Brow.
- 14 Polling Division No. 30:-Comprising the area bounded as follows: On the North by Main Street; on the South by Mountain Brew; on the East by Blake Street and the continuation thereof southerly to the Mountain Brow; and on the West by Sherman Avenue and the continuation thereof southerly to the Mountain Brow. Polling Division No. 31:-Comprising the area bounded as follows: On the North by Main Street; on the South by the Mountain Brow; on the East by Sherman Avenue and the continuation thereof southerly to the Mountain Brow; and on the West by St. Clair Avenue and Boulevard and the continuation thereof southerly to the Mountain Brow.

(3)

PROVINCE OF ONTARIO

113 DISTRICT OF HAMILTON EAST

Enumeration

Area

CITY OF HAMILTON (Urban)

WARD No. 1 (con.)

- 15 Polling Division No. 32:-Comprising the area bounded as follows: On the North by Main Street; on the South by Delaware Avenue; on the east by St. Clair Avenue and on the West by Fairleigh Avenue. Polling Division No. 33:-Comprising the area bounded as follows: On the North by Delaware Avenue; on the South by the Mountain Brow; on the East by St. Clair Boulevard and the continuation thereof southerly to the Mountain Brow; and on the West by Holton Avenue and the continuation thereof southerly to the Mountain Brow.
- 16 Polling Division No. 34:-Comprising the area bounded as follows: On the North by Delaware Avenue; on the South by the Mountain Brow; on the East by Holton Avenue and the continuation thereof southerly to the Mountain Brow and on the West by Fairleigh Avenue and the continuation thereof southerly to the Mountain Brow. Polling Division No. 35:-Comprising the area bounded as follows: On the North by Delaware Avenue; on the South by the Mountain Brow; on the East by Fairleigh Avenue and the Continuation thereof southerly to the Mountain Brow and on the West by Gladstone Avenue and the continuation thereof southerly to the Mountain Brow.
- 17 Polling Division No. 36:-Comprising the area bounded as follows: On the North by King Street; on the South by Main Street; on the East by Proctor Boulevard; and on the West by Fairleigh Avenue. Polling Division No. 37:-Comprising the area bounded as follows: On the North by King Street; on the South by Aikman Avenue and the the continuation thereof easterly to Fairleigh Avenue; on the East by Fairleigh Avenue; and on the West by Garford Avenue.
- 18 Polling Division No. 38:-Comprising the area bounded as follows: On the North by Aikman Avenue and the continuation thereof easterly to Fairleigh Avenue; on the South by Main Street; on the East by Fairleigh Avenue; and on the West by Sanford Avenue. Polling Division No. 39:-Comprising the area bounded as follows: On the North by Main Street; on the South by Delaware Avenue; on the East by Fairleigh Avenue; and on the West by Gladstone Avenue.

(4)

PROVINCE OF ONTARIO

113 DISTRICT OF HAMILTON EAST

Enumeration Area

CITY OF HAMILTON (Urban)

WARD No. 1 (con.)

19

- Polling Division No. 40:-Comprising the area bounded as follows: On the North by King Street; on the South by Main Street; on the East by Sanford Avenue; and on the West by Wentworth Street. Polling Division No. 41:-Comprising the area bounded as follows: On the North by Main Street; on the South by Delaware Avenue; on the East by Sanford Avenue; and on the West by Wentworth Street. Polling Division No. 42:-Comprising the area bounded as follows: On the North by Main Street; on the South by Delaware Avenue; on the East by Gladstone Avenue; and on the West by Sanford Avenue.
- 20 Polling Division No. 43:-Comprising the area bounded as follows: On the North by Delaware Avenue; on the South by Rutherford Avenue; on the East by Myrtle Avenue; and on the West by Wentworth Street. Polling Division No. 44:-Comprising the area bounded as follows: On the North by Delaware Avenue; on the South by Rutherford Avenue from Myrtle Avenue to Sanford Avenue and by the Mountain Brow from Sanford Avenue to Gladstone Avenue; on the East by Gladstone Avenue and the continuation thereof southerly to the Mountain Brow; and on the West by Myrtle Avenue, from Delaware Avenue to Rutherford Avenue, and by Sanford Avenue from Rutherford Avenue southerly to the Mountain Brow.
- 21 Polling Division No. 45:-Comprising the area bounded as follows: On the North by Rutherford Avenue; on the South by the Mountain Brow; on the East by Sanford Avenue and the continuation thereof southerly to the Mountain Brow; and on the West by Wentworth Street and the continuation thereof southerly to the Mountain Brow. Polling Division No. 46 and 47:-Comprising the area bounded as follows: On the North by the Mountain Brow; on the South by Concession Street; on the East by Sherman Avenue; and on the West by Wentworth Street.

WARD No. 2

22

Polling Division No. 48:-Comprising the area bounded as follows: On the North by King Street; on the South by Main Street; on the East by Wentworth Street; on the West by Tisdale Street. Polling Division No. 49:-Comprising the area bounded as follows: On the North by Main Street; on the South by Stinson Street; on the East by Wentworth Street; and on the West by Ontario Avenue.

PROVINCE OF ONTARIO

113 DISTRICT OF HAMILTON EAST

Enumeration Area

CITY OF HAMILTON (Urban)

WARD 2 (con.)

- Polling Division No. 50:-Comprising the area bounded as follows: On the North by Main Street; on the South by Stinson Street; on the East by Ontario Avenue; and on the West by Erie Avenue. Polling Division No. 51:-Comprising the area bounded as follows: On the North by Stinson Street; on the South by the Mountain Brow; on the East by Wentworth Street; and on the West by Blythe Street to the south end thereof, thence southerly to the Mountain Erow. Polling Division No. 52:-Comprising the area bounded as follows: On the North by the Mountain Brow, from Wentworth to Wellington Streets; on the South by Concession Street; on the East by Wentworth Street; and on the West by Wellington Street.
- 24 Polling Division No. 53:-Comprising the area bounded as follows: On the North by King Street; on the South by Main Street; on the East by Tisdale Street, and on the West by Victoria Avenue. Polling Division No. 54:-Comprising the area bounded as follows: On the North by Main Street; on the South by Stinson Street; on the east by Erie Avenue; and on the West by Emerald Street.
- 25 Polling Division No. 55:-Comprising the area bounded as follows: On the North by Main Street; on the South by Stinson Street; on the East by Emerald Street; and on the East by Victoria Avenue. Polling Division No. 56:-Comprising the area bounded as follows: On the North by Stinson Street; on the South by the Mountain Brow; on the East by Blythe Street to the southerly end thereof, thence in a straight line southerly to the Mountain Brow; and on the West by Wellington Street to the southerly end thereof and continuing in a straight line southerly to the Mountain Brow.
- 26 Polling Division No. 57:-Comprising the area bounded as follows: On the North by King Street; on the South by Stinson Street; on the East by Victoria Avenue; and on the West by West Avenue. Polling Division No. 58:-Comprising the area bounded as follows: On the North by King Street; on the South by Stinson Street; on the East by West Avenue; and on the West by Wellington Street.

WARD No. 6

27 Polling Division No. 59:-Comprising the area bounded as follows: On the North by Wilson Street; on the South by King Street; on the East by Victoria Avenue; and on the West by Wellington Street. Polling Division No. 60:-Comprising the area bounded as follows: On the North by Wilson Street; on the South by King Street; on the East by Emerald Street; and on the West by Victoria Avenue.

(6)

PROVINCE OF ONTARIO

113 DISTRICT OF HAMILTON EAST

Enumeration Area				
	CITY	OF	HAMILTON	(Urban)

WARD No. 6 (con.)

- 28
- Polling Division No. 61:-Comprising the area bounded as follows: On the North by Wilson Street; on the South by King Street; on the East by Steven Street; and on the West by Emerald Street. Polling Division No. 62:-Comprising the area bounded as follows: On the North by Nightingale Street; on the South by King Street; on the East by Wentworth Street; and on the West by Steven Street.
- 29 Polling Division No. 63:-Comprising the area bounded as follows: On the North by Cannon Street; on the South by Wilson Street; on the East by Victoria Avenue and on the West by Wellington Street. Polling Division No. 68:-Comprising the area bounded as follows: On the North by Robert Street; on the South by Cannon Street; on the East by Victoria Avenue; and on the West by Wellington Street.
- 30 Polling Division No. 64:-Comprising the area bounded as follows: On the North by Cannon Street; on the South by Wilson Street; on the East by Emerald Street; and on the West by Victoria Avenue. Polling Division No. 65:-Comprising the area bounded as follows: On the North by Cannon Street; on the South by Wilson Street; on the East by Steven Street; and on the West by Emerald Street.
- 31 Polling Division No. 66:-Comprising the area bounded as follows: On the North by Cannon Street; on the South by Nightingale Street; on the East by Ashley Street; and on the West by Steven Street. Polling Division No. 67:-Comprising the area bounded as follows: On the North by Cannon Street; on the South by Nightingale Street; on the East by Wentworth Street; and on the west by Ashley Street.
- 32 Polling Division No. 69:-Comprising the area bounded as follows: On the North by Barton Street; on the South by Robert Street; on the East by Victoria Avenue; and on the West by Wellington Street. Polling Division No. 70:-Comprising the area bounded as follows: On the North by Barton Street; on the South by Cannon Street; on the East by East Avenue; and on the West by Victoria Avenue.

PROVINCE OF ONTARIO

113 DISTRICT OF HAMILTON EAST

Enumeration Area

CITY OF HAMILTON (Urban)

WARD No. 6 (con.)

- 33 Polling Division No. 71:-Comprising the area bounded as follows: On the North by Barton Street; on the South by Cannon Street; on the East by Emerald Street; and on the West by East Avenue. Polling Division No. 72:-Comprising the area bounded as follows: On the North by Barton Street; on the south by Cannon Street; on the East by Oak Avenue; and on the West by Emerald Street. Polling Division No. 73:-Comprising the area bounded as follows: On the North by Barton Street; on the South by Cannon Street; on the North by Barton Street; on the South by Cannon Street; on the North by Barton Street; on the South by Cannon Street; on the East by Smith Avenue and on the West by Oak Avenue.
- 34 Polling Division No. 74:-Comprising the area bounded as follows: On the North by Barton Street; on the South by Cannon Street; on the East by Leeming Street; and on the West by Smith Avenue. Polling Division No. 75:-Comprising the area bounded as follows: On the North by Barton Street; on the South by Cannon Street; on the East by Wentworth Street; and on the West by Leeming Street.
- 35 Polling Division No. 76:-Comprising the area bounded as follows: On the North by the C.N.Ry; on the South by Barton Street; on the East by Victoria Avenue; and on the West by Wellington Street. Polling Division No. 77:-Comprising the area bounded as follows: On the North by the C.N.Ry.; on the South by Barton Street; on the East by Emerald Street; and on the west by Victoria Avenue.
- 36 Polling Division No. 78:-Comprising the area bounded as follows: On the North by the C.N.R.; on the South by Barton Street; on the East by Oak Avenue; and on the West by Emerald Street. Polling Division No. 79:-Comprising the area bounded as follows: On the North by C.N.R.; on the South by Barton Street; on the East by Cheever Street; and on the West by Oak Avenue.
- 37 Polling Division No. 80:-Comprising the area bounded as follows: On the North by C.N.R., on the South by Barton Street; on the East by William Street; and on the West by Cheever Street. Polling Division No. 81:-Comprising the area bounded as follows: On the North by C.N.R.; on the South by Barton Street; on the East by Wentworth Street; and on the West by William Street.

PROVINCE OF ONTARIO

113 DISTRICT OF HAMILTON EAST

Enumeration Area

CITY OF HAMILTON (Urban)

WARD No. 6 (con.)

38

42

- Polling Division No. 82:-Comprising the area bounded as follows: On the North by Burlington Bay; on the South by C.N.R.; on the East by Emerald Street; and on the West by Wellington Street. Polling Division No. 83:-Comprising the area bounded as follows: On the North by Francis Street; on the South by the C.N.R.; on the East by Douglas Street; and on the West by Emerald Street.
- Polling Division No. 84:-Comprising the area bounded as follows:
 On the North by Francis Street; on the South by C.N.R.; on the East by Cheever Street; and on the West by Douglas Street.
 Polling Division No. 85:-Comprising the area bounded as follows:
 On the North by Mars Avenue; on the South by C.N.R.; on the east by Wentworth Street; and on the West by Cheever Street.
- 40 Polling Division No. 86:-Comprising the area bounded as follows: On the North by Burlington Bay; on the South by Francis Street, from Emerald to Cheever Street, and by Mars Avenue from Cheever Street to Wentworth Street; on the East by Wentworth Street, from Burlington Bay to Mars Avenue and by Cheever Street, from Mars Avenue to Francis Street; and on the West by Emerald Street.

WARD No. 7

- 41 Polling Division No. 87:-Comprising the area bounded as follows: On the North by Cannon Street; on the South by King Street; on the East by Sanford Avenue; and on the West by Wentworth Street. Polling Division No. 94:-Comprising the area bounded as follows: On the North by Huron Street; on the South by Cannon Street; on the east by Sanford Avenue; and on the West by Wentworth Street.
 - Polling Division No. 88:-Comprising the area bounded as follows: On the North by Wilson Street; on the South by King Street; on the East by Fairleigh Avenue; and on the West by Sanford Avenue. Polling Division No. 89:-Comprising the area bounded as follows: On the North by Wilson Street; on the South by King Street; on the East by Gibson Avenue; and on the West by Fairleigh Avenue. Polling Division No. 90:-Comprising the area bounded as follows: On the North by Wilson Street; on the South by King Street; on the East by Gibson Avenue; and on the West by Fairleigh Avenue. Polling Division No. 90:-Comprising the area bounded as follows: On the North by Wilson Street; on the South by King Street; on the East by Sherman Avenue; and on the West by Gibson Avenue.

PROVINCE OF ONTARIO

113 DISTRICT OF HAMILTON EAST

Enumeration Area

CITY OF HAMILTON (Urban)

WARD No. 7 (con.)

- 43 Polling Division No. 91:-Comprising the area bounded as follows: On the North by Cannon Street; on the South by Wilson Street; on the East by Hazel Avenue; and on the West by Sanford Avenue. Polling Division No. 92:-Comprising the area bounded as follows: On the North by Cannon Street; on the South by Wilson Street; on the East by Chestnut Avenue and on the West by Hazel Avenue. Polling Division No. 93:-Comprising the area bounded as follows: On the North by Cannon Street; on the South by Wilson Street; On the North by Cannon Street; on the South by Wilson Street; On the North by Cannon Street; on the South by Wilson Street; on the East by Sherman Avenue; and on the West by Chestnut Avenue.
- 44 Polling Division No. 95:-Comprising the area bounded as follows: On the North by Harvey Street; and the continuation thereof easterly in a straight line to Birch Avenue; on the South by Cannon Street; on the East by Birch Avenue, and on the West by Sanford Avenue. Polling Division No. 96:-Comprising the area bounded as follows: On the North by Huron Street and the continuation thereof easterly in a straight line to Birch Avenue; on the South by Harvey Street and the continuation thereof easterly in a straight line to Birch Avenue; on the East by Birch Avenue; and on the West by Sanford Avenue.
- 45 Polling Division No. 97:-Comprising the area bounded as follows: On the North by Barton Street; on the South by Cannon Street; on the East by Gibson Avenue; and on the West by Birch Avenue Polling Division No. 98:-Comprising the **area** bounded as follows; On the North by Barton Street; on the South by Cannon Street, on the East by Chestnut Avenue; and on the West by Gibson Avenue.
- 46 Polling Division No. 99:-Comprising the area bounded as follows: On the North by Barton Street; on the South by Cannon Street; on the East by Kinrade Avenue; and on the West by Chestnut Avenue. Polling Division No. 100:-Comprising the area bounded as follows: On the North by Barton Street; on the South by Cannon Street; on the East by Sherman Avenue; and on the West by Kinrade Avenue.
- 47 Polling Division No. 101:-Comprising the area bounded as follows: On the North by Barton Street; on the South by Huron Street; on the East by Minto Avenue; and on the West by Wentworth Street. Polling Division No. 102:-Comprising the area bounded as follows: On the North by Barton Streets on the South by Huron Street; on the East by Birch Avenue; and on the West by Minto Avenue.

(10)

PROVINCE OF ONTARIO

113 DISTRICT OF HAMILTON EAST

Enumeration	
Area	

CITY OF HAMILTON (Urban)

WARD No. 7 (con.)

48

- Polling Division No. 103:-Comprising the area bounded as follows: On the North by the C.N.R.; on the South by Barton Street; on the East by Fullerton Avenue; to the end thereof and thence in a straight line northerly to the C.N.R.; on the West by Wentworth Street. Polling Division No. 106:-Comprising the area bounded as follows: On the North by Brant Street; on the South by the C.N.R.; on the East by Hillyard Street, from Brant Street to the southerly end thereof, and thence in a straight line to the C.N.R.; and on the West by Wentworth Street.
- 49 Polling Division No. 104:-Comprising the area bounded as follows: On the North by the C.N.R.; on the South by Barton Street; on the East by Gibson Avenue; on the West by Fullerton Avenue, to the northerly end thereof and thence in a straight line to the C.N.R. Polling Division No. 105:-Comprising the area bounded as follows: On the North by the C.N.R.; on the South by Barton Street; on the East by Sherman Avenue; and on the West by Gibson Avenue.
- 50 Polling Division No. 107:-Comprising the area bounded as follows:-On the North by Burlington Street; on the South by Brant Street; on the East by Hillyard Street; and on the West by Wentworth Street. Polling Division No. 108:-Comprising the area bounded as follows: On the North by Burlington Bay; on the South by Burlington Street; on the East by the continuation of Sherman Avenue northerly in a straight line from Burlington Street to Burlington Bay; and on the West by Wentworth Street from Burlington Street to Burlington Bay.
- 51 Polling Division No. 109:-Comprising the area bounded as follows: On the North by Burlington Street; on the South by the C.N.R.; on the East by Sherman Avenue; and on the West by HL lyard Street, from Burlington Street to the South end thereof, thence in a straight line southerly to C.N.R.
- 52 Polling Division No. 110:-Comprising the area bounded as follows: On the North by Cannon Street; on the South by King Street; on the East by Barnesdale Avenue; and on the West by Sherman Avenue. Polling Division No. 111:-Comprising the area bounded as follows: On the North by Somerset Avenue; on the South by King Street; on the East by Lottridge Street; and on the West by Barnesdale Avenue.

(11)

PROVINCE OF ONTARIO

113 DISTRICT OF HAMILTON EAST

Enumeration Area

CITY OF HAMILTON (Urban)

WARD No. 7 (con.)

- 53 Polling Division No. 112:-Comprising the area bounded as follows: On the North by Somerset Avenue; on the South by Cannon Street; on the East by Barnesdale Avenue; and on the West by Sherman Avenue; Polling Division No. 113:-Comprising the area bounded as follows: On the North by Rosemont Avenue; on the South by Somerset Avenue; on the East by Barnesdale Avenue; and on the West by Sherman Avenue. Polling Division No. 114:-Comprising the area bounded as follows: On the North by Beechwood Avenue; on the South by Rosemont Avenue; on the East by Barnesdale Avenue; and on the West by Sherman Avenue.
- 54 Polling Division No. 115:-Comprising the area bounded as follows: On the North by Beechwood Avenue; on the South by Somerset Avenue; on the East by Lottridge Street; and on the West by Barnesdale Avenue. Polling Division No. 116:-Comprising the area bounded as follows: On the North by Barton Street; on the South by Beechwood Avenue; on the East by Lottridge Street; and on the West by Sherman Avenue.
- 55 Polling Division No. 117:-Comprising the area bounded as follows: On the North by Clinton Street; on the South by Barton Street; on the East by Barnesdale Avenue; and on the West by Sherman Avenue. Polling Division No. 118:-Comprising the area bounded as follows: On the North by Clinton Street; on the South by Barton Street; on the East by Lottridge Street; and on the West by Barnesdale Avenue.
- 56 Polling Division No. 119:-Comprising the area bounded as follows: On the North by Barton Street; on the South by King Street; on the East by Balsam Avenue and on the West by Lottridge Street. Polling Division No. 120:-Comprising the area bounded as follows: On the North by Barton Street; on the South by Cannon Street; on the East by Gage Avenue; and on the West by Balsam Avenue. Polling Division No. 124:-Comprising the area bounded as follows: On the North by Cannon Street; on the South by King Street; on the North by Cannon Street; on the South by King Street; on the East by Gage Avenue; and on the West by Balsam Avenue.

(12)

PROVINCE OF ONTARIO

113 DISTRICT OF HAMILTON EAST

Enumeration • Area

CITY OF HAMILTON (Urban)

WARD No. 7 (con.)

57

Polling Division No. 121:-Comprising the area bounded as follows: On the North by Biggar Avenue, from Sherman Avenue to Lottridge Street, and by Beach Road from Lottridge Street to Gage Avenue; on the South by Clinton Street, from Sherman Avenue to Lottridge Street and by Barton Street from Lottridge Street to Gage Avenue; on the East by Gage Avenue; and on the West by Lottridge Street from Barton Street to Clinton Street, and by Sherman Avenue from Clinton Street to Biggar Avenue.

58 Polling Division No. 122:-Comprising the area bounded as follows: On the North by Burlington Bay: on the South by Biggar Avenue, from Sherman Avenue to Lottridge Street; and by Beach Road from Lottridge Street to Birmingham Street; on the East by Bermingham Street from Beach Road to Gage Avenue and thence in a straight line northerly to Burlington Bay; and on the West by Sherman Avenue from Biggar Avenue to Burlington Street, thence in a straight line to Burlington Bay. Polling Division No. 123:-Comprising the area bounded as follows: On the North by the intersection of Bermingham Street and Gage Avenue; on the South by Beach Road; on the East by Gage Avenue; and on the West by Bermingham Street.

WARD No. 8

59

60

Polling Division No. 125:-Comprising the area bounded as follows: On the North by Highland Avenue; and on the South by King Street; on the East by East Bend Avenue; and on the West by Gage Avenue. Polling Division No. 126n:-Comprising the area bounded as follows: On the North by Highland Avenue; from East Bend Avenue to T.H.& B. Spur Line, thence in a straight line easterly to Glendale Avenue; on the South by King Street; on the East by Glendale Avenue; and on the West by East Bend Avenue.

Polling Division No. 127:-Comprising the area bounded as follows: On the North by Cannon Street; on the South by Highland Avenue; on the East by Glendale Avenue and on the West by Gage Avenue. Polling Division No. 128:-Comprising the area bounded as follows: On the North by Primrose Avenue; on the South by Cannon Street; on the East by Glendale Avenue; and on the West by Gage Avenue.

PROVINCE OF ONTARIO

113 DISTRICT OF HAMILTON EAST

Enumeration Area

CITY OF HAMILTON (Urban)

WARD No. 8 (con.)

- 61 Polling Division No. 129:-Comprising the area bounded as follows: On the North by Rowe Street; on the South by Primrose Avenue; on the East by Glendale Avenue; on the West by Gage Avenue. Polling Division No. 130:-Comprising the area bounded as follows: On the North by Barton Street; on the South by Rowe Street; on the East by Glendale Avenue; and on the West by Gage Avenue.
- 62 Polling Division No. 131:-Comprising the area bounded as follows: On the North by Barton Street; on the South by Primrose Avenue; from Glendale Avenue to Belview Avenue and by Beck Street from Belview Avenue to Belmont Avenue, and by Campbell Avenue from Belmont Avenue to Kensington Avenue; on the East by Kensington Avenue, from Barton Street to Campbell Avenue, and by Belmont Avenue from Campbell Avenue to Beck Street; and on the West by Glendale Avenue.
- 63 Polling Division No. 132:-Comprising the area bounded as follows: On the North by the C.N.R.; on the South by Barton Street; on the East by Cavell Avenue, from Barton Street to Linden Street, thence in a straight line to the C.N.R.; on the West by Gage Avenue. Polling Division No. 133:-Comprising the area bounded as follows: On the North by the C.N.R.; on the South by Barton Street; on the East by Rosslyn Avenue; and on the west by Cavell Avenue; from Barton Street to the North end thereof, and thence in a straight line to the C.N.R.
- 64 Polling Division Nos. 134 and 135:-Comprising the area bounded as follows: On the North by Burlington Bay; on the South by the C.N.R., from Gage Avenue to Rowanwood Street, and by Gertrude Street from Rowanwood Street to Depew Street; on the East by Rowanwood Street from C.N.R., to Gertrude Street, and by Depew Street from Gertrude Street to Burlington Bay; and on the West by Gage Avenue. Polling Division No. 136:-Comprising the area bounded as follows: On the North by Burlington Bay and by Gertrude Street from Rowanwood Street to Depew Street; on the South by the C.N.R.; on the East by Ottawa Street; and on the West by Rowanwood Avenue from C.N.R. to Gertrude Street, and by Depew Street from Gertrude Street to the north end.

(14)

PROVINCE OF ONTARIO

113 DISTRICT OF HAMILTON EAST

Enumeration
Area

CITY OF HAMILTON (Urban)

WARD No. 8 (con.)

- 65
- Polling Division No. 137:-Comprising the area bounded as follows: On the North by the C.N.R.; on the South by Craigmiller Avenue; on the East by Ottawa Street; and on the West by Rosslyn Avenue. Polling Division No. 138:-Comprising the area bounded as follows: On the North by Craigmiller Avenue; on the South by Barton Street; on the East by Ottawa Street; and on the West by Rosslyn Avenue.
- 66 Polling Division No. 139:-Comprising the area bounded as follows: On the North by Barton Street; on the South by Campbell Avenue; on the East by Balmoral Avenue; and on the West by Kensington Avenue. Folling Division No. 140:-Comprising the area bounded as follows: On the North by Barton Street; on the South by Campbell Avenue; on the East by Ottawa Street; and on the West by Balmoral Avenue.
- 67 Polling Division No. 141:-Comprising the area bounded as follows: On the North by Primrose Street, from Glendale Avenue to Belview Avenue, and by Beck Street from Belview Avenue to Belmont Avenue, and by Campbell Avenue from Belmont Avenue to Kensington Avenue; on the South by Cannon Street; on the East by Kensington Avenue; and on the West by Glendale Avenue from Cannon Street to Primrose Avenue and by Belview Avenue from Primrose Avenue to Beck Street and by Belmont Avenue from Beck Street to Campbell Avenue.
- 68 Polling Division No. 142:-Comprising the area bounded as follows: On the North by Campbell Avenue; on the South by Cannon Street; on the East by Balmoral Avenue; and on the West by Kensington Avenue. Polling Division No. 143:-Comprising the area bounded as follows: On the North by Campbell Avenue; on the South by Cannon Street; on the East by Ottawa Street; and on the West by Balmoral Avenue.
- 69 Polling Division No. 144:-Comprising the area bounded as follows: On the North by Cannon Street; on the South by King Street; on the East by Belview Avenue; and on the West by Glendale Avenue. Polling Division No. 145:-Comprising the area bounded as follows: On the North by Roxborough Avenue; on the South by King Street; on the East by Belmont Avenue; and on the West by Belview Avenue.

PROVINCE OF ONTARIO

113 DISTRICT OF HAMILTON EAST

Enumeration Area

CITY OF HAMILTON (Urban)

WARD No. 8 (con.)

- 70 Polling Division No. 146:-Comprising the area bounded as follows: On the North by Cannon Street; on the South by Roxborough Avenue; on the East by Kensington Avenue; and on the West by Belview Avenue. Polling Division No. 147:-Compring the area bounded as follows: On the North by Roxborough Avenue; on the South by King Street; on the East by Kensington Avenue; and on the West by Belmont Avenue. Polling Division No. 148:-Comprising the area bounded as follows: On the North by Roxborough Avenue; on the South by Main Street; on the East by Rosslyn Avenue; and on the West by Kensington Avenue.
- 71 Polling Division No. 149:-Comprising the area bounded as follows: On the North by Dunsmure Avenue; on the South by Main Street; on the East by Ottawa Street; and on the West by Rosslyn Avenue. Polling Division No. 152:-Comprising the area bounded as follows: On the North by Cannon Street; on the South by Dunsmure Avenue; on the East by Ottawa Street; and on the West by Grosvenor Avenue.
- 72 Polling Division No. 150:-Comprising the area bounded as follows: On the North by Roxborough Avenue; on the South by Dunsmure Avenue; on the East by Grosvenor Avenue and on the West by Rosslyn Avenue. Polling Division No. 151:-Comprising the area bounded as follows: On the North by Cannon Street; on the South by Roxborough Avenue; on the East by Grosvenor Avenue; and on the West by Kensington Avenue.

PROVINCE OF ONTARIO

114. DISTRICT OF HAMILTON WEST

Enumeration Area

5

WARD NO. 2

- Polling Division ho. Les comprising the area bounded as follows: On the north by King Street, on the south by Main Street; on the south by Main Street; on the west by Ferguson Avenue. Folling Division No. 2.- Comprising the area bounded as follows: On the north by Main Street; on the south by Hunt'er Street; on the east' by Wellington Street; on the west by Ferguson Avenue.
- Polling Division No. 3.- Comprising the area bounded as, follows: On the north by Hunter Street; on the south by Young Street; on the east by Wellington Street; on the west by Ferguson Avenue; Polling Division No. 4.- Comprising the area bounded as follows: On the north by found Street; on the south by the North side of Concession Street; On the east by Wellington Street; on the west by Ferguson Avenue to the south end thereof; thence southerly in the same direct line to the north side of Concession Street.
- Polling Division No. 5.- Comprising the area bounded as follows: On the north by King Street; on the south by Jackson Street; on the east by Forguson Avenue; on the west by Catharine Street. Polling Division No. 6.- Comprising the area bounded as follows: On the north by Jackson Street; on the south by Munter Street; on the east by Ferguson Ave.; on the west b' Catharine Street.
- 4 Polling Division No. 7.- Comprising the area bounded as follows: On the north by Hunter Street; on the south by Augusta Street; on the east by Ferguson Avenue; on the west by Catharine Street. Polling Division No. 8.- Comprising the area bounded as follows: On the North by Augusta Street; on the south by Young Street; on the east by Ferguson Avenue; on the west by Catharine Street.
 - Polling Division No. 9 Comprising the area bounded as follows: On the north by Young Street; on the south by Forest Avenue; on the east by Ferguson Avenue, on the west by Catharine Street. Polling Division No. 10.- Comprising the area bounded as follows: On the north by Forest Avenue; on the south by the North side of Concession Street and Strongman's Road; on the east by Ferguson-Avenue, to the south and thereof, thence southerly in the same direct line to the North side of Concession Street; on the 1. St by Catharine Street to the south and thereof thence southerly in the same direct line to the North side of Strongman's Hoad
- 6 Polling Division No. 11.- Comprising the area bounded as follows: on the North by King Street; on the south by Hunter Street from Catharine Street to Hughson Street and by Jackson Street from Hughson Street to James Street; on the east by Catharine Street; on the west by James Street from King Street to Jackson Street and Hughson Street from Jackson Street to Hunter Street. Polling Division No. 15.- Comprising the area bounded as follows: on the north by Jackson Street; on the south by Young Street; on the east by Hughson Street; on the west by James Street.

PROVINCE OF ONTARIO

(2)

114. DISTRICT OF HAMILTON WEST

Enumeration

Area

- 7 Polling Division No. 12 Comprising the area bounded as follows: On the north by Hunter Street; on the south by Augusta Street; on the east by Catharine Street; on the west by Hughson Street. Polling Division No. 13.- Comprising the area bounded as follows: On the North by Augusta Street on the south by Forest Avenue; on the east by Catharine Street; on the west by Hughson Street. Polling Division No. 14.- Comprising the area bounded as follows: On the east by Catharine Street; on the south east follows: On the north by Forest Avenue; on the south by the North side of Concession Street; on the east by Catharine Street to the south and thereof thence southerly in the same direct line to the north side of Strongman's Road; on the west by Hughson Street, to the North side of Strongman's Road.
- 8 Polling Division No. 16.- Comprising the area bounded as follows: On the north by Duke Street from MacNab Street to James Street and by Young Street from James Street to Hughson St., on the south by the North side of the Barton and Glanford Road and the south side of Claremont Drive; on the east by Hughson Street to the south and thereof, thence southerly in the same direct line to the north side of the Barton and Glanford Road where intersected by Strongman's Road; on the west by MacNab Street to the south and thereof, thence southerly, in the same direct line to the North side of Claremont Drive. Polling Division No. 18.- Comprising the area bounded as follows: On the North by Main Street; on the south by Duke Street; on the east by James Street; on the west by MacNab Street.
- 9 Polling Division No. 17.- Comprising the area bounded as follows: On the north by King Street from James Street to Parke Street; on the south by Main Street from James Street to MacNab Street, and by Jackson Street from MacNab Street to Park Street; on the east by James Street from King Street to Main Street and by MacNab Street from Main Street to Jackson Street; on the west by Park Street from King Street to Jackson Street. Polling Division No. 19.- Comprising the area bounded as follows: On the north by King Street; on the south by Jackson Street; on the east by Park Street; on the south by Jackson Street; on the east by Park Street; on the south by Jackson Street; on the east by Park Street; on the south by Jackson Street; on the east by Park Street; on the south by Jackson Street; on the east by Park Street; on the south by Jackson Street; on the east by Park Street; on the south by Jackson Street; on the east by Park Street; on the west by Bay Street.
- 10 Polling Division No. 20.- Comprising the area bounded as follows: On the north by Jackson Street; on the south by Robinson Street; on the east by MacNab Street; on the west by Park Street. Polling Division No. 21.-Comprising the area bounded as follows: On the north by Jackson Street; on the south by Robinson Street; on the east by Park Street; on the west by Bay Street. Polling Division No. 22.- Comprising the area bounded as follows: On the north by Robinson Street; on the south by Herkimer Street; on the east by MacNab Street; on the west by Bay Street. Polling Division No. 23.- Comprising the area bounded as follows: On the north by Herkimer Street; on the south by the North side of Claremont Drive; on the east by MacNab Street; on the west by Bay Street and the production thereof southerly to the North side of Claremont Drive.

PROVINCE OF ONTARIO

(3)

114. DISTRICT OF HAMILTON WEST

Enumeration	
Area	

WARD NO. 3

- 11 Polling Division No. 24.- Comprising the area bounded as follows: On the north by King Street; on the south by Jackson Street; on the east by Bay Street; on the west by Caroline Street. Polling Division No. 25.-Comprising the area bounded as follows: On the north by King Street; on the south by Jackson Street; on the east by Carole Street; on the west by Hess Street.
- 12 Polling Division No. 26.- Comprising the area bounded as follows: On the north by Jackson Street; on the south by Duke Street; on the east by Bay Street; on the west by Caroline Street. Polling Division No. 27.- Comprising the area bounded as follows: On the north by Jackson Street; on the south by Duke Street; on the east by Caroline Street; on the west by Hess Street.
- 13 Polling Division No. 28.- Comprising the area bounded as follows: On the north by Duke Street; on the south by Charlton Ave.; on the west by Caroline Street; on the east by Bay Street. Polling Division No. 29.- Comprising the area bounded as follows: On the north by Duke Street; on the south by Charlton Ave. on the east by Caroline Street; on the west by Hess Street.
- 14 Polling Division No. 30.- Comprising the area bounded as follows: On the north by Charlton Ave. on the south by Markland Street; on the east by Bay Street; on the west by Caroline Street. Polling Division No. 31.-Comprising the area bounded as follows: On the north by Charlton Avenue; on the south by Markland Street; on the east by Caroline Street, on the west by Hess Street.
- Polling Division No. 32 .- Comprising the area bounded as follows: On the 15 north by Markland Street; on the south by the City Limits; on the east by Bay Street to south and thereof, thence southerly in the same direct line to Claremont Drive; on the west by Caroline Street and Ravenscliffe Avenue to south and of west crescent Ravenscliffe Avenue, thence in the same direct line to the City Limits. Polling Division No. 33.- Comprising the area bounded as follows: On the north by Markland Street from Caroline Street to Hess Street and by Aberdeen Avenue from Hess Street to Queen Street; on the south by the City Limits; on the east by Caroline Street from Markland Street to Aberdeen Avenue and by Ravenscliffe Avenue from Aberdeen Avenue to the south end of the west crescent of Ravenscliffe Avenue, thence southerly in the same direct line to the City Limits; on the west by Hess Street; from Markland Street to Aberdeen Avenue and by Queen Street from Aberdeen Avenue to the south end thereof, thence in the same direct line to the City Limits.

PROVINCE OF ONTARIO

(4)

114. DISTRICT OF HAMILTON WEST

Enumeration

Area

- 16 Polling Division No. 34.- Comprising the area bounded as follows: On the north by King Street; on the south by Jackson Street; on the east by Hess Street; on the west by Ray Street. Polling Division No. 35.- Comprising the area bounded as follows: On the north by Jackson Street; on the south by Duke Street; on the east by Hess Street; on the west by Queen Street. Polling Division No. 36.- Comprising the area bounded as follows: On the north by Duke Street; on the south by Markland Street; on the east by Hess Street; on the east by Hess Street; on the east by Hess Street; on the south by Duke Street; on the south by Markland Street; on the east by Hess Street; on the west by Queen Street.
- 17 Polling Division No. 37.- Comprising the area bounded as follows: On the north by King Street; on the south by Main Street; on the east by Ray Street; on the west by Pearl Street. Polling Division No. 38.- Comprising the area bounded as follows: On the north by King Street; on the south by Main Street; on the east by Pearl Street; on the west by Locks Street.
- 18 Polling Division No. 39.- Comprising the area bounded as follows: On the north by Main Street; on the south by Jackson Street; on the east by Ray Street; on the west by Locke Street. Polling Division No. 40.- Comprising the area bounded as follows: On the north by Jackson Street; on the south by Canada Street; on the east by Queen Street; on the west by Locke Street. Polling Division No. 41.- Comprising the area bounded as follows: On the north by Ganada Street; on the south by Hunter Street; on the east by Queen Street; on the east by Queen Street; on the east by Queen Street; on the south by Canada Street; on the south by Hunter Street; on the east by Queen Street; on the west by Locke Street.
- 19 Polling Division No. 42.- Comprising the area bounded as follows: On the north by Hunter Street; on the south by Bold Street; on the east by Queen Street; on the west by Locke Street. Polling Division No. 43.- Comprising the area bounded as follows: On the north by Bold Street; on the south by Charlton Avenue; on the east by Queen Street; on the west by easterly line of Ray Street produced to Charlton Ave. Polling Division No. 44.-Comprising the area bounded as follows: On the north by Bold Street; on the south by Charlton Avenue; on the east by the easterly line of Ray Street produced to Charlton Avenue; on the west by Locke Street.
- 20 Polling Division No. 45.- Comprising the area bounded as follows: On the north by Charlton Avenue; on the south by Stanley Avenue; on the east by Queen Street; on the west by Kent Street. Polling Division No. 46.-Comprising the area bounded as follows: On the north by Charlton Avenue; on the south by Stanley Avenue; on the east by Kent Street; on the west by Locke Street.
- 21 Polling Division No. 47.- Comprising the area bounded as follows: On the north by Stanley Avenue, from Kent Street to Queen Street and by Markland Street from Queen Street to Hess Street; on the south by Aberdeen Avenue; on the east by Queen from Stanley Avenue to Markland and by Hoss Street from Markland Street to Aberdeen Avenue; on the west by Kent Street. Polling Division No. 48.- Comprising the area bounded as follows: On the north by Stanley Avenue; on the south by Aberdeen Avenue; on the east by Kent Street; on the west by Locke Street.

PROVINCE OF ONTARIO

114. DISTRICT OF HAMILTON WEST

Enumeration

Area

- 22 Polling Division No. 49.- Comprising the area bounded as follows: On the north by Aberdeen Avenue; on the south by the City Limits; on the east by Queen Street; on the west by Kent Street from Aberdeen Avenue to the south end of the Street, thence in the same direct line to the City Limits. Polling Division No. 50.- Comprising the area bounded as follows: On the north by Aberdeen Avenue; on the south by the City Limits; on the east by Kent Street to the south end thereof, thence in the same direct line to the to the City Limits; on the west by Mountain Avenue.
- Polling Division No. 51.- Comprising the area bounded as follows: On the north by King Street; on the south by Main Street; on the east by Locke Street; on the west by Strathcona Avenue. Polling Division No. 52.- Comprising the area bounded as follows: On the north by King Street; on the south by Main Street; on the east by Strathcona Avenue; on the west by Now Street. Folling Division No. 53.- Comprising the area bounded as follows: On the south by Main Street; on the west by Now Street. Folling Division No. 53.- Comprising the area bounded as follows: On the north by King Street; on the south by Main Street; on t
- 24 Polling Division No. 54.- Comprising the area bounded as follows: On the north by Main Street; on the south by Canada Street; on the east by Locke Street on the west by Poulette Street. Polling Division No. 55.- Comprising the area bounded as follows: On the north by Main Street; on the south by Canada Street to the west end thereof, thence westerly in the same direct line to Main Street; on the east by Poulette Street; on the west by Main Street.
- 25 Polling Division No. 56.- Comprising the area bounded as follows: On the north by Canada Street; on the south by Melbourne Street; on the east by Locke Street; on the west by Poulette Street. Polling Division No. 57.-Comprising the area bounded as follows: On the north by Canada Street to the west end thereof, thence westerly in the same direct line to Main Street; on the south by Melbourne Street to the west end thereof, thence westerly to Paradise Road; on the east by Poulette Street; on the west by Main Street and City Limits.
- 26 Polling Division No. 58.- Comprising the area bounded as follows: On the north by Melbourne Street from Locke Street to Dundurn Street, thence in the same direct line to Paradise Road; on the south by Chatham Street from Locke Street to the end of the street, thence in the same direct line to the City Limits; on the east by Locke Street; on the west by Paradise Road. Polling Division No. 59.- Comprising the area bounded as follows: On the north by Chatham Street; to the west end thereof, thence westerly in the same direct line to Paradise Road; on the south by Charlton Avenue to the west end thereof, thence westerly in the same direct line to Paradise Road; on the east by Locke Street; on the west by Paradise Road.

PROVINCE OF ONTARIO

(6)

114. DISTRICT OF HAMILTON WEST

Enumeration Area

- 27 Polling Division No. 60.- Comprising the area bounded as follows: On the north by Charlton Avenue; on the south by Merkimer Street; on the east by Locke Street; on the west by Dundurn Street. Polling Division No. 61-Comprising the area bounded as follows: On the north by Herkimer Street; on the south by Stanley Avenue; on the east by Locke Street; on the west by Dundurn Street.
- 28 Folling Division No. 62.- Comprising the area bounded as follows: On the north by Stanley Avenue; on the south Homewood Avenue; on the east by Locke Street; on the west by Dundurn Street. Polling Division No. 63.- Comprising the area bounded as follows: On the north by Homewood Avenue; on the south by Aberdeen Avenue; on the east by Locke Street; on the west by Dundurn.
- Polling Division No. 64.- Comprising the area bounded as follows: On the north by Charlton Avenue to the west and thereof, thence westerly in the same direct line to Paradise Road; on the south by Stanley Avenue to the west and thereof, thence westerly to Paradise Road; on the east by Dundurn Street; on the west by Paradise Road. Polling Division No. 65.- Comprising the area bounded as follows: On the north by Stanley Avenue to the west end thereof, thence westerly in the same direct line to Paradise road; on the south by Aberdeen Avenue; on the east by Dundurn Street; on the west by Paradise Road.
- 30 Polling Division No. 66.- Comprising the area bounded as follows: On the north by Aberdeen Avenue; on the south by the City Limits; on the east by Mountain Avenue; on the west by Beulah Avenue to the south end thence southerly in the same direct line to the City Limits. Polling Division No. 67.- Comprising the area bounded as follows: On the north by Aberdeen Avenue; on the south by Orchard Hill and Glenside Avenue; on the east by Beulah Avenue on the west by Hyde Park Avenue.
- 31 Polling Division No. 68.- Comprising the area bounded as follows: On the north by Glenside Avenue and Orchard Hill Avenue; on the south by the City Limits; on the east by Beulah Avenue to the South end thereof, thence southerly in the same direct line to the City Limits; on the west by Hyde Park Avenue to the south end, thence southerly in the same direct line to the City Limits. Polling Division No. 69.- Comprising the area bounded as follows: On the north by Aberdeen Avenue; on the south by Glenside Avenue; on the East by Hyde Park Avenue; on the West by the City Limits. Polling Division No. 70.- Comprising the area bounded as follows: On the north by the South by the City Limits; on the east by Hyde Park Avenue, on the south by the City Limits; on the east by Hyde Park Avenue and on the west by the City Limits.

PROVINCE OF ONTARIO

(7)

114. DISTRICT OF HAMILTON WEST

Enumeration

- Area WARD NO. 4
- 32 Polling Division No. 71.- Comprising the area bounded as follows: On the north by Market Street; on the south by king Street; on the east by Bay Street; on the west by Hess Street. Polling Division No. 72.- Comprising the area bounded as follows: On the north by Napier from Hess Street to Caroline Street and by Cannon Street from Caroline to Bay Street; on the south by Market Street; on the east by Bay Street; on the west by Hess Street from Napier to Cannon Street. Polling Division No. 73.- Comprising the area bounded as follows: On the north by Caroline Street from Napier to Cannon Street. Polling Division No. 73.- Comprising the area bounded as follows: On the north by Cannon Street; on the south by Napier Street; on the south by Caroline Street; on the south by Napier Street; on the south by Cannon Street; on the south by Napier Street; on the south by Caroline Street; on the south by Napier Street; on the south by Caroline Street; on the south by Napier Street;
- 93 Polling Division No. 74.- Comprising the area bounded as follows: On the north by Mulberry Street and Mill Street; on the south by Cannon Street on the east by Bay Street; on the west by Hess Street from Cannon Street to Mill Street and by Caroline Street from Mill Street to Mulberry Street. Polling Division No. 75.- Comprising the area bounded as follows: On the north by Barton Street; on the south by Mulberry Street and by Caroline Street; on the east by Bay Street, from Barton to Mulberry Street and by Caroline Street from Mulberry Street and by Caroline Street from Mulberry Street to Mill Street; on the west by Hess Street; Polling Division No. 76.- Comprising the area bounded as follows: On the north by the Hamilton Harbour and the extension west in a direct line of Maccauley Street to the Hamilton Harbour on the south by Barton Street; on the east by Bay Street; on the west by Hess Street; on the east by Bay Street; on the west by Hess Street in a direct line of Maccauley Street to the Hamilton Harbour on the south by Barton Street; on the east by Bay Street; on the west by Hess Street and Hamilton Harbour.
- 34 Polling Division No. 77.- Comprising the area bounded as follows: On the north by Napier Street; on the south by King Street; on the east by Hess Street; on the west by Queen Street. Polling Division No. 78.- Comprising the area bounded as follows: On the north by Napier Street; on the south by King Street; on the east by Queen Street; on the west by Ray Street.
- 35 Polling Division No. 79.- Comprising the area bounded as follows: On the north by York Street; on the south by Napier Street; on the east by Hess Street; on the west by Ray Street. Polling Division No. 80.- Comprising the area bounded as follows: On the north by York Street; on the south by Peter Street; on the east by Ray Street; on the west by Pearl Street.
- 36 Polling Division No. 81.- Comprising the area bounded as follows: On the north by York Street; on the south by Peter Street; on the east by Pearl Street; on the west by Locke Street. Polling Division No. 82.- Comprising the area bounded as follows: On the north by Peter Street; on the south by Napier Street; on the east by Ray Street; on the west by Locke Street.
- 37 Polling Division No. 83.- Comprising the area bounded as follows: On the north by Napier Street; on the south by King Street; on the east by Ray Street; on the west by Locke Street. Polling Division No. 84.- Comprising the area bounded as follows: On the north by York Street; on the south by Florence Street; on the east by Locke Street; on the west by Strathcona Avenue.

CENSUS 1931 PROVINCE OF ONTARIO 114. DISTRICT OF HAMILTON WEST

Enumeration

Aree

38

39

40

41

42

Polling Division No. 85 - Comprising the area bounded as follows: On the north by York Street; on the south by Tom Street: on the east by Strathcona Ave.; on the west by Dundurn Street. Polling Division No. 56 - Comprising the area bounded as follows: On the north by Tom Street; on the south Lamoreux Street; on the east by Strathcona Avenue; on the west by Dundurn Street. Polling Division No. 87 - Comprising the area bounded as follows: On the north by Lamoureux Street; on the south by King Street; on the east by Strathcona Ave.; on the west by Dundurn Street. Polling Division No.88 - Comprising the area bounded as follows: On the north by Sunset Avenue to the west and thereof, thence westerly in the same direct line to Valley Street; on the south by King Street; on the east by Dundurn Street; on the west by Valley Street. Polling Division No. 89 - Comprising the area bounded as follows: On the north by Tom Street to the west end thereof, thence westerly in the same direct line to Valley Street; on the south by Sunset Street to west and thereof, thence westerly in the same direct line to Valley Street; on the east by Dundurn Street; on the west by Valley Street. Polling Division No. 90 - Comprising the area bounded as follows! On the north by Johas Street to the west end thereof, thende westerly in the same direct line to Velley Street; on the south by Tom Street to west end thereof, thence westerly in the same direct line to Valley Street; on the east by Dundurn Street; on the west by Valley Street.

Polling Division No. 91 - Comprising the sree bounded as follows: On the north by the north line of Jones Street produced westerly to Paradise Road; on the south by Main Street; on the east by Valley Street and Topo Grescent; on the west by Paradise Road.

- Polling Division No. 92 Comprising the area bounded as follows: On the north by Burlington Bay on the City Limits; on the south by York Street from Inchbury Street to Dundurn Street and by Jones Street to the west and thereof; thence westerly in the same direct line to Paradise Mosd; on the east by Inchbury Street to the north end thereof, thence northerly in the same direct line to Burlington Bey and by Dundurn Street from York Street to Jones Street; on the west by Paradise Boad, Longwood Boad and the City Limits.
- Polling Division No. 93 Comprising the area bounded as follows: On the north by Burlington Bay; on the south by York Street; on the east by Hess Street to the north end thereof, thence northerly in the same direct line to Burlington Bay; on the west by Queen Street to the north end thereof, thence northerly in the same direct line to Burlington Bay, Polling Division 40. 94 - Comprising the gree bounded as follows: On the north by Burlington Bay; on the south by York Street; on the east by Queen Street to the north end thereof. there northerly in the same direct line to the Burlington Bay; on the west by Oxford Street to the north end thereof, thence northerly in the same direct line to Burlington Bay. Polling Division No.95 -Comprising the area bounded as follows: On the north by Burlington Bay; on the south by York Street; on the east by Oxford Street to the north end thereof, thence northerly in the same direct line to Burlington Bay; on the west_by Locomotive Street, to the north end thereof, thence northerly in the same direct line to Burlington Bay.

(8

PROVINCE OF ONTARIO

114. DISTRICT OF HAMILTON WEST

Enumeration Area

- 43 Polling Division No. 96.- Comprising the area bounded as follows: On the north by Burlington Bay; on the south by York Street; on the east by Locomotive Street to the north end thereof, thence northerly in the same direct line to Burlington Bay; on the west by Magill Street to the north end thereof, thence northerly in the same direct line to Burlington Bay. Polling Division No. 97.- Comprising the area bounded as follows: On the north by Burlington Bay; on the south by York Street; on the east by Magill Street to the north end thereof, thence northerly in the same direct line to Burlington Bay; on the south by York Street; on the east by Magill Street to the north end thereof, thence northerly in the same direct line to Burlington Bay; on the west by Crooks Street to the north end thereof, thence northerly in the same direct, thence northerly in the same direct line to Burlington Bay; on the west by Crooks Street to the north end thereof, thence northerly in the same direct line to Burlington Bay.
- 44 Polling Division No. 98.- Comprising the area bounded as follows: On the north by Burlington Bay; on the south by York Street; on the east by Crooks Street to the north end thereof, thence northerly in the same direct line to Burlington Bay; on the west by Locke Street to the north end thereof, thence northerly in the same direct line to Burlington Bay. Polling Division No. 99.- Comprising the area bounded as follows: On the north by Burlington Bay; on the south by York Street; on the east by Locke Street to the north end thereof, thence northerly in the same direct line to Burlington Bay; on the south by York Street; on the east by Locke Street to the north end thereof, thence northerly in the same direct line to Burlington Bay; on the west by Inchbury Street to the north end thereof, thence northerly in the same direct line to Burlington Bay; on the same direct line to Burlington Bay.

WARD NO. 5

- 45 Polling Division No. 100.- Comprising the area bounded as follows: On the north by Market Street and Market Square; on the south by King Street; on the east by James Street; on the west by Bay Street. Polling Division No. 101-102. Comprising the area bounded as follows: On the north by Merrick Street; on the south by Market Street and Market Square; on the east by James Street; on the west by Bay Street. Polling Division No. 103.- Comprising the area bounded as follows: On the north by Merrick Street; on the west by Bay Street. Polling Division No. 103.- Comprising the area bounded as follows: On the north by Gore Street from Catharine to Hughson Street and by Rebecca Street from Hughson Street to James Street; on the south by King Street; on the east by Catharine Street; on the west by James Street from King Street to Rebecca Street; and by Hughson Street from Rebecca Street to Gore Street.
- 46 Polling Division No. 104.- Comprising the area bounded as follows: On the north by Vine Street; on the south by Merrick Street; on the east by James Street; on the west by Bay Street. Polling Division No. 105.- Comprising the area bounded as follows: On the north by Cannon Street; on the south by Vine Street; on the east by James Street; on the west by Bay Street.
- 47 Polling Division No. 106.- Comprising the area bounded as follows: On the north by Barton Street; on the south by Cannon Street; on the east by Park Street; on the west by Bay Street. Polling Division No. 107.- Comprising the area bounded as follows: On the north by Barton Street; on the south by Cannon Street; on the east by McNab Street; on the west by Park Street.

PROVINCE OF ONTARIO

(10)

114. DISTRICT OF HAMILTON WEST

Enumeration Area

- 48 Polling Division No. 108.- Comprising the area bounded as follows: On the north by Mulberry Street from MacNab Street to James Street and by Robert Street from James Street to Hughson Street; on the south by Cannon Street from MacNab Street to James Street and by Rebecca Street from James Street to Hughson Street; on the east by Hughson Street; on the west by MacNab Street from Mulberry Street to Cannon Street and by James Street from Cannon Street to Rebecca Street.
- 49 Polling Division No. 109.- Comprising the area bounded as follows: On the north by Barton Street; on the south by Mulberry Street; on the east by James Street; on the west by MacNab Street. Polling Division No. 110.-Comprising the area bounded as follows: On the north by Barton Street; on the south by Robert Street; on the east by Hughson Street; on the west by James Street.
- 50 Polling Division No. 111.- Comprising the area bounded as follows: On the north by Canadian National Railway; on the south by Barton Street; on the east by MacNab Street; on the west by Bay Street. Polling Division No. 112.- Comprising the area bounded as follows: On the north by Murray Street; on the south by Barton Street; on the east by Hughson Street; on the west by MacNab Street. Polling Division No. 113.- Comprising the area bounded as follows: On the north by Simcoe Street; on the south by Murray Street from Hughson Street to MacNab Street and by the C.N.R. tracks from MacNab Street to Bay Street; on the east by Hughson Street; on the west by Bay Street.
- 51 Polling Division No. 114.- Comprising the area bounded as follows: On the north by Maccauley St; on the south by Simcoe Street; on the east by MacNab Street; on the west by Bay Street. Polling Division No. 115.- Comprising the area bounded as follows: On the north by Burlington Bay; on the south by Maccauley Street and its production westerly in a straight line to Burlington Bay; on the east by MacNab Street; on the west by Burlington Bay.
- 52 Polling Division No. 116.- Comprising the area bounded as follows: On the north by Macaulay Street; on the south by Simcoe Street; on the east by Hughson Street; on the west by MacNab Street. Polling Division No. 117.-Comprising the area bounded as follows: On the north by Burlington Bay; on the south by Macaulay Street; on the east by James Street; on the west by MacNab Street. Polling Division No. 118.- Comprising the area bounded as follows: On the north by Burlington Bay; on the south by Macaulay Street, on the east by Hughson Street; on the west by James Street.

PROVINCE OF ONTARIO

114. DISTRICT OF HAMILTON WEST

Enumeration _____Area____

- 53 Polling Division No. 119.- Comprising the area bounded as follows: On the north by Cannon Street; on the south by King Street; on the east by Mary Street; on the west by Catharine Street. Polling Division No. 120.-Comprising the area bounded as follows: On the north by Cannon Street; on the south by Gore Street; on the east by Catharine Street; on the west by Hughson Street.
- 54 Polling Division No. 121.- Comprising the area bounded as follows: On the north by Robert Street; on the south by Cannon Street; on the east by Mary Street; on the west by Hughson Street. Polling Division No. 122.-Comprising the area bounded as follows: On the north by Murray Street; on the south by Robert Street; on the east by Mary Street; on the west by Catharine Street.
- 55 Polling Division No.123.- Comprising the area bounded as follows: On the north by Barton Street; on the south by Robert Street; on the east by Catharine Street; on the west by John Street. Polling Division No. 124.- Comprising the area bounded as follows: On the north by Barton Street; on the south by Robert Street; on the east by John Street; on the west by Hughson Street.
- 56 Polling Division No. 125.- Comprising the area bounded as follows: On the north by Strachan Street; on the south by Barton Street; on the east by John Street; on the west by Hughson Street. Polling Division No. 126.- Comprising the area bounded as follows: On the north by Strachan Street; on the south by Barton Street; on the east by Catharine Street; on the west by John Street.
- 57 Polling Division No. 127.- Comprising the area bounded as follows: On the north by Picton Street; on the south by Strachan Street; on the east by John Street; on the west by Hughson Street. Polling Division No. 128.- Comprising the area bounded as follows: On the north by Picton Street; on the south by Strachan Street; on the **set** by Catharine Street; on the west by John Street.
- 58 Polling Division No. 129.- Comprising the area bounded as follows: On the north by Picton Street; on the south by Murray Street; on the east by Mary Street; on the west by Catharine Street. Polling Division No. 130.-Comprising the area bounded as follows: On the north by Burlington Bay; on the south by Picton Street; on the east by Mary Street; on the west by Catharine Street.
- 59 Polling Division No. 131.- Comprising the area bounded as follows: On the north by Wood Street; on the south by Picton Street; on the east by Catharine Street; on the west by Hughson Street. Polling Division No. 132.- Comprising the area bounded as follows: On the north by Burlington Bay; on the south by Wood Street; on the east by John Street; on the west by Hughson Street. Polling Division No. 133.- Comprising the area bounded as follows: On the north by Burlington Bay; on the south by Wood Street; on the east by Catharine Street; on the west by John Street.

PROVINCE OF ONTARIO

(12)

114. DISTRICT OF HAMILTON WEST

Enumeration Area

WARD NO. 6

- 60 Polling Division No. 134.- Comprising the area bounded as follows: On the north by King William Street; on the south by King Street; on the east by Ferguson Avenue; on the west by Mary Street; Polling Division No. 135.- Comprising the area bounded as follows: On the north by Wilson Street; on the south by King William Street; on the east by Ferguson Avenue; on the west by Mary Street.
- 61 Polling Division No. 136.- Comprising the area bounded as follows: On the north by Kelly Street; on the south by Wilson Street; on the east by Ferguson Avenue; on the west by Mary Street. Polling Division No. 137.-Comprising the area bounded as follows: On the north by Robert Street; on the south by Kelly Street; on the east by Ferguson Avenue; on the west by Mary Street.
- 62 Polling Division No. 138.- Comprising the area bounded as follows: On the north by Canadian National Railway; on the south by Robert Street; on the east by Ferguson Avenue; on the west by Mary Street; Polling Division No. 139.- Comprising the area bounded as follows: On the north by Ferrie Street; on the south by Canadian National Railway; on the east by Ferguson Avenue; on the west by Mary Street.
- 63 Folling Division No. 140.- Comprising the area bounded as follows: On the north by Picton Street; on the south by Ferrie Street; on the east by Ferguson Avenue; on the west by Mary Street. Polling Division No. 141.-Comprising the area bounded as follows: On the north by Wood Street; on the south by Picton Street; on the east by Ferguson Avenue; on the west by Mary Street. Polling Division No. 142.- Comprising the area bounded as follows: On the north by Hamilton Harbour; on the south by Wood Street; on the east by Ferguson Avenue; on the west by Mary Street.
- 64 Polling Division No. 143.- Comprising the area bounded as follows: On the north by Wilson Street; on the south by King Street; on the east by Wellington St.; on the east by Ferguson Avenue. Polling Division No. 144.- Comprising the area bounded as follows: On the north by Cannon Street; on the south by Wilson Street; on the east by Wellington Street on the west by Ferguson Avenue. Polling Division No. 145.- Comprising the area bounded as follows: On the north by C.N.R. tracks; on the south by Cannon Street; on the east by Wellington Street; on the west by Ferguson Avenue.
- 65 Polling Division No. 146.- Comprising the area bounded as follows: On the north by Macaulay Street; on the south by Canadian National Railway; on the east by Wellington Street; on the west by Ferguson Avenue. Polling Division No. 147.- Comprising the area bounded as follows: On the north by Hamilton Harbour; on the south by Macaulay Street; on the east by Wellington Street; on the west by Ferguson Avenue.

PROVINCE OF ONTARIO

115 DISTRICT ON HASTINGS-PETERBOROUGH

Enumeration Area	
1 \ /	ASPHODEL TOWNSHIP Polling Division No. 75 - Comprising inclusive the east half of Concession 6, and Concessions 7, 8, 9, 10, 11 and 12 from lot 11 to the northern boundary of the Township Polling Division No. 76 - Comprising all lots south of 10 in the 5th Concession, all lots south of 13 in the 6th, 7th, 8th, 9th, 10th, 11th and 12th Concessions, and the west half of lot 12 in the 6th Concession.
۶	Polling Division No. 77 - Comprising the 1st, 2nd, 3rd and 4th Concessions from the south boundary on the River Trent to the line between lots 12 and 13 and lots 10, 11 and 12 in the 5th Concession. Polling Division No. 78 - Comprising the 1st, 2nd, 3rd, 4th and 5th Concessions, and the west half of Concession 6, from lot 12 to the north boundary of the township of Asphodel.
3)23	BANGOR, WICKLOW AND McCLURE TOWNSHIPS. Polling Division No. 41 - Comprising the Townships of Wicklow and McGlure.
b 4	Polling Division No. 42 - Comprising the Township of Bangor.
5-8	BELMONT TOWNSHIP Polling Division No. 58 - Comprising the 5th, 7th and 5th Concessions of the Township of Belmont, from lot 12 to the north boundary except lots 31 and 32 in the 5th Concession the 9th, 10th, 11th, and 12th from lot 10 to the northern boundary.
6	Comprising the let, 2nd, 3rd, 4th, and 5th Concessions of the Township of Belmont from the south boundary to the line between lots 8 and 9 and the 6th, 7th and 8th Concessions of the Township of Belmont from the south boundary to the line between lots 12 and 13, and the lst, 2nd, 3rd, 4th and 5th Concessions of the Township of Belmont from the line between lots 8 and 9 to the line between lots 17 and 18.
, 7 ·	Comprising the 1st, 2nd, 3rd, 4th and 5th Concessions of Belmont from lots 17 to the north boundary and Polling Division No. 62 - lots 31 in the 6th Concession of Belmont.
	بروتيد بر

••

ά

PROVINCE OF ONTARIO

115 DISTRICT OF HASTINGS-PETERBOROUGH

Enumeration	
8	BELMONT TOWNSHIP (Qon.) Comprising the 9th, 10th, 11th and 12th Concessions of Belmont from the south boundary to the line between lots 10 and 11 except the east part of lot 6 and the east quarter of lot 7 in the 10th Concession and the west half of lots 6 and 7 in the 9th Concession, and the northwest part of the east half of lot 6 and the east half of lot 7 in the 9th Concession of Belmont.
9	METHUEN TOWNSHIP Comprising all of the township of Methuen.
10	CARLOW TOWNSHIP Polling Division No. 48 and 49 - Comprising all of the Township of Carlow.
11	CHANDOS TOWNSHIP Polling Division No. 54, 55 and 56 - Comprising all of the Township of Chandos.
12	BURLEIGH AND ANSTRUTHER TOWNSHIPS Comprising all of the townships of Burleigh and Anstruther.
13-/6	DUMMER TOWNSHIP Folling Division No. 67 - Comprising inclusive all the lots in the lst Concession, the west half of 1. 2, 3 and 6, and lots from 7 to 19 and the west half of 20 in the 2nd Concession, lots 10 to 19 in the 3rd Concession and lots 11 to 19 in the 4th, 5th and 6th Concessions. Folling Division No. 68 - Comprising the east halfes of lots 1, 2, 3 and lots 4 and 5 and the east half of lot 6 in the 2nd Concession, lots 1 to 9 inclusive in the 3rd Concession and lots 1 to 10 inclusive in the 4th, 5th and 6th Concessions.
14	Folling Division No. 69 - Comprising inclusive lots 1 to 19 in the 7th, 5th and 9th Concessions, the west halves of lots 1 to 6, and lots 7 to 19 in the 10th Concession, the west halves from 7 to 19 in the 11th Concession, and part of the shore and islands in Stony Lake (Summer resort) in the 5th, 9th and 10th Concessions. Polling Division No. 72 - Comprising inclusive the east halves of lots from 1 to 6 in the 10th Concession, and lots 1 to 6, and the east halves from 7 to 19 in the 11th Concession, and lots 1 to 19 in the 12th Concession.

OMNSUS 1931

PROVINCE OF ONTARIO

115 DISTRICT OF HASTINGS-PETERBOROUGH

`.

.

.

Enumeration <u>Area</u>	
15	DUMMER TOWNSHIP (Con.) Polling Division No. 70 - Comprising inclusive east half of lot 20 and from lot 21 to Stony Lake in the 2nd Concession, lots 20 to Stony Lake in the 3rd, 4th and 5th Concessions, and part of lands on Stony Lake in the Township of Dummer.
16	Polling Division No. 71 - Comprising inclusive from lots 20 in the 6th, 7th, 8th, 9th, 10th, 11th and 12th Concessions to the northern limits of the Township of Dummer excepting the summer resorts placed in Poll No. 69.
17	DUNGANNON TOWNSHIP Polling Division No. 44 - Comprising Concessions 1, 2, 3, 4, 5, 6, 7, 8, 9 and 10 and all lots on east side of the Hastings Road from lot 1 to 11th Concessions.
18	Polling Division No. 45 - Comprising Concessions 11, 12, 13, 14, 15 and 16 and all lots on east side of the Hastings Road from the 10th Concession northward.
19	ELERVIR TOWNSHIP Polling Division No. 35 - Comprising lots 1 to 5 from the lst to the centre of the 3rd Concession, both inclusive, lote 1 to 11 from the centre of the 3rd Concession to the 7th Concession, both inclusive and lots 1 to 10 from the 8th to the 11th Concession, both inclusive, all in the Township of Elzevir - Polling Division No. 36 - Comprising lots 6 to 32 of the Township of Elzevir from the first to the centre of the 3rd Concession inclusive, lots 12 to 32 from the centre of the 3rd Concession to the 6th Concession inclusive.
20	Polling Division No. 37 - Comprising lots 12 to 32, Concession 7, both inclusive, lots 10 to 32, Concession 8, both inclusive, and lots 10 to 32, concessions 9, 10 and 11 both inclusive, also includin will of Grimsthorpe Township.
21,22	FARADAYTOWNSHIP Polling Division No. 27 - Comprising lots 1 to 6, inclusive, in Concession 1, 2, 3, 4, 5, 6 and all of Concessions7 to 16 inclusive and all lots on the west side of Hastings Road in the Township of Faraday, excepting the Village of Bancroft.

(3

ı

CHNSUS 1931

PROVINCE OF ONTARIO

115 DISTRICT OF HASTINGS-PETERBOROUGH

Enumeration Area	
22	PARADSYTOWNSHIP (Con.) Polling Division No. 26 - Comprising loss 7 to 33, inclusive, in Concessions 1, 2, 3, 4, 5 and 6.
23 , 3, 4	HERSCHEL TOWNSHIP Polling Division No. 29, 30 - Comprising the whole of the Township of Herschel.
24 -27	HUNFINGDON TOWNSHIP Polling Division No. 8 - Comprising Consessions 1, 2, 3, 4 and 5 from lots & to 8 inclusive.
25	Polling Division No. 9 - Comprising Concessions 1, 2, 3, 4 and 5 from lots 9 to 20 inclusive and Concession 6 from lot 13 to 20 inclusive.
26	Polling Division No. 10 - Comprising lots 1 to 12 inclusive in the 5th Concession 1 to 20 inclusive in the 7th Concession, and all part of Concession 8 lying south of the Canadian Pacific Railway tracks.
27	Polling Division No. 11 - Comprising lots 1 to 20 inclusive in the 9th and 10th Concessions, and all that part of the 5th Concession lying north of the Canadian Pacific Bailway tracks. Polling Division No. 12 - Comprising lots 1 to 20 inclusive in the 11th, 12th, 13th and 14th Concessions.
28	LIMERICK TOWNSHIP Polling Division No. 46 and 47 - Comprising all of the Township of Limerick.
29 - 3 <i>2</i>	NADOO TOWNSHIP Polling Division No. 23 - Comprising all lots south of lots 13 and east of the 6th Concession.
30	Polling Division No. $24 - Comprising all lots north of lots 12and east of the 5th Concession, except from 20 to 32, inclusive,in the 7th Concession.$
31	Polling Division No. 25 - Comprising all lots south of lots 13 and west of the 7th Concession.

PROVINCE OF ONTARIO

115 DISTRICT OF HASTINGS-PETERBOROUGH

Enumeration Area	
32	MADOC TOWNSHIP (Con.) Polling Division No. 26 - Comprising ell lots north of lots 12 and west of the 5th Condession, except lots'13 to 19, : inclusive, in the 7th Concession.
33	MARMORA AND LAKE TOWNSHIPS Polling Division No. 14 - Comprising lots 1 to 10 inclusive from the 1st to the 5th Concession inclusive, in the Township of Marmora. Polling Division No. 15 - Comprising lots 11 to 20 inclusive from the 1st to the 4th Concession inclusive, and lots 11 to 32 inclusive in the 5th and 6th Concessions in the Township of Marmora. Comprising lots 21 to 32 inclusive
	from the lat to the 4th Concession inclusive, in the

- 34 Polling Division No. 16 Comprising lots 16 to 32 inclusive from the 7th to the 11th Concessions inclusive in the Township of Marmora. Polling Division No. 17 Comprising lots 1 to 10 inclusive in the 6th Concession, and from lots 1 to 15 inclusive from the 7th to the 11th Concession inclusive, in the Township of Marmora. Polling Division No. 18 Comprising lots 27 to 32 inclusive from the 1st to the 6th Concession inclusive and from lots 1 to 32 inclusive from the 7th to the 11th Concession inclusive in the Township of Lake. Polling Division No. 19 Comprising lots 21 to 32 inclusive in the 1st to 4th Concessions inclusive in the Township of Marmore and from lots 1 to 26 inclusive from the 1st to 6th Concessions inclusive in the Township of Marmore and from lots 1 to 26 inclusive from the 1st to 6th Concessions inclusive in the Township of Lake.
 - MAYO TOWNSHIP Polling Division No. 43 - Comprising the Township of Mayo.

MONTRAGLE TOWNSHIP

35

Township of Marmora.

Molling Division No. 32 - Comprising Concessions 7, 8, 9 and 10 from lots 26, inclusive, to the boundary between Monteagle and Herschel, Concessions 11 and 12 from lots 21, inclusive to the boundary, Concessions 13, 14, 15 and 16 from lots 16 inclusive, to the boundary.

OENSUS 1931

PROVINCE OF ONTARIO

115 DISTRICT OF HASTINGS-PETERBOROUGH

Enumere tion Area	
37	MONTRAGLE TOWNSHIP (Con.) Polling Division No. 33 - Comprising lots 1 to 25, inclusive, in Concessions 7, 8, 9 and 10, lots 1 to 20 inclusive, in Concessions 11 and 12, and lots 1 to 15, inclusive in Concessions 13, 14, 15 and 16. Polling Division No. 34 - Compared on concessions 1 to 5, inclusive, of the Township of Monession 1 and including Hastings Road, lots from 1 to 30, ince 7e.
38 - 4/3	RAWDOM TOWNSHIP Polling Division No. 2 - Comprising from the 1st to the 4th Concessions, inclusive, on the west side of the Marmora Gravel Road.
39	Polling Division No. 1 - Comprising Concessions 1 to 4 inclusive on the east side of the Marmora Gravel Road.
40	Polling Division No. 4 - Comprising Concessions 5 to 8 inclusive east of the Marmore Gravel Road.
41	Polling Division No. 3 - Comprising Concessions 5 to 8 inclusive west of the Marmora Gravel Road.
42	Polling Division No. 5 - Comprising Concessions 9 to 11 inclusive.
43	Polling Division No. 6 - Comprising Concessions 12 to 14 inclusive.
717	Tobok Township Polling Division No. 38 and 39 - Comprising all of the Township of Tuder.
45	CASHEL TOWNSHIP Polling Division No. 40 - Comprising the Whole of the Township of Ceshel.
46	WOLLASTON TOWNSHIP Polling Division No. 53 Comprising all of the Township of Wolleston.
47 21,22	BANCROFT VILLAGE Polling Division No. 31 - Comprising the whole of the Village of Bancroft.
48 33,34	DELORO VILLAGE Polling Division No. 13 - Comprising all of the Village of Deloro.

PROVINCE OF ONTARIO

115 DISTRICT OF HASTINGS-PETERBOROUGH

Enumeration Area	
itg 5-8 end	HAVELOCK VILLAGE Polling Sub-Division No. 66 - Comprising that part of the Village of Havelock east of Oak Street from George Street south east of Quebec Street from George Street North.
50	Polling Sub-Division No. 65 - Comprising all that part of the Village of Havelock not included in Polling Sub-Division No.66.
51 J9.32	MADOC VILLAGE Polling Division No. 21 - Comprising all lots west of Durhem Street.
52	Polling Division No. 22 - Comprising all lots east of Durham Street.
53, 33, 34	MARMORA VILLAGE Polling Division No. 20 - Comprising all of the village of Marmora.
54 <i>, 1, 2</i> -	NORWOOD VILLAGE Polling Division No. 73 and 74 Comprising all of Village of Norwood.
55 38-43	STIRLING VILLAGE Polling Division No.1 - Comprising all that part of the incorporated Village of Stirling lying north of Front Street.
116/5077-13 also Stirlin	B Vill

٠

(7

ł

PROVINCE OF ONTARIO

116 DISTRICT OF HASTINGS SOUTH

Enume	r	8	t	1	0	n	
År	e	А					

TOWNSHIP OF HUNGERFORD

- /

- 1-6 Polling Division No. 1 Comprising the 1st and 2d concessions from lots 1 to 4 inclusive, also the 3d concession from lots 1 to 12 inclusive, also the 4th concession from lots 1 to 12 inclusive, also the 5th concession from lots 1 to 9 inclusive. Polling Division No. 2: Comprising the 6th concessions from lots 1 to 12 inclusive, also the 7th and 8th concessions from lots 1 to 11 inclusive, also the south half of the 9th concession from lots 5 to 15 inclusive.
- Polling Division No. 3 Comprising lots 1 to 4 inclusive in the 9th concession, also the north half of lots 5 to 15 inclusive in the 9th concession, also lots 1 to 15 inclusive in the 10th and 11th concessions and lots 1 to 16 inclusive in the 12th, 13th end 14th concessions.
- 3 Polling Division No. 4:- Comprising the lst, 2d and 3d concessions From lot 22 included to the Sheffield boundary, also the 4th concession from lot 26 included to the said boundary, also the 5th concession from lot 28 included to the same boundary. Polling Division No. 8 - Comprising 1st and 2d concessions from lots 5 to 21 inclusive, also the 3d concessions from lots 13 to 21 inclusive.
- Polling Division No. 5 Comprising the 9th concession from lots 16 to 27 inclusive, also the 10th concession from lots 16 to 27 inclusive, also the south half of the 11th concession from lot 16 inclusive to the Sheffield boundary.
- 5 Polling Division No. 6 Comprising the 4th concession from lots 13 to 25 inclusive, 5th concession from lots 10 to 27 inclusive, 6th concession from lots 13 to 27 inclusive, 7th and 8th conceseions from lots 12 to 27 inclusive. Polling Division No. 7 -Comprising the 6th concession from lots 28 inclusive to the boundary, also the 7th, 8th and 9th concession from lot 28 inclusive to the boundary, also the 10th concession from lot 28 inclusive to the boundary.
- 6 Polling Division No. 9 Comprising the north half of the 11th concession from lot 16 inclusive to the boundary and the 12th, 13th and 14th concessions from lot 17 inclusive to the boundary. Sydney Twp
- 7 -/3 Avondalé Polling Division No. 24 Comprising the whole of the First Concession of Sidney Township east of a line between lots 18 and 19 and the south half of the second Concession east of a line hetween lots Nos. 32 and 33.

PROVINCE OF ONTARIO

116 DISTRICT OF HASTINGS SOUTH

Enumeration Area	
7- /3 8	Sydney TOWNSHIP OF-HUNGERFORD (con.)
	Polling Division No. 25;-Comprising the Third Concession of Sidney east of a line between lots 18 and 19 and the Second Con- cession east of a line between lots 18 and 19 to the eastern boundary of lot 32, thence the north half of the second conces- sion to the boundary line between Sidney and Thurlow Township.
9	Polling Division No. 26:-Comprising all that part of the First, Second and Third concessions of Sidney Township west of a line between lots Nos. 18 and 19 and all that part of the second and third concessions west of the River Trent.
10	Polling Division No. 27:-Comprising all that portion of the Fourth Concession east of a line between lots Nos. 9 and 10 and all that part of the 5th concession east of the line between lots 16 and 17 and all that part of the 6th concession east of a line between lots Nos. 16 and 17 running east to the boundary of Thurlow.
11	Polling Division No. 28:-Comprising all that part of Sidney Town- ship in the 4th concession west of a line between lots Nos. 9 and 10 in the same concession and all that part of Sidney Township in the 5th and 6th concessions west of a line between lots Nos. 16 and 17 in each concession excepting those parts of the 5th and 6th concessions included in the incorporated village of Frankford, being parts of lots 2, 3, 4, 5 and 6 in the 5th concession, and parts of lots 2, 3, 4 and 5 in the 6th concession as described in By-law No. 823 of the County Council of Hastings County.
12	Polling Division No. 29;-Comprising all that part of the 8th and 9th concessions west of the line between lots Nos. 25 and 26 and all that part of the 7th concession west of the line between lots Nos. 23 and 24.
13	Polling Division No. 30:-Comprising all that part of the 8th and 9th concessions east of the line between lots Nos. 25 and 26 and all that part of the 7th concession east of a line between lots Nos. 23 and 24.
	TOWNSHIP OF THURLOW

- 14-3/ Polling Division No. 1:-Comprising the south parts of lots 16 to 25 inclusive, 1st Concession broken front, known as Point Anne.
- 15 Polling Division No. 2:-Comprising all the south half of lots 8 to 31 inclusive, 1st concession excepting Point Anne.

.

PROVINCE OF ONTARIO

116 DISTRICT OF HASTINGS SOUTH

Enumeration Area

TOWNSHIP OF THURLOW (con.)

- 16 Polling Division No. 3:-Comprising the north half of lots 11 to 31 inclusive in the first concession and all of lots 9 to 31 inclusive in the 2d concession of the Township of Thurlow. Polling Division No. 4:-Comprising all that part of lot 5 lying east of the River Moira and all of lots 6 to 8 inclusive in the 2d concession, including the north half of lots 9 and 10 in the 1st concession.
- 17 Polling Division No. 5:-Comprising all of lots 1 to 4 and that part of lot 5 lying west of the River Moira in the 2d concession, lots 1 to 5 in the 3d concession and south parts of lots 1 to 5 in the 4th concession, inclusive.
- 18 Polling Division No. 6:-Comprising lots 6 to 31 inclusive, in the 3d concession in the Township of Thurlow.
- 19 Polling Division No. 7:-Comprising all of lots 6 to 31 inclusive in the 4th concession and lots 7 to 31 inclusive, in the 5th concession of the Township of Thurlow.
- 20 Polling Division No. 8:-Comprising the north parts of lots 1 to 5 inclusive in the 4th concession, Lots 1 to 6 inclusive in the 5th concession, lots 1 to 11 inclusive, in the 6th concession and lots 1 to 3 inclusive, in the 7th, 8th and 9th concessions of Thurlow.
- 21 Polling Division No. 9:-Comprising lots 4 to 19 inclusive in the 7th concession and lots 4 to 24 inclusive in the 8th and 9th concessions of Thurlow. Polling Division No. 10:-Comprising lots 12 to 31 inclusive, in the 6th concession, lots 20 to 31 inclusive, in the 7th concession, lots 25 to 31 inclusive in the 8th and 9th concessions of Thurlow.

TOWNSHIP OF TYENDINAGA

22-27 Polling Division No. 1:-Commencing at the western boundary of the Township at the centre of the 1st concession north of the Slash Road, thence along the centre of said concession easterly to side line between lots 16 and 17, thence southerly along said line until it intersects the shore of the Bay of Quinte, thence westerly along the shore of the Bay of Quinte until it meets the boundary line between the Townships of Thurlow and Tyendinaga, thence northerly along said boundary line to the place of beginning.

PROVINCE OF ONTARIO

116 DISTRICT OF HASTINGS SOUTH

Enumeration

Area

TOWNSHIP OF TYENDINAGA (con.)

- 23 Polling Division No. 2:-Comprising the north half of the 1st concession north of the Slash Road in the 2d and 3d concession and the south half of the 4th concession from the western boundary line to the side line between lots 20 and 21.
- Polling Division No. 3:-Comprising the north half of the 2d concession north of the Slash Road in the 3d concession and the south half of the 4th concession from the side road between lots 20 and 21 to the eastern boundary of the township and the north half of the 4th concession and the south half of the 5th concession from the side road between lots 25 and 26 to the said eastern boundary with lots 21, 22, 23 and 24 south range of the 2d concession north of Slash Road.
- 25 Polling Division No. 4:-Comprising from the centre of the 4th concession to the northern boundary of the Municipality and from the western boundary to lot 9 inclusive, in the rear of the 4th, 5th and 6th and front of the 7th concession from the western boundary to the line between lots 13 and 14 in the rear of the 7th and 8th concession and from the western boundary to lot 14 inclusive in the 9th concession.
- Polling Division No. 5:-Comprising from the contre of the 5th con. to the Hungerford boundary and from the Richmond boundary to lot 29 inclusive in the rear of the 5th, 6th and front of the 7th concessions and to lot 26 inclusive in the north range of the 7th, 8th and 9th concessions. Polling Division No. 7:-Comprising from the 4th concession to the Hungerford boundary and from lot 10 to 25 inclusive in the rear of the 4th concession, from lot 10 to 25 inclusive in the front of the 5th concession from lots 10 to 28 inclusive in the rear of the 5th, 6th and front of the 7th concessions from lot 14 inclusive to the side road between lots 25 to 26 in the rear of the 7th and 8th concessions and from lot 15 inclusive to said side road between lots 25 and 26 in the 9th concession.
- 27 Polling Division No. 6:-Comprising concession A from the side line between lots 16 and 17, the south half of the 1st concession north of the Slash Road and the north half of the 1st concession north of the Slash Road, east of the side road between lots 20 and 21 and the south half of the 2d concession north of the Slash Road from the side line between lots 24 and 25 to the eastern boundary of the Township.

(4)

PROVINCE OF ONTARIO

116 DISTRICT OF HASTINGS SOUTH

Enumeration Area

CITY OF BELLEVILLE

28-38 14-21 7-13

Foster Ward - Polling Division No. 1:-The area included within a line described as commencing at the water's edge of the River Moira in the centre of Dundas Street, thence easterly to the centre of John Street, thence southerly to the Bay of Quinte thence westerly and northerly along the water's edge to the Bay and River to the place of Beginning including the Victoria Park or Mill Island. Foster Ward - Polling Division No. 2:-The area included within a line described as commencing at a point where the centre of John Street is intersected by the centre of Dundas Street, thence easterly along the centre of Dundas Street to the limits of the City, thence southerly to the Bay of Quinte, thence westerly and northerly along the Bay of Quinte to the centre of John Street, thence northerly to the place of beginning.

29

Samson Ward - Polling Division No. 3:-The area included within a line described as commencing at the water's edge in the centre of Dundas Street, thence easterly to the centre of Church Street, thence northerly to the centre of Bridge Street, thence westerly along the centre of Bridge Street to the Lower Bridge, thence southerly along the eastern bank of the river to the place of beginning. Samson Ward - Polling Division No. 4:-The area included within a line described as commencing at a point where the centre of Church Street is intersected by the centre of Dundas Street, thence easterly along the centre of Dundas Street to the centre of Charles Street, thence northerly to the centre of Bridge Street, thence westerly to the centre of Church Street, thence southerly along the centre of Church Street to the place of beginning, Samson Ward - Polling Division No. 5:-The area included within a line described as commencing at a point where the centre of Charles Street intersects with the centre of Dundas Street, thence easterly along the centre of Dundas Street to the limits of the city, thence northerly to the centre of Bridge Street, thence westerly to the centre of Charles Street, thence southerly along the centre of Charles Street to the place of beginning.

30

Ketcheson Ward - Polling Division No. 6:-The area included within a line described as commencing at the lower bridge in the centre of Bridge Street, thence easterly to the centre of Church Street, thence northerly to the centre of Victoria Avenue, thence westerly following the centre line of Victoria Avenue and this line produced to the water's edge of the River Moira, thence southerly along the eastern bank of the river to the place of beginning. Ketchesen Ward - Polling Division No. 7:-The area included within a line described as commencing at a point where the centre of Church Street is intersected by the centre of Bridge Street, thence easterly along the centre of Bridge Street to the centre

(5)

PROVINCE OF ONTARIO

116 DISTRICT OF HASTINGS SOUTH

Enumeration Area

CITY OF BELLEVILLE (con.)

30 (con.)

of Charles Street, thence northerly to the centre of Victoria Avenue, thence westerly along the centre of Victoria Avenue to the centre of Church Street, thence southerly along the centre of Church Street to the place of beginning. Ketcheson Ward -Polling Division No. 8:-The area included within a line described as commencing at a point where the centre of Charles Street is intersected by the centre of Bridge Street, thence easterly along the centre of Bridge Street to the city limits, thence northerly to the centre of Victoria Avenue, thence westerly to the centre of Charles Street, thence southerly along the centre of Charles Street to the place of beginning.

31 Baldwin Ward - Polling Division No. 9:-The area included within a line described as commencing at the water's edge of the River Moira to the centre of Victoria Avenue produced, thence easterly along the said line and the centre of said Avenue to the centre of Church Street, thence northerly to the centre of Foundry Street, thence westerly along the centre of Foundry Street to the Water's edge of the River Moira, thence southerly along the east bank of the River Moira to the place of beginning. Baldwin Ward - Polling Division No. 10:-The area included within a line described as commencing at a point where the centre of Church Street is intersected by the centre of Victoria Avenue, thence easterly along the centre of Victoria Avenue, thence northerly along the centre of Charles Street to Pine Street to a point where the southerly boundary of lot thirty-three (33) on the southerly side of Mill Street intersects the centre of Pine Street to the city limits. thence northerly to the centre of Charles Street, thence westerly along a line of the said boundary produced to the southwest corner of the said lot thirty-three (33) to the centre of Midland Railway track, thence southerly along the centre of said Railway track to the centre of Foundry Street, thence westerly along the centre of Foundry Street to the centre of Church Street, thence southerly to the place of beginning.

32 Baldwin Ward - Polling Division No. 11:-The area included within a line described as commencing at a point where the centre of Charles Street is intersected by the centre of Victoria Avenue, thence easterly along the centre of Victoria Avenue to the city limits, thence northerly to the centre of Pine Street, thence westerly along the centre of Pine Street to the centre of Charles Street, thence southerly to the place of beginning.

PROVINCE OF ONTARIO

116 DISTRICT OF HASTINGS SOUTH

Enumeration Area

CITY OF BELLEVILLE (con.)

33

Bleecker Ward - Polling Division No. 12:-The area included within a line described as commencing at a point on the westerly boundary of lot Thirty-three (33) on the southerly side of Mill Street where the centre of the Midland Railway track intersects same, thence southerly to the southerly boundary of said lot, thence easterly following the line of the southerly boundary of said lot. and said line produced to the centre of Charles Street, thence southerly to the centre of Pine Street, thence easterly along the centre of Pine Street to the city limits, thence northerly to the centre of said railway track to the place of beginning. Bleecker Ward - Polling Division No. 13:-The area included within a line described as commencing at the water's edge of the River Moira in the centre of Foundry Street or Foundry Street produced thence easterly along the centre of Foundry Street and Great St. James Street to the centre of the Midland Railway track, thence following the centre line of the said railway track to a point on the westerly side of lot thirty-three (33), thence northerly following the western line of lot thirty-three (33) to a point where Cannifton Road is intersected by Mill Street, thence northerly to the limits of the city, thence westerly to the water's edge, thence southwesterly along the eastern bank of the River Moira to the place of beginning. Bleecker Ward -Polling Division No. 14:-The area included within a line described as commencing at a point on the westerly line of lot thirty-three (33) in the centre of the Midland Railway track, thence following the centre line of the said Railway track to the easterly limits of the city, thence northerly to the northerly limits of the city, thence westerly to the centre of the Cannifton Road, thence southwesterly following the centre line of the Cannifton Road to the centre of Station Street, thence southerly following the westerly line of lot thirty-three (33) to the place of beginning.

34

Coleman Ward - Polling Division No. 15: The area included within a line described as commencing at the water's edge of the River Moira at the northeast end of the Upper Bridge, thence northeasterly following the northerly and easterly bank of the river to the centre of St. Charles Street, thence northerly following the centre of St. Charles Street to the centre of Ridley Street, thence westerly to the centre of North Front Street, thence southerly to the place of beginning. Coleman Ward -Polling Division No. 16:-The area included within a line described as commencing at the water's edge of the River Moira at the centre of St. Charles Street, thence northeasterly following the northerly and easterly bank of the river to the northerly limits of the city, thence westerly along the northerly limits of the city to the centre of North Front Street, thence southerly to the centre of Ridley Street, thence easterly to the centre of St. Charles Street, thence southerly to the place of beginning.

PROVINCE OF ONTARIO

116 DISTRICT OF HASTINGS SOUTH

Enumeration Area

CITY OF BELLEVILLE (con.)

35

'1'

Coleman Wara (con.)

Polling Division No. 17:-The area included within a line described as commencing at the westerly limits of the city at the southerly side of Moira Street, thence easterly to the centre of North Front Street, thence northerly along the centre of North Front Street to the northerly limits of the city, thence westerly along the northern limits of the city to the westerly limits, thence s southerly along the westerly limits to the place of beginning.

36 Murney Ward - Polling Division No. 18:-The area included within a line described as commencing at the northerly end of the Foot Bridge, thence westerly along the centre of Catherine Street to the centre of Octavia Street, thence northerly to the easterly line of lot five (5), East Hillside, thence northerly and easterly to the centre of Moira Street, thence easterly to the water's edge west of the Upper Bridge, thence southerly along the Moira River bank to the place of beginning. Murney Ward - Polling Division No. 19:-The area included within a line described as commencing at a point where the centre of Catherine Street is intersected by the centre of Octavia Street, thence westerly following the centre of Catherine Street to the centre of Yeomans Street thence northerly to the centre of Wilkin Street, thence westerly to the westerly limits of the city, thence northerly following the westerly limits of the city to the centre of Moira Street, thence easterly following the centre of Moira Street to a point between Lot 1 and lot 34 West Moira Street thence southwesterly to the centre of Octavia Street, thence southerly to the place of beginning.

37 Murney Ward - Polling Division No. 20:-The area included within a line described as commencing at the southwest and of the Foot Bridge, thence west along Catherine Street to a point where Isabel Street intersects with Catherine Street, thence southerly to West Bridge Street, thence easterly to the River Moira, thence northerly following the east bank of the River Moira to the place of beginning. Murney Ward - Polling Division No. 21:-The area included within a line described as commencing at a point in Catherin Street where Isabel Street is intersected, thence westerly along Catherine Street to the centre of Yeomans Street, thence northerly to Wilkins Street, thence westerly to the westerly limits of the city, thence southerly following the line of the westerly limits of the city to Bridge Street West, thence easterly to the centre of Isabel Street, thence northerly to the place of beginning.

(8)

PROVINCE OF ONTARIO

116 DISTRICT OF HASTINGS SOUTH

Enumeration Area

CITY OF BELLEVILLE (con.)

38

4

Murney Ward - Polling Division No. 22:-The area included within a line described as commencing at the centre of Bridge Street West at the water's edge thence westerly along the centre of Bridge Street West to the centre of Mary Street produced, thence southerly following the centre line of Mary Street to the water's edge of the Bay of Quinte, thence easterly and northerly including the islands to the place of beginning. Murney Ward - Polling Division No. 23:-The area included within a line described as commencing at a point in the centre of Bridge Street West where Mary Street is intersected by said street produced, thence following the line of Bridge Street West to the westerly limits of the city, thence southerly following the line of the westerly limits to the water's edge of the Bay of Quinte, thence easterly and northerly including the islands to the centre of Mary Street, produced, thence northerly to the place of beginning.

TOWN OF DESERONTO

39-41

22-27

Centre Ward - Polling Division No. 1:-Comprising all that part of the Town of Deseronto embraced within the following boundaries, namoly:-Commencing at the water's edge of the Bay of Quinte at the western limit of Fourth Street, thence northerly along said limit to the north side of Main Street, thence westerly along the north side of Main Street to the west side of Prince Street, thence northerly along the west of Prince Street to Dundas Street and thence across Dundas Street and northerly along the centre line of Township Lot 39 to the northern boundary of the town, thence westerly along the said northern boundary to the centre line of the east half of Township Lot 38, thence southerly along the said last mentioned centre line and through St. George Street to Main Street, thence westerly along Main Street to Mill Street, thence southerly along Mill Street to the water's edge, thence easterly along the water's edge to the place of beginning.

40

East Ward:-Comprising all that part of the town of Deseronto lying east of Centre Ward. East Ward - Polling Division No. 1:-Comprising that part of East Ward lying south of Thomas Street and south of the north line of the said street produced in a straight line eastward to the eastern boundary of the town. East Ward - Polling Division No. 2:-Comprising all that part of East Ward lying north of Polling Sub-division No. 1.

PROVINCE OF ONTARIO

116 DISTRICT OF HASTINGS SOUTH

Enumeration Area

TOWN OF DESERONTO (con.)

41 West Ward:-Comprising all that part of the town of Deseronto lying west of Centre Ward - West Ward - Polling Division No. 1:-Comprising all that part of West Ward lying north of Thomas Street and north of the south line of said street produced in a straight line westward to the western boundary of the town. West Ward - Polling Division No. 2:-Comprising all that part of West Ward lying south of Thomas Street and east of Green Street. West Ward Polling Division No. 3:-Comprising all that part of West Ward y Polling Division No. 3:-Comprising all that part of West Ward lying west of Green Street and south of Thomas Street and south of the south line of said Thomas Street produced in a Straight line to the western boundary of the town.

TOWN OF TRENTON

42-48 Polling Division No. 1:-Comprising the area included within a line commencing at the water's edge of the Bay of Quinte in the 7-13 centre of Campbell Street produced thence northerly along the said line to the northerly part of Princess Street inclusive, thence easterly along said line to the easterly boundary of the Town of Trenton, thence southerly along said boundary to the Bay of Quinte, thence westerly along the bank of the Bay of Quinte to the place of beginning. Polling Division No. 2:-Comprising the area included within a line commencing at the water's edge of the Bay of Quinte in the centre of Sidney Street, thence northerly along the centre of Sidney Street to the northerly part of Princess Street inclusive, thence easterly along said line to the centre of Byron Street thence coutherly to the centre of Campbell Street continuing southerly along the centre of Campbell Street to the bank of the Bay of Quinte, thence westerly along the Bay of Quinte to the place of beginning. Polling Division No. 3:-Comprising the area included within a line commencing at a point in the centre of Sidney Street where the lots on the northerly part of Princess Street begin, thence northerly along the centre of Sidney Street to the northerly boundary of the Town of Trenton, thence easterly along said boundary to the easterly boundary of the Town of Trenton, thence southerly along said boundary to the northerly part of Princess Street, thence westerly to the place of beginning.

(10)

PROVINCE OF ONTARIO

116 DISTRICT OF HASTINGS SOUTH

Enumeration Area

TOWN OF TRENTON (con)

43

44

Polling Division No. 4:-Comprising the area included within a line commencing at a point on the eastern bank of the Trent River where the Canadian National Railway crosses the said river thence northerly and easterly along the east bank of River Trent to the centre of Sidney Street, thence southerly along the centre of Sidney Street to the C.N.R. tracks, thence westerly along said tracks to the place of beginning. Polling Division No. 5:-Comprising the area included within a line commencing at a point where the centre of Dundas Street is intersected by the centre of Sidney Street, thence westerly along the centre of Dundas Street to the centre of Marmora Street, thence northwesterly along the centre of Marmora Street to Canadian National Railway tracks, thence easterly along the centre of Sidney Street, thence southerly along the centre of Sidney Street to the place of beginning.

Polling Division No. 6:-Comprising the area included within a line commencing at a point where the centre of Ferry Street is intersected by the centre of Marmora Street, thence southerly along the centre of Ferry Street to the easterly bank of River Trent, thence northwesterly along said bank to the C.N.R. tracks thence easterly along said tracks to the centre of Marmora Street, thence southwesterly along the centre of Marmora Street to the place of beginning. Polling Division No. 7:-Comprising the area included within a line commencing at a point where the centre of Sidney Street is intersected by the centre of Dundas Street, thence southerly along the centre of Sidney Street to the Bay of Quinte, thence northwesterly along the northerly bank of the Bay of Quinte and the easterly bank of River Trent to the centre of Ferry Street produced, thence northeasterly along the centre of Ferry Street to the centre of Marmora Street, thence southeasterly along the centre of Marmora Street to the centre of Dundas Street, thence easterly along the centre of Dundas Street to the place of beginning.

45

Polling Division No. 8:-Comprising the area included within a line commencing at a point where the centre of Stanley Street is intersected by the centre of Hollen Street, thence westerly along the centre of Stanley Street to the western boundary of the Town of Trenton, thence northerly along the western boundary to the northern boundary of the Town of Trenton, thence easterly along the northern boundary to the east bank of River Trent, thence southerly along the said bank to the centre of Hollen Street produced, thence southwesterly along the centre of Hollen Street produced to the place of beginning. Polling Division No. 9:-Comprising the area included within a line commencing at a point

PROVINCE OF ONTARIO

116 DISTRICT OF HASTINGS SOUTH

Enumeration Area

TOWN OF TRENTON (con.)

45 where the centre of William Street is intersected by the centre of Division Street, thence westerly along the centre of William Street to the centre of Dufferin Street, thence northerly along the centre of Dufferin. Street to the centre of Stanley Street thence northwesterly along the centre of Stanley Street to the centre of Hollen Street, thence northerly along the centre of Hollen Street to the easterly bank of River Trent, thence southeasterly along said bank to the centre of Division Street produced, thence southerly along the centre of Division Street produced to the place of beginning.

- 46 Polling Division No. 10:-Comprising the area included within a line commencing at a point where the centre of Division Street is intersected by the centre of Wragge Street, thence northerly along the centre of Division Street, produced to the easterly bank of River Trent, thence southeasterly along said bank to the centre of Foundry Street produced, thence southwesterly along the centre of Foundry Street, produced to the westerly bank of River Trent, thence southwesterly along the northerly bank of River Trent, thence southwesterly along the northerly bank of Bay of Quinte to the centre of Wragge Street thence westerly along the centre of Wragge Street to the place of beginning.
- 47 Polling Division No. 11:-Comprising the area included within a line commencing at a point where the centre of King Street is intersected by the centre of Division Street, thence westerly along the centre of King Street to the centre of Queen Street, thence southerly along the centre of Queen Street to the centre of Henry Street, thence westerly along the centre of Henry Street to the centre of Dufferin Avenue, thence northerly along the centre of Dufferin Avenue to the centre of William Street, thence easterly along the centre of William Street to the centre of Division Street, thence southerly to the place of beginning. Polling Division No. 12:-Comprising the area included within a line commencing at a point where the centre of Henry Street is intersected by the centre of Dufferin Avenue, thence westerly along the centre of Henry Street to the westerly boundary of the Town of Trenton, thence northerly along said boundary to the centre of Stanley Street, thence southeasterly to the centre of Dufferin Avenue produced, thence southerly to the place of beginning.

(12)

PROVINCE OF ONTARIO

116 DISTRICT OF HASTINGS SOUTH

Enumeration Area

TOWN OF TRENTON (con)

48

Polling Division No. 13:-Comprising the area included within a line commencing at the water's edge of the Bay of Quinte in the centre of Dufferin Avenue thence northerly to the centre of Henry Street, thence easterly along the centre of Henry Street to the centre of Queen Street, thence northerly to the centre of King Street, thence easterly to the centre of Division Street, thence southerly to the north bank of the Bay of Quinte, thence southerly along the said bank to the place of beginning. Polling Division No. 14:-Comprising the area included within a line commencing at the water's edge of the Bay of Quinte in the centre of Dufferin Avenue, thence westerly along the said water's edge to the western boundary of the Town of Trenton, thence northerly to the centre of Henry Street thence easterly to the centre of Dufferin Avenue, thence southerly to the place of beginning.

VILLAGE OF FRANKFORD

- 49,7./3 Polling Division No. 31:-Comprising all the village of Frankford. VILLAGE OF STIRLING
- 50,7-73 Polling Division No. 1:~Comprising all south of Front Street in the Village of Stirling

VILLAGE OF TWEED

- 51,1-6 Polling Divisions Nos. 1,2 and 3:-Comprising all of the Village Tweed.
- 52 ONTARIO SCHOOL FOR THE DEAF.

INDIAN RESERVE

53 Tyendings Indian Reserve.

(13)

PROVINCE OF ONTARIO

117 DISTRICT OF HURON NORTH

Enumeration Area

2

3

4

1-4

TOWNSHIP OF ASHFIELD

- Polling Division No. 1 Comprising Concessions 1, 2, to lot 7; including 1st 6 on Concession 2, E.D., and Concessions 3, 4 and 5 from Eastern Gravel Road to Side Lines 3 and 4, E.D., and Concession 6 lots 9, 10, 11 and 12, Concession 7, lots 10, 11 and 12, in the Eastern Division; also Polling Division No. 2 -Comprising Concession 6 from lot 8 E.D., to lot 1, W.D.; Concessions 8 and 9 from Eastern Gravel Road to lot 1, W.D.; Concession 10 from Division Line to Eastern Gravel Road.
- Polling Division No. 3 Comprising 11, 12, 13 and 14th Concessions, Eastern Division.
- Polling Division No. 4 Comprising Concession 1, from Side Lines 6 and 7 E.D., to Lake Shore doad; Concession 2 from lot 5, E.D., to Lake Shore Road; Concessions 3 and 4, from Side Lines 3 and 4, E.D., to Lake Shore Road; Concession 5, from lot 3, E.D. to lot 4, W.D., inclusive, and lot 6 S town plot to lot 4. N. town plot, inclusive, Port Albert Village. Polling Division No. 5 -Comprising Concessions 6, 7, 8 and 9, lot 2 W.D., to Lake Shore Road; 5th Concession, lot 4 W.D., to Lake Shore Road; and lots 5 to 24, inclusive, Lake Range.
- Polling Division No. 6 Comprising Concessions 10, 11, 12, 13 and 14, from Division line to lot 9, Western Division. Polling Division No. 7 - Comprising Concessions 10, 11, 12, 13 and 14, lot 10, W.D., to Lake Shore Road, and Lake Range from 25 to 45 inclusive.

TOWNSHIP OF COLBORNE

5.4 Polling Division No. 1 - Comprising Maitland Concession, Ben Miller Village, the Falls Reserve, Concessions 1, 2, 3, 4 in the Eastern Division and the following lots, viz.: 5, 6, 7, 8 on Concessions 1, 2, 3, 4, in the Mestern Division, and lot 9, on the 3rd Concession; also Polling Division No. 2 - Comprising Blocks A.B.C.D.E. and G., also lots 1, 2, 3, 4, in Concessions 1 to 4 inclusive, in the Mestern Division.

OENSUS 1931

PROVINCE OF ONTARIO

.

,

117 DISTRICT OF HURON NORTH

Enumeration Area	
6	TOWNSHIP OF COLBORNE (Con.) Polling Division No. 3 - Comprising Block F, Concessions 5 to 10 inclusive (save and except lots 9, 10, 11 on Concessions 9 and 10 W.D.); elso lots 1, 2, 3, 4 on Concession 11, and 2, 3, 4 on Concession 12, in the Mastern and Western Divisions; elso Polling Division No. 4 - Comprising the Lake Road east and west end Lake Shore Road, from lot 1 to boundary line; also Concessions 11, 12, 13, 14 Western Division (save and except lots 1, 2, 3 and 4, Concessions 11 and lots 2, 3, 4, on Concession 12); also lots 9, 10, 11 on Concessions 9 and 10, Western Division.
F -10	TOWNSHIP OF GREY Polling Division No. 1 - Comprising Concession 1, lots 1 to 37 inclusive; Concessions 2 to 4 inclusive, lots 1 to 17 inclusive; Concessions 5 to 6, lots 1 to 13, inclusive; also Polling Division No. 2 - Comprising Concessions 7 to 14, inclusive, lots 1 to 10 inclusive.
8	Polling Division No. 3 - Comprising Concessions 15 to 18, inclusive, lots 1 to 17 inclusive; also Polling Division No. 4 - Comprising Concessions 11 to 12, lots 26 to 35, inclusive; Concessions 13 to 14, lots 21 to 35, inclusive; -Concessions 15 to 18, inclusive, lots 18 to 35 inclusive.
9	Polling Division No. 5 - Comprising Concessions 5 and 6, lots 14 to 21 inclusive; Concession 7, lots 11 to 35 inclusive. Polling Division No. 6 - Comprising Concession 1, lots 38 to 70 inclusive; Concessions 2 to 4 inclusive, lots 18 to 35 inclusive; Concessions 5 and 6, lots 22 to 35 inclusive;
10	Polling Division No. 7 - Comprising Concession 9 - lots 11 to 19 inclusive; Concession 10, lots 11 to 19 and south $\frac{1}{2}$; lots 20 to 35 inclusive; Concessions 11 and 12, lots 11 to 25, inclusive; Concessions 13 and 14, lots 11 to 20 inclusive. Polling Division No. 8 - Comprising lots 11 to 35 inclusive Concession 8; lots 20 to 35 inclusive Concession 9 and the north $\frac{1}{2}$ lots 20 to 35 inclusive concession 10.
11-/6	TOWNSHIP OF HOWICK Polling Division No. 1 - Comprising from lot 18 north to Carrick Tp. on Concessions A to B; from lots 1 to 15, inclusive, in Concessions 12 to 18, inclusive.

(2

٠

4

•

OENSUS 1931

DROVINCE OF ONTARIO

٠

۲

ч**г**е

.

117 DISTRICT OF HUBON NORTH

Enumeration Area	
12	TOWNSHIP OF HOWICK (Con.) Polling Division No. 2 - Comprising Concessions 12 to 18 inclusive, from lot Noi 15 to Minto Township.
13	Polling Division No. 3 - Comprising from lot 7 to 12 inclusive, in Cons. 6 and 7, and lots 6 to 15 inclusive in Concessions 8, 9, 10 and 11; also Balling Division No. 5 - Comprising lots 1 to 6 inclusive in Concessions 6 and 7, and from lots 1 to 5, inclusive in Concessions 8, 9, 10 and 11.
14	Polling Division No. 4 - Comprising from lots 21 to 25 inclusive, Con. 6 from lots 21 to 35 inclusive, Con. 7 and from lot 21 to Minto Boundary inclusive on Cons. 8, 9, 10 and 11; also Polling Division No. 9 - Comprising lots 16 to 20 inclusive Con. 6; lots 13 to 20 inclusive, Con. 7; lots 16 to 20 inclusive in Concessions 8, 9, 10 and 11.
15	Polling Division No. 5 - Comprising from lot 30 to concessions O inclusive on A. and B., and all Concession C. to lot 20, inclusive, in Concessions 1, 2 and 3, and from lots 1 to 20, inclusive in Concessions 4 and 5, and from lots 13 to 15, inclusive, in Concession 6; also Polling Division No. 7 - Comprising lots 16 to 36 an Concession A, and lots 16 to 39, in Con. B., also lots 11 and 12 in Concession C.
16	Polling Division No. 6 - Comprising from lot 21, inclusive to Minto Township, in Concessions 1, 2, 3, 4 and 5, and from lot 26 inclusive, to Minto Township in Concessions 6 and 7.
17-19	TOWNSHIP OF MORRIS Polling Division No. 1 - Comprising lots 1 to 15, inclusive, in Concessions 7 to 10, inclusive except the portion belonging to Blyth Village; elso Polling Division No. 2 - Comprising lots 16 to 30, inclusive, in Concessions 7 to 10, inclusive.
18	Polling Division No. 3 - Comprising lots 1 to 11, inclusive in Concessions 6, 5 and south half of 4; also Polling Division No. 4 - Comprising lots 12 to 30 inclusive, in Concessions 6, 5 and 4 except that part belonging to the Village of Brussels.

.

PROVINCE OF ONTARIO

117 DISTRICT OF HURON NORTH

Reumeration

. Area

TOWNSHIP OF MORRIS (Con.)
19 Polling Division No. 5 - Comprising lots 1 to 30, inclusive, in Concession 1; elso Polling Division No. 6 - Comprising lots 31 to 60, inclusive, in Concession 1 and lots 16 to 30, inclusive, in Concessions 2 and 3, also part of the Township of Morris bounded es follows: On the north by Concession 1, lot 1 to 15, on the east by 15 and 16th sideroad, on the south by the south side of the north half of Concession four lots 1 to 11 inclusive and the south side of Concession three lots 12 to 15.

TOWNSHIP OF TURNBERRY

- 20-23 Polling Division No. 1 Comprising Concessions 8 to 12, inclusive west of lot 20, sll of the B. Concession and lots 5 to 10, inclusive, north river, in Concession 1, and the town plot of Wingham.
- Polling Division No. 2 Comprising lots 5 to 60, inclusive, in Concession 1, except the north 2 of lots 5 to 10; all of Concessions 2 and A; and from lot 25 to 34, inclusive, in Concession 0, lots 1 to 9, inclusive, in Concession 3; and lots 11 to 14, inclusive, in Concession 4.
- Polling Division No. 3 Comprising lots 1 to 10, inclusive, in Concession 4; lots 1 to 20, inclusive, in Concession 5 to 8, inclusive, and lots 11 to 24 in Concession C.
- 23 Polling Division No. 4 Comprising all of the 9, 10, 11 and 12 Concessions from lots 1 to 20, inclusive, and lots 1 to 10 in Concession C.

TOWNSHIP OF EAST WAWANOSH

24 25 Polling Division No. 1 - Comprising lots 36 to 41, inclusive, Concession 1; lots 35 to 42, inclusive, in Concession 2; and lots 33 to 42, inclusive, in Concessions 3 and 4; also Polling Division No. 2 - Comprising lots 32 to 42 inclusive, in Concession 5, and all lots in Concessions 6, 7, 8 and 9, east of River Maitland; also Polling Division No. 5 - Comprising lots 28 to 35, inclusive, in Concession 1, lots 28 to 34, inclusive, in Concession 2; lots 28 to 32, inclusive, in Concessions 3 and 4, and lots 28 to 31, inclusive in Concession 5.

OENSUS 1931

۲

.

٠

· .

**

ι

PROVINCE OF ONTARIO

117 DISTRICT OF HURON NORTH

 11. eest of Side Lines 33 to 34; Goncessions 12 and 13, east of River Meitland and Concession 14, east of lot 32; also Polling Division No. 4 - Comprising all the lots west of Maitland River, in Concessions 6, 7, 8, 9 in Concessions 10 and 11, west of Side line 33, 34 in Concession 12 and 13, west of River Meitland and in Concession 14, west of lot 33. TOWNSHIP OF WEST WAWANOSH Polling Division No. 1 - Comprising lots 13 to 16, inclusive, Concession 1; lots 13 to 20, inclusive, Concessions 2 and 3, lots 13 to 21, inclusive, Concessions 4 and 5; lots 13, Concession 6. and 7. Polling Division No. 2 - Comprising lots 17 to 27, inclusive; Concession 1, lots 21 to 27, inclusive; Concessions 2 and 3, lots 22 to 27, inclusive, Concession 4; lots 26 and 27, inclusive; Concession 5. Polling Division No. 3 - Comprising lots 14 to 21, inclusive, Concession 5. Polling Division No. 4 - Comprising lots 14 to 21, inclusive, Concession 5, lots 22 to 27, inclusive, Concessions 2 and 3, lots 22 to 27, inclusive, Concession 4; lots 22 to 25, inclusive, Concession 5; lots 22 to 27, inclusive, Concessions 6, 7, 8 and 9. Polling Division No. 4 - Comprising lots 13 to 27, inclusive, Concessions 10 and 11; also Polling Division No. 5 - Comprising lots 13 to 27, inclusive, Concessions 12, 13 and 14. TOWN OF GODERICH Polling Division No. 1 - Comprising as follows: Bounded on the north by the square; on the west by South Street; on the south by Britannia Road; and northeest by Toronto Street, Elgin 	Enumeration Area	
 26-27 Polling Division No. 1 - Comprising lots 13 to 16, inclusive, Concession 1; lots 13 to 20, inclusive, Concessions 2 and 3, lots 13 to 21, inclusive, Concessions 4 and 5; lots 13, Concessions 6 and 7. 27 Polling Division No. 2 - Comprising lots 17 to 27, inclusive; Concession 1, lots 21 to 27, inclusive; Concessions 2 and 3, lots 22 to 27, inclusive, Concession 4; lots 26 and 27, inclusive Concession 5. 28 Polling Division No. 3 - Comprising lots 14 to 21, inclusive, Concessions 6 and 7; lots 13 to 21, inclusive, Concessions 8 and 9; also Polling Division No. 6 - Comprising lots 22 to 25, inclusive, Concession 5; lots 22 to 27, inclusive, Goncessions 6, 7, 8 and 9. 29 Polling Division No. 4 - Comprising lots 13 to 27, inclusive, Concessions 10 and 11; also Polling Division No. 5 - Comprising lots 13 to 27, inclusive, Concessions 12, 13 and 14. TOWN OF GODERICH \$0-33 Polling Division No. 1 - Comprising as follows: Bounded on the north by the square; on the west by South Street; on the south by Britannia Road; and northeast by Toronto Street, Elgin 	25	River Maitland and Concession 14, east of lot 32; also Polling Division No. 4 - Comprising all the lots west of Maitland River, in Concessions 6, 7, 8, 9 in Concessions 10 and 11, west of Side line 33, 34 in Concession 12 and 13, west of River Maitland and
 Concession 1, lote 21 to 27, inclusive; Concessions 2 and 3, lots 22 to 27, inclusive, Concession 4; lots 26 and 27, inclusive Concession 5. Polling Division No. 3 - Comprising lots 14 to 21, inclusive, Concessions 6 and 7; lots 13 to 21, inclusive, Concessions 8 and 9; also Polling Division No. 6 - Comprising lots 22 to 25, inclusive, Concession 5; lots 22 to 27, inclusive, Concessions 6, 7, 8 and 9. Polling Division No. 4 - Comprising lots 13 to 27, inclusive, Concessions 10 and 11; also Polling Division No. 5 - Comprising lots 13 to 27, inclusive, Concessions 10 and 11; also Polling Division No. 5 - Comprising lots 13 to 27, inclusive, Concessions 10 and 11; also Polling Division No. 5 - Comprising lots 13 to 27, inclusive, Concessions 12, 13 and 14. TOWN OF GODERICH Polling Division No. 1 - Comprising as follows: Bounded on the north by the square; on the west by South Street; on the south by Britennia Road; and northeast by Toronto Street, Elgin 	26 - 29	Polling Division No. 1 - Comprising lots 13 to 16, inclusive, Concession 1; lots 13 to 20, inclusive, Concessions 2 end 3, lots 13 to 21, inclusive, Concessions 4 and 5; lots 13,
 Concessions 6 and 7; lots 13 to 21, inclusive, Concessi. 18 8 and 9; also Polling Division No. 6 - Comprising lots 22 to 25, inclusive, Concession 5; lots 22 to 27, inclusive, Concessions 6, 7, 8 and 9. Polling Division No. 4 - Comprising lots 13 to 27, inclusive, Concessions 10 and 11; also Polling Division No. 5 - Comprising lots 13 to 27, inclusive, Concessions 12, 13 and 14. TOWN OF GODERICH Polling Division No. 1 - Comprising as follows: Bounded on the north by the square; on the west by South Street; on the south by Britannia Boad; and northeast by Toronto Street, Elgin 	27	Concession 1, lots 21 to 27, inclusive; Concessions 2 and 3, lots 22 to 27, inclusive, Concession 4; lots 26 and 27, inclusive,
Concessions 10 and 11; also Polling Division No. 5 - Comprising lots 13 to 27, inclusive, Concessions 12, 13 and 14. TOWN OF GODERICH 90-33 Polling Division No. 1 - Comprising as follows: Bounded on the north by the square; on the west by South Street; on the south by Britannia Boad; and northeast by Toronto Street, Elgin	58	Concessions 6 and 7; lots 13 to 21, inclusive, Concessians 8 and 9; also Polling Division No. 6 - Comprising lots 22 to 25, inclusive, Concession 5; lots 22 to 27, inclusive, Concessions
90-33 Polling Division No. 1 - Comprising as follows: Bounded on the north by the square; on the west by South Street; on the south by Britennia Boad; and northeast by Toronto Street, Elgin	29	Concessions 10 and 11; also Polling Division No. 5 - Comprising
Bounded on the north by East Street; on the west by the Square; on the southwest by Kingston Street, Elgin Avenue, and Toronto; and on the southeast by Britannia Road and Maitland Road; also Polling Division No. 3 - Bounded on the north by Nelson Street; on the west by North Street and the Square; on the south by East Street; and on the east by Cambria Road.	-	Folling Division No. 1 - Comprising as follows: Bounded on the north by the square; on the west by South Street; on the south by Britannia Road; and northeast by Toronto Street, Elgin Avenue, and Kingston Street; also Folling Division No. 2 - Bounded on the north by East Street; on the west by the Square; on the southwest by Kingston Street, Elgin Avenue, and Toronto; and on the southeast by Britannia Road and Maitland Road; also Folling Division No. 3 - Bounded on the north by Nelson Street; on the west by North Street and the Square; on the south by

(5

DENSUS 1931

PROVINCE OF ONTARIO

117 DISTRICT OF HURON NORTH

Enumeration Area TOWN OF GODERICH (Con.) 31 Polling Division No. 4 - Bounded on the North by Anglesea Street; on the west by North Street; on the south by Welson Street; and on the east by the River Meitland. Polling Division No. 5 -Bounded on the north by the River Maitland; on the west by Lake Huron; on the south by Ship Street, Cobourg Street and West Street, and on the east by the Square and North Street. 32 Polling Division No. 9 - Bounded on the northwest by Britannia Road; on the southwest by Huron Road; and on the southeast by the Mill Road or Goderich Township, and on the northeast by the River Maitland; also Polling Division No. 10 - Bounded on the north by Nelson Street; on the west by Cambria Road; and on the south by East Street and on the east by the River Meitland; elso Polling Division No. 11 - Bounded on the north by the River Maitland; on the west by North Street; on the south by Anglesea Street; and on the east by the River Maitland; also Polling Division No. 12 - Bounded on the north by Nest Street, Cobourg Street and Ship Street; on the west by Lake Huron; and on the south by Britannia Road; and on the east by Wellington Street.

J3 Polling Division No. 6 - Bounded on the north by West Street; and on the east by South Street and the Sauare; on the west by Wellington Street; on the southby Britannia Road; also Polling Division No. 7 - Bounded on the north by Britannia Road; on the west by Lake Huron; on the south by Goderich Township; and on the east by South Street; also Polling Division No. 8 - Bounded on the north by Britannia Road; on the west by South Street; on the south by the Township of Goderich; and on the northeast by the Huron Road.

TOWN OF WINGHAM

Polling Division No. 1 - Comprising that part of the town west of Josephine Street, end south of John Street. Polling Division No. 3 - Comprising that part of the town west of Josephine Street and north of John Street.

Polling Division No. 2 - Comprising that part of the town east of Josephine and south of John Street. Polling Division No. 4 -Comprising that part of the town east of Josephine Street and north of John Street to Patrick Street. Polling Division No. 5 -Comprising that part of the town lying east of Josephine Street and north of Alfred Street and C.T.R. Reilway and continuation thereof; also Polling Division No. 6 - Comprising that part of the town east of Josephine Street and north of Patrick Street to Alfred Street and C.N.R.Reilway.

, ,

35 20-23 (6

PROVINCE OF ONTARIO

×.

m

117 DISTRICT OF HURON NORTH

.

Baumerstion Area	
36,17-19	VILLAGE OF BLYTH Polling Divisions Nos. 1 end 2 - Comprising all of the Village of Blyth.
37,7-10	VILLAGE OF BRUSSELS Polling Division Nos. 1, 2 and 3 - Comprising all of the Village of Brussels.

PROVINCE OF ONTARIO

118 DISTRICT OF HURON SOUTH

Enumeration Area

4

GODERICH TOWNSHIP

- 1-6 Polling Division No. 1 Comprising and containing all that part of the Township of Goderich, commencing at lake shore at the line between Goderich Town boundary and the Township, thence south along the several windings of the said lake shore to the line between lots 25 and 26, thence east along said line to line between 4th and 5th Concessions, thence north along said line until it touches the line between lot 8 in the Maitland Concession and Concession B, thence along said line to the River Maitland, thence northwest along said river to the boundary of the Town of Goderich, thence along said line to the Huron Road, thence from said road along the boundary line between the Town and Township of Goderich to the place of beginning.
- Polling Division No. 2 Comprising and containing all that part of the Township of Goderich, commencing at the River Maitland, at the line between lot 8 in the Maitland Concession and Concession B, thence along said line, to the line between the 4th and 5th Concession, thence south along said line between lots 25 and 26; thence east along the said line to the line between the 8th and 9th Concession, thence east along said line between Lots 20 and 21, thence east to the River Maitland, thence along the several windings of the said river to the place of beginning.
- Polling Division No. 3 Comprising and containing all that part of the Township of Goderich, Commencing at the Lake shore at the line between lots 25 and 26 thence along the lake to the boundary of the Village of Bayfield, thence along said boundary to the Bayfield River, thence along said river to the line between lots 17 and 18, thence along said line, to the line between the 8th and 9th Concessions, thence north along the said line to the line between lots 25 and 26, thence west to the place of beginning.
 - Polling Division No. 4 Comprising and containing all that part of the Township of Goderich, commencing at side road between lots 35 and 36, on the 9th Concession, thence along said line to the Bayfield River, thence along the windings of the said river to the boundary of the Town of Clinton, then along said boundary to the Bayfield Concession, then along Bayfield Concession to the side line at the L. H. & B. railway, thence along said line to the place of beginning.

(1)

PROVINCE OF ONTARIO

118 DISTRICT OF HURON SOUTH

Enumeration Area

5

GODERICH TOWNSHIP (Oon.)

- Polling Division No. 5 Comprising and containing all that part of the Township of Goderich, commencing at River Maitland, line between lots 21 and 32, Maitland Concession, thence west along said line to the line between the 8th and 9th Concessions, thence south along said line to the Centre Road (known as the Cutts Line), thence along north side of said Cutt Line to the Village of Holmesville, thence along the east side of the Huron Road to the Town of Clinton, thence along the boundary of the township to the north branch of the Maitland River, thence along said river to the place of beginning.
- Polling Division No. 6 Comprising and containing all that part of the Township of Goderich, commencing at the line between lots 25 and 26, (Cut Line), thence south along the line between the 8th and 9th Concessions to the side line between lots 35 and 36, on the 9th Concession, thence east along said line to the Bayfield Concession, thence along the Bayfield Concession to the boundary of the Town of Clinton, thence along the boundary to the Huron Road, thence along the west side of Huron Road to Holmesville, thence along the south side of the Cut Line to the place of beginning.

HAY TOWNSHIP

- 7-/3 Polling Division No. 1 Comprising the 1st Concession from lots 1 to 15, inclusive; the 2d, 3d, 4th and 5th Concessions from 3 to 15, inclusive; 6th and 7th Concessions from lot 3 to 10, inclusive; and south boundary from lots 4 to 11, inclusive. Polling Division No. 7 - Comprising Concession 5 from lots 16 to 28, inclusive; Concessions 6 and 7, from lots 11 to 28, inclusive; north boundary from lots 7 to 15, inclusive.
- 8 Polling Division No. 2 Comprising the 1st Concession from lots 16 to 39, inclusive; Concessions 2, 3 and 4 from lots 16 to 26, inclusive; north boundary from lots 3 to 6 inclusive.
- 9 Polling Division No. 3 Comprising Concessions 5 to 13, inclusive from lots 20 to 25, inclusive, and north boundary from lots 16 to 25, inclusive.

(2

PROVINCE OF ONTARIO

118 DISTRICT OF HURON SOUTH

.

۶

Enumeration Area	
10	HAY TOWNSHIP (Con.) Polling Division No. 4 - Comprising 8th, 9th, 10th and 11th Concessions from lots 8 to 20, inclusive and 12th and 13th Concessions from lots 10 to 20, inclusive.
11	Polling Division No. 5 - Comprising Concessions 14 and 15 from lots 6 to 28 inclusive; Concession 16 from lots 6 to 11, inclusive; Concession 17 from lots 6 to 8 inclusive; north boundary from lots 26 to 30, inclusive.
12	Polling Division No. 6 - Comprising 8th, 9th, 10th and 12th Concessions from lots 3 to 8, inclusive; 11th and 13th Conces- sions from lots 3 to 10, inclusive, 14th, 15th, 16th and 17th Concessions from lots 3 to 5 inclusive; and south boundary from lots 12 to 34 inclusive.
13	Polling Division No. 5 - Comprising L.R.E. and W. Concessions from lots 1 to 32, inclusive.
14-19	HULLETT TOWNSHIP Polling Division No. 1 - Comprising that part of the Township within the following boundaries, that is to say: Bounded on the south by the Town Line of Hullett and Tuckemmith; on the east by the Town Line of Hullett and McKillop; on the north by the Blind Line between Concessions 7 and 8; on the west by side lines 15 and 16.
15	Polling Division No. 2 - Comprising that part of the Township within the following boundaries, that is to say: Bounded on the south by Blind Line between Concessions 7 and 8; on the east by the Town Line of Hullett and McKillop; on the north by the Town Line of Hullett and Morris; on the west by sidelines 15 and 16.
16	Polling Division No. 3 - Comprising that part of the Township within the following boundaries, that is to say: Bounded on the south by the Town Line of Hullett and Tuckersmith; on the east by sidelines 15 and 16; on the north by the Blind Line between Concessions 7 and 8; on the west by the sidelines 25 and 26; on the southwest by the Town of Clinton. Polling Division No. 4 - Comprising that part of the Township within the following boundaries, that is to say: Bounded on the south by the Blind Line between Concessions 7 and 8; on the east by sidelines 15 and 16; on the north by the Town Line between Hullett and Morris, of the Town Line of Hullett and Blyth and the Town Line of Hullett and East Wawanosh; on the west by sidelines 25 and 26.

(3

PROVINCE OF ONTARIO

118 DISTRICT OF HURON SOUTH

	HULLETT TOWNSHIP (Con.)
17	Folling Division No. 5 - Comprising that part of the Township within the following boundaries, that is to say: Bounded on the west and south by the boundary of Hullett and Goderich Townships; on the east by sidelines 25 and 26; on the north by the Blind Line between Concessions 7 and 8, lots 25 to 30, inclusive, and by the Blind Line between Concessions 9 and 10, lots 31 to Base Line.
18	Polling Division No. 6 - Comprising that part of the Township within the following boundaries, that is to say: Bounded on the south by the Blind Line between Concessions 9 and 10; on the east by sidelines 25 and 26; on the north by the Town line of Hullett and Mast Wawanosh from lots 26 to 30, and the Blind Line between Concessions 13 and 14 from lots 31 to 35, inclusive also lots 39 to 40, Concessions 10 and 11, be included in same on the west by sidelines 35 and 36.
19	Polling Division No. 7 - Comprising that part of the Township within the following boundaries, that is to say: Bounded on t north by the boundary line between Hullett and Wawanosh; on the east by sidelines 35 and 36; on the south by the Blind Line between Concessions 11 and 12; on the west by the Maitland Biv and that lots 31 to 36, inclusive, in Concession 14, be includ- in Polling Subdivision No. 7.
20 - 23	McKILLOP TOWNSHIP Polling Division No. 1 - Comprising that part of the Township from lots 1 to 17, both inclusive, and from 1st to 7th Conces- sions, both inclusive.
21	Polling Division No. 2 - Comprising that part of the Township from lots 18 to 35, both inclusive, and from 1st to 8th Concessions, both inclusive.
22	Polling Division No. 3 - Comprising that part of the Township from lote 1 to 18, both inclusive, and from the 8th to the 14th Concessions, both inclusive.
23	Polling Division No. 4 - Comprising that part of the Township from lots 19 to 35, both inclusive, and from the 9th to the 14 Concessions, both inclusive.

.

;

PROVINCE OF ONTARIO

118 DISTRICT OF HURON SOUTH

Enumeration <u>Area</u>	
8 2 - بانع	STANLEY TOWNSHIP Polling Division No. 1 - Comprising lots in Concessions 1, 2, 3, 4 and 5, north of side roads 20 and 21.
25	Polling Division No. 2 - Comprising lots in Concessions 1, 2, 3, 4 and 5, between Side Roads 10 and 20. Polling Division No. 3 ~ Comprising lots on Concessions 1, 2, 3, 4 and 5, from S. B. to Side Road 10, and lots 1 to 11, S.B.
26	Polling Division No. 4 - Comprising lots on Concession ⁸ 6, 7, 8 and 9, also lots 9 to 23 B.R.N. and B.R.S., and 12 to 15 on the South Boundary.
27	Polling Division No. 5 - Comprising lots on Concessions 9 to 11 with lots 4 to 8, B.R.N. and B.R.S., also 16 to 20 on S.B.
58	Polling Division No. 6 - Comprising lots on Concessions 12, 13, L.R.M., and L.R.W., from Side Road 5 to Bayfield Road, Polling Division No. 7 - Comprising lots 21 to Lake S.B. and lots on 12, 13, L.R.B., and L.R.W., to Side Road 5. Polling Division No. 8 - Comprising all of the Village of Bayfield.
29-37	STEPHEN TOWNSHIP Polling Division No.1 - Comprising lots 1 to 12, Concessions 1, 2 and 3 to 5, Concession 4, and lots 6 and 7, Concession S.B.
30	Polling Division No. 2 - Comprising lots 13 to 20, Concession 1, lots 13 to 25, Concession 2; and lots 13 to 23, Concession 3; ; lots 16 to 23, Concessions'4 and 5; lots 2 to 11, North B.
31	Polling Division No. 3 - Comprising lots 6 to 15, Concession 4; lots 3 to 15, Concession 5; lots 10 and 11, Concession 6; lots 8 and 9, Concession S.B.
32	Polling Division No. 4 - Comprising lots 3 to 9, and 12 to 23, Concession 6, lots 3 to 23, Concessions 7, 8 and 9; lots 12 and 13, N.B.; and 10 to 17, S.B.
33	Polling Division No. 5 - Comprising lots 3 to 18, Concessions 10, 11, 12 and 13, and 18 to 26, S.B. Concession.
34	Polling Division No. 6 - Comprising lots 13 to 33, N.B.; north half of lot 33, Concession 9, lots 19 to 23, Concessions 10, 11, 12 and 13, lots 16 to 23, Concessions 14 and 15; lots 21 to 23, Concessions 16 and 17.

٠

• ~ `

OENSUS 1931

PROVINCE OF ONTARIO

118 DISTRICT OF HURON SOUTH

Area	
76	STEPHEN TOWNSHIP (Cen.) Polling Division No. 7 - Comprising lots 3 to 15, Concessions 14
35	and 15; lots 3 to 20. Concessions 16 and 17; lots 27 to 33. S.B.
	lots 10 to 17, Concessions 18 to 19.
36	Polling Division No. 8 - Comprising lots 3 to 9, Concession 18; and lots 3 to 10, in Concessions 19, 20 and 21; and 9 to 19;
	Concersion 22, and Settle and from 34 to rear in C.D. Concession.
37	Polling Division No. 9 - Comprising lots 15 to 23, Concessions 18 and 19; lots 11 to 23 Concessions 20 and 21; lets 1 to 8, 22
	and Sauble Concession; Concessions L.R.E. and L.R.W.; A and B; from lots 33 to westerly limit on north boundary.
	TUCKERSMITH TOWNSHIP inclusive,
38-43	Polling Division No. 1 - Comprising lots 1 to 9/ Concession 1;
	lots 1 to 10, inclusive, Concession 2; lots 1 to 13, Concession
	3; lots 1 to 14 Concessions 4 and 5, H.R.S., lots 30 And 32,
	Concession 6, L.R.S.; lets 29 and 31, Concession 7, L.R.S.; and all that perties of Egmondville, east of Centre St.
39	Polling Division No. 2 - Comprising lots 13 to 20, inclusive,
·	Concession 1, H.R.S.; lots 11 to 20, inclusive, Concession 2,
	H.R.S.; and lots 14 to 20, Concession 3, H.R.S.; and all that
	pertion of Egnondville west of Centre Street.
40	Polling Division No. 3 - Comprising all the lots in Concessions
	1, 2, 3 and 4 H.R.S.; west of let 20, and all the lots in
	Concessions 1, 2 and 3, L.R.S., north of lot 38.
41	Pelling Division No. 4 - Comprising lots 21 to 38, inclusive, in
	Concessions 1, 2 and 3, L.R.S.; lets 26 to 32, inclusive, in
	Concessions 4 and 5, L.R.S.; lots 29 to 31, Concession 6, L.R.S.; lats 21 to 25, Concession 5, H.R.S., and lats 19 and 20,
	Concession 4, H.R.S.
ha	
42	Polling Division No. 5 - Comprising lets 1 to 20, inclusive, in Concession 1, 2 and 3, L.R.S., all of Concessions 12, 13, 14 and
	15, H.R.S., also south part of lot 9, Concession 11, H.R.S.
43	Polling Division No. 6 - Comprising the 5th, 7th, 8th, 9th, 10th
-	and 11th Concessions, H.R.S., and lots 15 to 25, inclusive, in
	the 4th Concession; lots 24 and 25 in the 5th Concession, L.R.S.

.

Ľ

OENSUS 1931

PROVINCE OF ONTARIO

118 DISTRICT OF HURON SOUTH

Enumeration Area

USBORNE TOWNSHIP 44-47 Polling Division No. 1 - Comprising lots 1 to 15, inclusive, in Concessions 1, 2, 3, 4, together with lot A, Concession 4. Polling Division No. 5 - Comprising lots 6 to 15, inclusive, in Concessions5, 6, 7, 8, 9 and lots 6 to 12, inclusive, in Concession 10.

- Polling Division No. 2 Comprising lots N¹/₂ 21 to 25, inclusive, Concession 1; lots 16 to 25, inclusive, Concessions 2 and 3; lots 16, 17, 18, 23, 24, 25, Concessions 4, 5, 6, 7, together with lots 5 to 12, inclusive, N and S Thames Road.
- Polling Division No. 3 Comprising lots 26 to 35, inclusive, Concessions 1, 2, 3, 4; lots 26 to 31, inclusive, Concession 5; lots 26 to 30, inclusive, Concession 6; lots 26, 27, 28, Concession 7, together with lots 23 to 30, inclusive, N.E.B.
 Polling Division No. 4 - Comprising lots 16, 17, 18, 23, 24, 25, 26, in Concession 8, and lots 16, 17, 18, 23, 24, 25, 26, in Concession 8, and lots 16, 17, 18, 23, Concession 9, and lots 13 - 18, inclusive, in Concessions 10 and 11; and lots 16 to 18 inclusive, in Concessions 12 to 15, inclusive; lots 13 to 27, S.T.R., lots 13 to 21 N.T.R., together with lots 11 to 22, inclusive, N.E.B.
- Polling Division No. 6 Comprising lots A to 5, inclusive, Concession 5; lots C to 5, Concession 6; lots E to 5, inclusive, Concession 7; lots G to 5, Concession 8; lots E to 5, inclusive, Concession 9; lots B to 5, Concession 10; lots 7 to 14, inclusive, S.W.B. together with lots 21 to 22, S.E.B.
 Polling Division No. 7 - Comprising lots 2 to 12, inclusive, Concession 11; lots 7 to 15, inclusive, Concession 12; lots 8 to 15, inclusive, Concession 13, lots 11 to 15, inclusive, Concession 14; lots 14 to 15, inclusive, Concession 15; together with lots 1 to 20, inclusive S.E.B.
- hg-51 OLINTON (TOWN)

1-6 Polling Division No. 1 - All that portion of the Town of Olinton described as follows: Commencing at the limit of the Corporation on the Gravel Road or Albert Street; thence along Albert Street to Onterio Street, thence along Ontario Street to the Corporation limit; thence along said limit to the place of beginning.

PROVINCE OF ONTARIO

118 DISTRICT OF HURON SOUTH

Enumeration Area CLINTON (TOWN) (Con.) Цq Polling Division No. 2 - All that portion of the Town of Olinton described as follows: Commencing at the corner of Ontario and King Sts. 1 themce elong Ontario St. to the Corporation Limit. thence along said limit to King St., thence along King St. to the place of beginning. 50 Polling Division No. 3 - All that portion of the Town of Olinton desdribed as follows: Commencing at the corner of Huron and King Streets, thence along King Street to the Corporation Limit, thence elong said limit to Huron Street, thence along Huron Street to the place of beginning. Polling Division No. 4 - All that portion of the Town of Olinton 51 described as follows: Commencing at the corner of Huron and Albert Streets, thence along Albert Street to the Corporation limit, thence along said limit to Huron Street, thence along Huron Street to the place of beginning. SRAFORTH (TOWN) 52-54 Polling Division No. 1 - Comprising that part of the North Ward west of Sparling St., from Market St. to John St., west of Main 38-43 St., from John St. to Goderich St., and west of William St. from Goderich St. to James St. Polling Division No. 2 -Comprising that part of the North Ward west of Main St. and north of Goderich St. from Main St. to West William St. and north of James St. from West William St. west to the limits of the Corporation, Polling Division No. 3 - Comprising that part of the East Ward 53 situated wast of Mein Street and north of Gouinlock St., from Main St. to Victoria St. and north of Goderich St., from Victoria St., east to the limits of the Corporation. Polling Division No. 4 - Comprising that part of the Mast Ward situated east of Main Street and south of Gouinlock from Main St. to Victorie St., and south of Goderich St. from Victoria St. east to the limits of the corporation. 54 Polling Division No. 5 - Comprising that part of the South Ward situated west of Main Street and south of Market Street, from Main Street to Jervie Street, and south of Grand Trunk Railways west to the limits of the Corporation. Folling Division No. 6 -Comprising that pert of the South Ward bounded on the east by Main Street, on the north by John Street, thence south to Market

Street, thence west to the western limits of the Corporation, and bounded on the south by Market Street from Main Street to Jarvis

(8

OENSUS 1931

PROVINCE OF ONTARIO

118 DISTRICT OF HURON SOUTH

Enumeration Area	
54 (Con.)	SEAFORTH (TOWN) (Con.) Street, thence south to Canadian National Reilway, thence west to the western limits of the Corporation.
55,5% 29.37	EXPTER VILLAGE Polling Division No. 1 - Comprising that portion of the Village Exeter, south of Huron Street and west of Main St. to and including the south side of Ann St. and the east side of Main to and including the south side of James Street to the Eastern limit. Polling Division No. 2 - Comprising that part of the Village of Exeter west of Main Street from and including the north side of Ann Street to and including the south side of Gidley Street, and on the west side of Main from and including the north side of James Street to and including the south side of Laughall Street.
56	Polling Division No. 3 - Comprising that portion of the Village of Exeter, west of Main Street from and including the north side of Gidley Street to south of Mill Road, and on the east

side of Gidley Street to south of Mill Road, and on the east side of Main from and including the north side of Laughall Street to south of Mill Road. Polling Division No. 4 -Comprising that portion of the Village of Exeter, east and west sides of Main Street, from and including the north side of Mill Street to North Boundary.

57HENSALL VILLAGE7-13Comprising all of the Village of Hencell.

DIST. OF MATTAILLIAN KENORA - RAINY RIVER DISTRICT 119 ONTARIO 1931 1. McIrving Twp. & Village 2., Toddick & Crozier Twps. Woodyatt & Devlin Twps., La Vallee Village, Devlin Village 3. Burriss Twp. 4. 5. Miscampbell & Dance Twps. 6. Lash & Aylesworth Twps., Emo Village + 3-10 (1) a incide 7. Carpenter Twp. 8. Kingsford & Fleming Twps. 9. Roseberry & Shenston Twps., Barwick Village 10, Dobie, Mather & Barwick Twps., Barwick Village 11. Potts, Richardson & Tait Twps., Chapple 12. Morley & Patullo Twps., Stratton Village 13. Dilke Twp., Pinewood Village -23 14. - Nelles & Sutherland Twps. 15. Worthington Twp. Sleeman Village 16. Blue Twp. 17. Atwood & Curran Twps. 18. Spohan & Pratt Twps. 19. McCrosson'& Tovell Twps., Birgland Village 20. Dewart, Sifton & Morson Twps. 21. Unorganized Terr., incl. Villages of Nickle Lake, Bears Pass, Rainy Lake & Rocky Inlet, Making day, their B, flack &, fin fl, franten leuns, a with RI, Cancarit, big line his click to the his block of pipe sten to dever Pro Haution to ~ⁱ 22. Unorganized Terr. including Crylly Village, Glenorchy Village, Mine Centre, Farrington Village, Kettle Falls 23. to 27. Fort Frances Town /, 5, 2, 4 11 28. Rainy River Town /13-17, 18, 12, 29. ⁴ Indian Reserves, Ignace, Rat Portage, Shoal Lake, North West Angle, Big Island, Assabaska, Whitefish Bay, Islington, Wabuskang, Grassy ż٠ Narrows, Wabigoon & Eagle Lake · · · / . ,

100.816

KENORA DIST. OF FORT WILLIAN

ONTARIO 1931

1

ľ

DISTRICT 119 B.

	31 - (Unorganized, Lake of the Woods Terr., French Portage, Lobstick Bay, Fox Island, Echo Bay, Nester Falls, Corkscrew Island, Bigsby Island, Sabaskong Bay, Berjlund Pt., Longe Pt., Big Narrows Island, Rud Bay, Rost AN Shoal Lake, Treaty Island, Centre Island, Alexander Island, Haas Island, Whitefish Bay, Highcroft Island, High Bluff, Crow Lake, Pulford Island, Carruthers Island, Thompson Island, Sturgeon Lake, Deer Lake, Dryberry Lake, French Narrows, Yellow Girl, Queen Island, Mouse Island, Fraser Island, Pipestone Island, Kipling Island, Sultana Island, Royal Island, Clearwater Bay, Stratton, Government Rd. & Hwy. Walker Island, Southworth, 43 Southward & Melgund Twps. & Surronding Territory, Jeniand, Moted Mack, Kangton
	32,	Van Horne, Aubrey & Temple Twps., Eagle River, Constant Swe, Amance, Martal Zealand, Wainwright, Britton & Southorth Twps., Wabigoon Village
		the second to depend the Bullon Time Outbell
	35;	Redvers, Wauchope, Wabigoon, Rower, Ladysmith & Burlier Taps., entroit Village, Richan Village, Amesdale Village, Millidge, Ceart, Baileyt, clayt, American, Survikum, Taygert, aider to Sandford, Mutrie, Langton, Wabigoon, Eton & Rugby Twps., Cage L.
4	36.	Unorganized Terr. between Quibell & Brinka, C.N. Rly., Scovil & Edison, C.P. Rly., Me Miclan, Hawk K., Helye, Pine, Parymond, Shicket, Amellie 19, Daniel K., Jahansah , Costen K. Haycock & Jaffrey Twps.
	•	Pettypiece, Redditt & Melick Twps.
,	39.	Pellat & Umbach Twps.
		Unorganized Terr., Kolman, Waldof, Busteed & Ingolf Village, Recorption
	1.1.	Unorganized Terr., Malachie, Minaki, Otter Lake, White, Norman, Wade & Ena
	42.	Redditt Twp. & Village, Me Diterh, Brinka, Garlane, Jones, Varel, Engen, Dryden Town (Von Vernil) 33, Manag Tiancours
эа,	43.	Dryden Town - (You Vernie) 33,
29	44.	Keewatin Town Out My
35	45-5	7Kenora Town, Centre & West Wards, June 1977
ı	52.	The Devel Frances Agency Manita, Cautcheching, Naicatchewenin.
	42-	Indian Solvest at Misdalash, Dad 1999
1969 1 1999		요즘 수 있는 것 같은 것 같은 것은 것은 것은 것은 것을 받았는 것 같은 것 같이 가지 않는 것 같이 많이 많이 많이 없다. 하나 하나 나는 말했다.

7

PROVINCE OF ONTARIO

119 KENORA - RAINY RIVER

Enumeration Area	· · ·
	RAINY RIVER 119 A
1	Comprising the Township of McIrvine.
2	Comprising the Townships of Roddick, Crozier - excepting the Town of Fo rt Fra nces.
3	Comprising the Townships of Woodyatt and Devlin.
4	Comprising the Township of Burriss.
5	Comprising the Townships of Miscampbell and Dance (Unorganized)
6	Comprising the Townships of Lash and Aylesworth.
7	Comprising the Township of Carpenter.
8	Comprising the Townships of Kingsford and Fleming.
9	Comprising the Townships of Roseberry and Shenston.
10	Comprising the Townships of Dobie, Mather and Barwick.
11	Comprising the Townships of Potts, Richardson and Tait.
12	Comprising the Townships of Morley, and Patullo. Sifton (20)
13	Comprising the Township of Dilke.
14	Comprising the Townships of Nelles and Sutherland.
15	Comprising the Township of Worthington.
16	Comprising the Township of Blue
17	Comprising the Townships of Atwood, Cuart - excepting the Town of Rainy River.
18	Comprising the Townships of Spohan, and Pratt.
19	Comprising the Townships of McCrosson and Tovell.
20	Comprising the Townships of Dewart, Mathieu, Sifton and Morson, together with unorganized territory North and West to the boundary of Rainy River District.

^ -

٠

PROVINCE OF ONTARIO

119 KENORA - RAINY RIVER

Enumeration Area RAINY RIVER 119 A (con.) 21 Comprising all the territory bounded as follows: On the North by the boundary of Rainy River Territorial District - On the West by the Townships of Mathieu and Dewart - On the South by the Townships of Richardson, Potts, Fleming, Dance, Miscampbell, McIrvine and the International line - On the east by the Sixth Meridian. 22 Comprising all that territory bounded as follows: On the North by the boundary of Rainy River Territorial District - On the West by the Sixth Meridian - On the East by the Fifth Moridian and on the South by the International boundary. TOWN OF FORT FRANCES 23-27 / Polling Sub-Divisions Nos. 46 and 47:-Comprising the Town of Fort Frances West of Mowat Avenue and North of Scott Street. 24 Polling Sub-Divisions Ncs. 48 and 49:-Comprising that portion of the Town of Fort Frances North Scott Street between Mowat Avenue and Armit Avenue. 25 Polling Sub-Divisions Nos. 50 and 50A:-Comprising that portion of the Town of Fort Frances North of Scott Street between Armit Avenue and the original Road allowance. Polling Sub-Divisions Nos. 51 and 52:-Comprising that portion of 26 the Town of Fort Frances South of Scott Street and West of Mosher Avenue. 27 Polling Sub-Divisions Nos. 53 and 54:-Comprising that portion of the Town of Fort Frances East of Mosher Avenue. TOWN OF RAINY RIVER 28417 Comprising the Town of Rainy River. Indian Reserves. 29 KENORA 119 B 30 Comprising all that territory in the Territorial District of Kenora bounded as follows: On the North by the Canadian Pacific Railway but not including points on said Railway; On the south and west by the boundaries of the Territorial District of Kenora and on

the east by the Seventh Meridian.

de.

(2)

(3)

CENSUS 1931 PROVINCE OF ONTARIO

119 KENORA - RAINY RIVER

Enumeration Area

KENORA 119 B (con.)

31

Comprising all that territory in the Territorial District of Kenora bounded as follows: On the north by the Canadian Pacific Rlwy. but not including points on said Railway; on the west by the Seventh Meridian; On the south by the boundary of the Territorial District of Kenora; on the east by the Fifth Meridian excepting the Townships of Aubrey, Temple and Van Horne but including the Townships of Southward and Melgund.

- 32 Comprising the Townships of Temple, Aubrey and Van Horne excepting the Town of Dryden.
- Comprising all that territory bounded as follows: On the north 33 by the Canadian National Railway; on the east by the Fifth Meridian; on the West by the Townships of Eaton, Rugby and Ladysmith; on the south by the Canadian Pacific Railway and including all points on the C.P.R. between the east boundary of the Township of Melgund and the Northeast Corner of the Township of Eaton.
- Comprising all that territory in the Territorial District of 34 Kenora bounded as follows: on the north and east by the boundary of the Territorial District of Kenora; on the west by the 93030' Meridian and the Western boundary of the Township of Redvers; on the south by the Canadian National Rlwy. and including all points on the said railway between the Fifth Meridian and the west boundary of the Township of Wabigoon and including the Townships of Redvers, Buller, Wauchope, Ladysmith and Rowell.
- Comprising all that territory in the Territorial District of 35 Kenora bounded as follows: On the north by the Canadian National Railway; on the west by the west boundary of the Townships of Wabigoon and Langton; on the east by the Townships of Wainwright, Britton and Rowell; on the South by the Canadian Pacific Railway and including all points on the C.P.R. between the West boundary of the Township of Wainwright and the west boundary of the Town. ship of Langton.
- Comprising all that part of the Territorial District of Kenora 36 bounded as follows: On the north by the Canadian National Railway; on the West by the Townships of Redditt, Pettypiece and Haycock; on the east by the Townships of Wabigoon and Langton; on the South by the Canadian Pacific Railway and including all points on the C.P.R. in this area.
- Comprising the Townships of Haycock and Jaffray excepting the 37 Town of Kenora.

PROVINCE OF ONTARIO

119 KENORA - RAINY RIVER

Enumeration Area

KENORA 119 B (con.)

- 38 Comprising the Townships of Pettypiece, Redditt, and Melick and that territory west of Redditt and Melick and east of 94° 30' Meridian.
 - 39 Comprising the Townships of Pellatt and Umbach and that part of the Territorial District of Kenora lying east of the Townships of Umbach and Pellatt and west of the 94°30' Meridian also all points on the Canadian Pacific Railway between the Western boundary of Jaffray and the Western boundary of the Township of Jaffray and the western boundary of the Township of Pellatt excepting the Town of Keewatin.
 - 40 Comprising that part of the Territorial District of Kenora bounded as follows: On the north by the Canadian National Railway; on the West by the boundary of the District; on the east by the Township of Pellatt and Umbach; on the south by the Canadian Pacific Railway and including all points on the said railway in this area.
 - 41 Comprising all that part of the Territorial District of Kenora bounded as follows: On the north and west by the boundaries of the District; on the east by the 94° 30' Meridian; on the south by a line drawn due west from the 94° 30' Meridian to the Northeast Corner of the Township of Umbach and by the Townships of Umbach, Pelican, Melachi and the Canadian National Railway to the Western boundary of the District and including all points on the Canadian National Railway from Ena to the Western boundary.
 - 42 Comprising all that part of the Territorial District of Kenora bounded as follows: On the north by the boundary of the district; on the east by the 93°301 Meridian; on the west by the 94° 30' Meridian; on the south by the C.N.R. and including all points on said railway in this enumeration area.

TOWN OF DRYDEN

43,32 Comprising the Town of Dryden

TOWN OF KEEWATIN

44 37 Comprising the Town of Keewatin.

PROVINCE OF ONTARIO

119 KENORA - RAINY RIVER

Enumeration Area

TOWN OF KENORA

45-*5*7 37

Polling Division No. 101 - Kenora Centre 1 and West Ward 1-Sub-Division No. 1:- To consist of all that part of the Town of Kenora lying within the following boundaries, that is to say: Commencing at the intersection of the Northeast shore of the Lake of the Woods with the centre line of the C.P.R. Company's rightof-way; thence Southerly following the Northeast shore of the Lake of the Woods and all its windings to its intersection with the centre line of Second Street South; thence Easterly along the said centre line of Second Street South to its intersection with the centre line of Matheson Street; thence Northerly along said centre line of Matheson to its intersection with the centre line of the C.P.R. Co's right-of-way; thence Westerly along the said centre line of the said railway to the point of beginning. West Ward Polling Subdivision No. 1:- To consist of those Islands of the Town of Kenora known as Tunnel Island and Parcel 516. Polling Division No. 102 - Kenora Centre 2 - Centre Ward Sub-Division No. 2:-To consist of all that part of the Town of Kenora lying within the following boundaries, that is to say; Commencing at the intersection of the centre line of the C.P.R. Company's right-of-way with the centre line of Matheson Street, thence southerly along said centre line of Matheson Street to its intersection with the centre line of Second Street South; thence easterly along the said centre line of Second Street South to its intersection with centre line of Fourth Avenue South; then southerly along the said centre line of 4th Avenue South to its intersection with the East shore of the Lake of the Woods; thence Easterly along the said shore line to the centre line of Laurenson's Creek; thence Easterly along the centre line of Laurenson's Creek to its intersection with the centre line of 5th Avenue South: then Northerly along said centre to 5th Avenue South; to its intersection with the centre line of the C.P.R. Company's right-of-way; thence westerly along said centre line of said railway to the point of beginning. Polling Division No. 103 -Kenora Centre 3 and Centre Ward 7 - Centre Ward, Sub-Division No. 3:-To consist of all that part of the Town of Kenora lying within the following boundaries, that is to say; commencing at the intersection of the East shore of the Lake of the Woods with the centre line of 2d Street South; thence southerly and easterly following the East shore of the Lake of the Woods to its intersection with the centre of 4th Avenue South; thence Northerly along said centre line of 4th Avenue South to its intersection with the centre line of 2d Street South; thence Westerly along said centre line of 2d Street South to the point of beginning. Centre Ward - Sub-Division No. 7:-To consist of those Islands of the Town of Kenora known as Coney Islands, Bush Island, 420P Parcel 291; 270P Parcel 202.. Polling Division No.

PROVINCE OF ONTARIO

119 KENORA - RAINY RIVER

Enumeration Area

TOWN OF KENORA (con.)

(con.)

45

46

104 - Kenora Centre 4, Centre Ward, Sub-Division No. 4:-To consist of all that part of the Town of Kenora lying within the following boundaries, that is to say; Commencing at the intersection of the centre line of the C.P.R. Company's right-of-way with the centre line of 5th Avenue South; then Southerly along said centre line of 5th Avenue South to its intersection with the centre line of the lane between 1st Street South and 2d Street South; then Easterly along the centre line of said lane between 1st Street and 2d Street South to its intersection with the centre line of 9th Avenue South to its intersection with the centre line of 9th Avenue South to its intersection with the centre line of 9th Avenue South; then Northerly along said centre line of 9th Avenue South to its intersection with the centre line of the C.P.R. Company's right-of-way; then Westerly along centre line of said Railwey to the point of beginning.

Polling Division No. 105 - Kenora Centre 5 - Centre Ward, Sub-Division No. 5:-To consist of all that part of the Town of Kenora lying within the following boundaries, that is to say; Commencing at the intersection of the centre line of 5th Avenue South with the Centre line of the lane between First Street and Second Street South; then Southerly along said centre line of Fifth Avenue, South to its intersection with Laurenson's Creek; then Easterly along said Creek to its intersection with the centre line of 9th Avenue South; then Northerly along said centre line of 9th Avenue South to its intersection with the centre line of the lane between First Street and Second Street; then westerly along centre line of said lane between First Street and Second Street South to the point of beginning. Polling Division No. 106 -Kenora Centre 6 - Centre Ward, Sub-Division No. 6:-To consist of all that portion of the Town of Kenora lying within the following boundaries, that is to say; Commencing with the intersection of the centre line of 9th Avenue South and the centre line of the C.P.R. Company's right-of-way; then southerly along said centre line of 9th Avenue South to its intersection with Laurenson's Creek; then following said Creek Easterly to Laurenson's Lake; then following the South shore of Laurenson's Lake Easterly to the East limit of the Town of Kenora; then Northerly from the South shore of Laurenson's Lake following the East limit of the Town of Kenora to its intersection with the centre line of the C.P.R. Company's right-of-way; then Westerly along the said centre line of the said railway to the point of beginning.

(6)

PROVINCE OF ONTARIO

119 KENORA - RAINY RIVER

Enumeration Area

TOWN OF KENORA (con.)

47

. 1t

Polling Division No. 107, 108 - Kenora North 1 - North Ward, Polling Sub-Division No. 1 Part 1, First - 10 consist of all that part of the Town of Kenora lying with the following boundaries. wthat is to say; commencing at the intersection of the East shore of the East branch of the Winnipeg River with the centre line of 9th Street North; thence Easterly along the said centre line of 9th Street North to its intersection with the East limit of the Lake of the Woods Cemetery; then Northerry along the said East limit produced, to its intersection with the North limit of the Town of Kenora; then Westerly along the said North limit to its intersection with East shore of east br. of Winnipeg River; thence southerly, following the East shore of the Winnipeg River and all its windlings to the place of beginning. Second - To consist of those portions of the Town of Kenora known as Jay Island and old Fort Island. Polling Division No. 109 - Kenora North - North Ward, Polling Sub-Division No. 2:-To consist of all that part of the Town of Kenora, lying within the following boundaries, that is to say; Commencing at the intersection of the centre line of 9th Street North with the Southerly production of the east property line of the Lake of the Woods Cemetery; thence Easterly along the said centre line of 9th Street North to its intersection with the East limit of the Town of Kenora; thence Mortherly along the said East limit to its intersection with the North limit of the Town of Kenora; thence Westerly along the said North limit of the Town of Kenora to its intersection with the East limit of the Lake x the Woods cemetery produced; then Southerly along the said produced must limit of the Lake of the Woods Cemetery to the point of beginning. North Ward, Polling Sub-Division No. 3: To consist of all that part of the Town of Kenora, lying within the following boundaries, that is to say: Commencing at the intersection of the centre line of 9th Avenue North with the centre line of the Canadian Pacific Railway Company's right-of-way; thence Easterly along the said centre line of the said Railway to its intersection with the East limit of the Town of Kenora; then Northerly along the said East limit of the Town of Kenora to its intersection with the centre line of Ninth Street North; then Westerly along the centre line of 9th Street North to its intersection with the centre line of 9th Avenue North produced to 9th Street North; then Southerly along the said produced centre line of 9th Avenue North to the point of beginning. North Ward, Polling Sub-Division 4:-To consist of all that part of the Town of Kenora lying with the following boundaries, that is to say, commencing at the intersection of the centre line of 9th Street North with the centre line of Matheson Street, then Southerly along the said centre line of Matheson Street to its intersection with the centre line

PROVINCE OF ONTARIO

119 KENORA - RAINY RIVER

Enumeration

Area

TOWN OF KENORA (con.)

(con.)

47

of Fifth Street, North; then Easterly along the said centre line of 5th Street North to its intersection with the centre line of 4th Avenue North; then Southerly along the said centre line of 4th Avenue North to its intersection with the centre line of Third Street, North; then Easterly along the said centre line of Third Street North to its intersection with the centre line of Seventh Avenue North; then southerly along the said centre line of 7th Avenue North to its intersection with the centre line of the Canadian Pacific Railway Company's right-of-way; then Easterly along the said centre line of said railway to its intersection with the centre line of 9th Avenue North; then Northerly along the said centre line of 9th Avenue North produced to its intersection with the centre line of 9th Street North; then Westerly along the said centre line of 9th Street North to the point of beginning. Polling Division No. 110 - Kenora North 5 -North Ward, Polling Sub-Division No. 5:-To consist of all that part of the Town of Kenora lying within the following boundaries, that is to say: Commencing at the intersection of the centre line of 5th Street North with the centre line of Matheson Street; then Southerly along the centre line of Matheson Street to its intersection with the centre line of lane between 2d Street North and First Street North; then Westerly along the centre line of said lane to its intersection with the centre line of Main Street, then Southerly along said centre of Main Street to its intersection with the centre line of the Canadian Pacific Railway Company's right-of-way; then Easterly along the said centre line of said railway to its intersection with the centre line of 7th Avenue North; then Northerly along centre line of 7th Avenue North, to its intersection with the centre line 3d Street North; then Westerly along the said centre line of 3d Street North to its intersection with the centre line of 4th Avenug, North; then Northerly along said centre line of 4th Avenue North to its intersection with centre line of 5th Street North; then Westerly along the said centre line of 5th Street North to the point of beginning. Polling Division No. 111 - Kenora North 6 - North Ward Polling Sub-Division No. 6:-To consist of all that part of the Town of Kenora lying within the following boundaries, that is to say; Commencing at the intersection of the centre line of 9th Street North with the East Shore of the East Branch of the Winnipeg River; then Southerly following said East shore of the East branch of the Winnipeg River in all windings to its intersection to the centre line of the C.P.R. Company's rightof-way; then easterly along the said centre line of the said railway to its intersection with the centre line of Main Street;

(8)

PROVINCE OF ONTARIO

119 KENORA - RAINY RIVER

Enumeration	
Area	

TOWN OF KENORA (Con.)

47

78

(con.) then Northerly along the said centre line of Main Street to its intersection with centre line of lane between 1st Street North and 2d Street North; then Easterly along the centre line of lane between 1st Street North and 2d Street North; then Easterly along the centre line of said lane between 1st Street North and 2d Street North and to its intersection with the centre line of Mathesson Street, then Northerly along the said centre line of Matheson Street to its intersection with the centre line of 9th Street North; then westerly along the said centre line of 9th Street North; then westerly along the said centre line of 9th St. North to the point of beginning.

Polling Division No. 112 - Kenora South No. 1 & 2 - South Ward. Subdivision No. 1 - To consist of all that part of the Town of Kenora, lying within the following boundaries, that is to say; Commencing at the intersection of the east shore of the Lake of the Woods with the centre line of 5th St. South; then easterly along the said centre line of 5th St. South produced to a point one hundred and eighty-three feet east of the centre line of 2nd Ave, South; then following a line running due south from the said point one hundred and eighty-three feet east of the centre line of 2d Ave. South to its intersection of the centre line of the lane one hundred and ninety-three feet north of the centre line of 5th St. South; then easterly along said centre line of said line to its intersection with the centre line of the lane one hundred and ninety-three feet west of the centre line of 6th Ave. South; thence southerly along said centre line of said lane to its intersection with the centre line of 5th St. South; then easterly along said centre line of 5th St. South to its intersection with the centre line of 9th Ave. North; then northerly along said centre line of 9th Ave. North to its intersection with Laurenson's Creek; then westerly along said Lauranson's Creek to the Lake of the Woods; then southerly following the east shore of the lake of the Woods to the point of beginning. South Ward, subdivision No. 2 - To consist of all that part of the Town of Kenora, lying within the following boundaries, that is to say; Commencing at the intersection of the 'centre line of 9th Ave. South with the South shore of Laurenson's Creek; thence southerly along the said centre line of 9th Ave. South to its intersection with the centre line of 5th St. South; then easterly along the said centre line of 5th St. South: to its intersection with centre line of Knight Avenue, produced northerly; then southerly along the said produced centre line of Knight Ave. to its intersection with the centre line of 6th St. South; thence easterly along said centre line of 6th St. South to its intersection with East Property line of the Kenora

PROVINCE OF ONTABIO

119 KENORA - RAINY RIVER

Enumeration

Area

TOWN OF KENORA (don.)

4**g**

(con.)

Golf Club; then southerly along the said east property line of the Kenora Golf Club to its intersection with the south limit of the Tewn of Kenora; then easterly along the said south limit to its intersection with the east limit of the Town of Kenora; then northerly along the said east line to its intersection with Laurenson's Lake; then westerly along the south shore of said Laurenson's Lake to Laurenson's Greek; then westerly, following the said Laurenson's Greek to the point of beginning.

49 Polling Division No. 113 - Kenora South 3, South Ward, Subdivision No. 3, Part I - To consist of all that part of the Town of Kenore lying within the following boundaries that is to say: Commencing at the intersection of the centre line of 5th St. South with the centre line of 9th Ave. South; then southerly along the said centre line of 9th Ave. South to its intersection with the centre line of Sth St. South produced; then westerly along said centre line of Bighth Street South produced to its intersection with the centre line of the lame three hundred and sixty-three feet east of the 6th Ave. South; then southerly following the centre line of the said line to its intersection with the south limit of the Town of Kenore, then easterly along the said south limit of the Town of Kenora to its intersection with the east property line of the Kenora Golf Olub; then northerly along the east property line of the Kenore Golf Olub to its intersection with the centre line of 6th St. South; then westerly along the sold centre line of 6th St. South to its intersection with centre line of Knight Ave.; then northerly along said centre line of Knight Ave. to its intersection when produced with the centre line of 5th St. South; then westerly along the centre line of 5th Street South to the point of beginning. South Ward, Subdivision No. 4, Part 1 - To consist of all that part of the Town of Kenera lying within the following boundaries, that is to say: Commencing at the intersection of the centre line of 3d Ave. South with the centre line of 5th Street South; then southerly along the said centre line of 3d Ave. South to its intersection with the centre line of 7th Street South; then easterly along the said centre line of 7th Street South to its intersection with the centre line of the lane between Robertson Street and 4th Ave. South; then southerly along said centre line of the said lane produced to a point one hundred and ninety-three feet north of the centre line of 10th Street South; then easterly along a line running due east from the sold point one hundred and ninety-three feet to its intersection with the contre line of 4th Ave. South; thence southerly along the said centre line of 4th Ave. South to its intersection with the centre line of 10th Street South; then

PROVINCE OF ONTARIO

119 KENORA - BAINY RIVER

Baumeretien Area

TOWN OF KENORA (con.)

49

(cen.) easterly along the said centre line of 10th St. South to its intersection with the centre line of the lane three hundred and sixty-three feet east of 6th Ave. South; then notherly along said centre line of the said lane to its intersection with the produced centre line of 5th St. South; then easterly along the said produced centre line of 5th St. South to its intersection with the centre line of 9th Ave. South; then northerly along the esid centre line of 9th Ave. South to its intersection with the centre line of 5th Street South; then westerly along the said centre line of 5th Street South to the point of beginning. South Ward, Subdivision No. 5, Part 1 - To consist of all that part of the Town of Kenora lying within the following boundaries. that is to say: Commencing at the intersection of the east shore of the Lake of the Woods with south property line of 1st 41 A Plan M 108; then southerly and easterly following the said east shore of the Lake of the Woods and all its windings to its intersection with the centre line of lane three hundred and sixtythree feet east at the centre line of 6th Ave. South: then northerly elong said centre line of said lane to its intersection with the centre line of 10th St. South; then westerly along said centre line of 10th Street South to its intersection with the centre line of 4th Avenue South; then northerly along the said centre line of 4th Avenue South to a point one hundred and ninetythree feet north of the centre line of 10th St. South; then due west from the said point one hundred and ninety-three feet north of contre line of 10th Street South to a point 183 feet west of the centre line of 4th Ave. South; then north from the said point one hundred and eighty-three feet west of centre line of 4th Ave. south following a line running due north to its intersection with the produced south property line of lot 41 A Plan M 108; them westerly along said produced property line of lot 41 A to the peint of beginning.

Polling Division No. 114 - Kenore South, South Ward, Subdivision No. 6, Part 1 - to Consist of all that part of the Town of Kenora lying within the following boundaries, that is to say; Commencing at the intersection of the east share of the Lake of the Woods with the centre line of 5th Street South; then southerly following the said east shore of the Lake of the Woods to its intersection with the south property line of Lot 41A, Plan M 105; then easterly along said property line of Lot 41A, Plan M 105 its intersection when produced with the centre line of the lane one hundred and ninety-three feet east of the centre line of 4th

OENSUS 1931

PROVINCE OF ONTARIO

119 KENORA - BAINY RIVER

Enumeration <u>Area</u>

50

TOWN OF KENORA (con.)

(con.)

Ave. South, then northerly along said centre line of said lane 193 feet east of the centre line of 4th Ave. South to its intersection with the centre line of 7th St. South; then westerly along centre line of 7th Street South to its intersection with the centre line of 3t Ave. South; then northerly along said centre line of 3d Ave. South to its intersection with the centre line of 5th Street South; then easterly along said centre line of 5th Street South; to its intersection with the centre line of the lane one hundred and ninety-three feet West of 6th Ave. South; then northerly along the said centre line of said lane 193 feet west of centre line of 6th Ave. South to its intersection with the centre line of the lane 193 feet north of 5th Street South; then westerly along said centre line of said lane 193 feet north of 5th Street South to a point 183 feet east of the centre line of 2d Ave. South; then northerly from the said point 183 feet east to the centre line of 2d Ave. South, following along a line running due north to its intersection with the produced centre line of 5th Street South; then westerly along said produced centre line of 5th Street South to the point of beginning.

Polling Division No.115 - Norman West 2 - West Ward, Polling Subdivision No. 2, Part 1 - First - To consist of all that part of the Town of Kenora lying within the following boundaries, that is to say: Commencing at the intersection of the south shore of the Winnipeg River with the west limit of the Town of Kenora; then southerly along the said light of the town of Kenora to its intersection with the north shore of the Lake of the Woods; then following the said south shore of the Lake of the Woods and all its windings to its intersection with the centre line of C.P.R. bridge crossing west branch of Winnipeg River; then following the south shore of the west of those Islands of the town of Kenora known as K 144, Parcel 273; K 146, Parcel 3601 and 3602; K 145, Parcels 4569; 58P, Parcel 4106; 53P, Parcel 227.

Indian Bosorve. FORT FRANCES AGENCY MANIFOD, Coutcheching, Seine River, LACLA CROIX

51

52

PROVINCE OF ONTARIO

120 DISTRICT OF KENT

Enumeration Area

CHATHAM TOWNSHIP

- 1-12 Polling Division No. 1A - Comprising all of lots of parts of lots lying southwest of the PM Railway right-of-way and southeast of the 2nd Concession Road in the Township.
- 2 Polling Division No. 1B - Comprising all of lots or parts of lots No. 2 to 10 inclusive in the 1st Concession except that portion lying southwest of the P.M. Railway right-of-way; all of lots or parts of lots numbered 1 to 10 inclusive in the 2nd Concession; all of lots or parts of lots numbered 1 to 9 inclusive in the 3rd Concession; all of lots numbered 1 to 8, and the south one-half of lot 9 in the 4th Concession.
- Polling Division No. 2 Comprises all of lots and parts of lots numbered from 11 to 24, both inclusive, in the 1st and 2nd Cohcessions; all of lots and parts of lots from lots 10 to 24, both inclusive, in the 3rd Concession; the south halves of lots 10, 11, 12 and 13, and lots 14 to 24 inclusive in the 4th Concession.
- Polling Division No. 3 Comprising all lots and parts of lots from 1 to 6, inclusive, in the 5th, 6th, 7th and 8th Concessions; lots 1 to 5 inclusive, and the south half of 6 in the 9th Concession; lots 1, 2 and 3 and the south half of lots 4 and 5 in the 10th Concession; lot 1 and the south halves of lots 2 and 3 in the 11th Concession.
- 5 Polling Division No. 4 - Comprising all of lots and parts of lots from 16 to 24, both inclusive, in the 5th, 6th, 7th and 8th Concessions.
- 6 Polling Division No. 5 - Comprising the north halves of lots 10, 11 and 12 and all of lots 13 to 24 inclusive in the 9th Concession; lots 10 to 22 inclusive, in the 10th Concession; the south halves of lots 10 and 11 and all of lots 12 to 20, inclusive, in the 11th Concession; the south halves of lots 12 to 18 inclusive, in the 12th Concession.
- 7 Polling Division No. 6 - Comprising the north halves of lots 1 to 8 inclusive, in the 13th Concession; all of lots 1 to 8 inclusive. in the 14th, 15th and 16th Concessions; all of lots 1 to 6 in the 17th Concession, and the south halves of lots 16 to 19 inclusive. in the 1st Concession of the Gore.

З

4

PROVINCE OF ONTARIO

120 DISTRICT OF KENT

Enumeration <u>Area</u>	
	CHATHAM TOWNSHIP (Con.)
g	Polling Division No. 7 -
	lots 10 to 16 inclusive,
	and parts of lots (excep
	Concession) from the bou
	Base Line in the 13th. 1

9

Polling Division No. 7 - Comprises all of the north halves of lots 10 to 16 inclusive, in the 12th Concession; all of lots and parts of lots (except the south half of lot 9 in the 13th Concession) from the boundary between lots 8 and 9 and the Base Line in the 13th, 14th, 15th and 16th Concessions; all of lots 20 to 30 inclusive in the 1st Concession of the Gore, and all of the parts of lots 20 to 27 inclusive south of the river and the south halves of lots 28 to 30 inclusive in the 2nd Concession of the Gore.

- Polling Division No. 8A Comprising all of that portion of the 19th Concession lying west of the Sydenham River in the Township; all of lots numbered 1 to 11 inclusive in the 1st Concession Gore; the south halves of lots numbered A and B to 4 inclusive and all of lots numbered 5 to 11 inclusive in the 2nd Concession of the Gore; all of lots numbered 8 to 11 inclusive in the 3rd Concession Gore; all of lots numbered 8 to inclusive end that portion of lots numbered 12 and 13 lying west of the north branch in the 4th Concession Gore. Polling Division No. 12 - Comprising the north halves of lots A and B to lot 4 inclusive in the 2nd Concession of the Gore; all of lots A and B to lot 7 inclusive in the 3rd and 4th Concessions of the Gore.
- 10 Polling Division No. 8B Comprising all of Concessions 18 and 19 in the Township east of the Sydenham River; all of lots numbered 12 to 15 inclusive and the north halves of lots numbered 16 to 19 inclusive in the 1st Concession Gore; that portion of lots numbered 12 and 13 east of the north branch and north of Wallaceburg and all of lots numbered 14 to 19 inclusive in the 2nd Concession Gore; all of lots numbered 12 to 19 inclusive in the 3rd Concession Gore; that portion of lots numbered 12 and 13 lying east of the north branch and all of lots numbered 14 to 19 inclusive in the 4th Concession Gore.
- Polling Division No. 9 Comprising all of the parts of lots 20 to 27 inclusive, north of the river and the north halves of lots 28 to 30 inclusive in the 2nd Concession of the Gore, and all of the lots 20 to 30 inclusive in the 3rd and 4th Concessions of the Gore.

120 DISTRICT OF KENT

Enumeration Area

12

CHATHAM TOWNSHIP (Con.)

Polling Division No. 10 - Comprising the north halves of Lots 9 to 13 inclusive in the 4th Concession, lots 7 to 15, both inclusive, in the 5th, 6th, 7th and 8th Concessions; the south one-half of lots 7 to 12 inclusive in the 9th Concession. Polling Division No. 11 - Comprising the north halves of lots 6, 7, 8 and 9 in the 9th Concession; the north halves of lots 4 and 5 and all of lots 6, 7, 8 and 9 in the 10th Concession, and the north halves of lots 2 and 3 and all of lots 4 to 9 inclusive and the north halves of lots 10 and 11, in the 11th Concession; all of lots 1 to 9 inclusive, and the south halves of lots 10 and 11 in the 12th Concession; the south halves of lots 1 to 9 inclusive in the 13th Concession.

DOVER TOWNSHIP

13-2/ Folling Division No. 1 - Comprising that part of the Township extending in Dover East from the River Thames, nowhwesterly to the bline line in the 2nd Concession west of the Bear Line, end to the middle of the 3rd Concession east of the Bear Line and from the line between lots 16 to 17, northwesterly to the Dover and Chatham Townline except north Malves lots 17 and 18 and 19, in the 2nd Concession of Woods' Survey, lots 1 and 2, B.D.E. and B.D.W.

- 14 Polling Division No. 2 Comprising the northwest halves of lots 17, 15 and 19 in the 2nd Concession; lots 17, 18 and 19 and northwest halves of lots 20 and 24, in the 3rd Concession; lots 17 to 24 inclusive in the 4th Concession; the southeast halves of lots 17, 18, 19 and 20 and 24 in the 5th Concession; lots 3, 4, 5, 6, 7, 8, 9, B.D.W. and B.D.E. Dower East.
- Polling Division No. 3 Comprising lots 6 to 16 inclusive in the Front, 2nd, 3rd and 4th Concessions; lots 6 to 13 inclusive; southeast halves of lots 14, 15, 16 in the 5th Concession;
 Southeast halves lots 6 to 13 inclusive in the 6th Concession, and all lots in Pain Court Block, Dover East.
- 16 Polling Division No. 4 Extends in Dover East from the River Themes northwesterly to the middle of the 6th Concession, and from the line between lots 5 and 6 southwesterly to the Town line between Dover East and West, and also includes Dover West.

PROVINCE OF ONTARIO

120 DISTRICT OF KENT

Enumeration Area	DOVER TOWNSHIP (Con.)
17	Polling Division No, 5 - Comprising the northwest halfes of lots 1 to 13 inclusive in the 6th Concession; lots 1 to 13 inclusive in the 7th Concession; lots 1 to 13 inclusive northwest halves 14 and 15 in the 5th Concession; lots 1 to 15 inclusive in the 9th Concession; lots 1 to 12 inclusive in the 10th Concession; southeast halves lots 1 to 10 inclusive in the 11th Concession, Dover East.
18	Polling Division No. 6 - Comprising lots 13, 14 and 15 in the 10th Cohcession; the northwest halves of lots 1 to 10 inclusive; lots 11 to 15 inclusive in the 11th Concession; lots 1 to 15 in the 12th and 13th Concessions; lots 12, 13 and 14 in the 14th Concession, Dover Hast.
19	Polling Division No. 7 - Comprising the northwest halves of lots 16, 17, 18 and 19 in the 8th Concession; lots 16 to 24 inclusive in the 9th, 10th and 11th Concessions; the southeast halves lots 16, 17, 18, 19; lots 20 and 24 in the 12th Concession; lots 19 to 30 inclusive, B.D.W. and B.D.M., Dover Mast.
20	Polling Division No. 8 - Comprising the northwest halves of lots 16, 17, 18, 19 in the 12th Concession; lots 16 to 24 inclusive in the 13th Concession; all lots in the 14th, 15th, 16th and 17th Concessions, except lots 12, 13 and 14 in the 14th Concession, and lots 31 to 45 inclusive, B.D.W. and B.D.E., Dover East - Polling Division No. 9 - Comprising all lots in the 18th Conces- sion, and also that part of Dover East known as the "Haldoon Warm".
21	Pobling Division No. 10 - Comprising the horthwest halves of Lots 14 to 19 inclusive, in the 5th Concession; lots 14 to 24 inclu- sive in the 6th and 7th Concessions; the southeast halves lots 14 to 19 inclusive; lots 20 to 24 in the 8th Concession; lots 10 to 18 B.D.W. and B.D.M., Dover East.
22 -3 <u>3</u>	HARWICH TOWNSHIP Polling Division No. 1 - Comprising that part of the Township commencing on the River Thames at the west corner of Lot 3, Concession 1, R.T.; thence northerly along the river to the line between lots 5 and 6; thence easterly along said line to the line between the River Thames and Communication Road survey; thence southerly along said line to the line between the 2nd and 3rd Concessions, W.C.R.; thence easterly along said line to the line between lots 23 and 24; thence westerly along said line to the Releigh and Harwich Townline; thence northerly along said line to the City Limits; thence following the easterly limits of the city to the place of beginning.

(4

.

•

2

120 DISTRICT OF KINT

Enumeration Area

HARWICH TOWNSHIP(Oon.)

23

Polling Division No. 2 - Comprising that part of the Township commencing on the River Themes between lots 5 and 6; thence northerly along the River to the Centre Line between lots 12 and 13; thence easterly along said line to the Communication survey; thence southerly along the line between lots 26 and 27. Communication Road survey, to the line between Cons. 1 and 2. W.O.R.; thence westerly along the said 2nd Concession line to the R.T. survey; thence northerly to the line between lots 5 and 6, R.T.; thence westerly along said line to the place of beginning.

2h.

Polling Division No. 3 - Commences on the line between Concessions 2 and 3, W.C.R. at the north limit of lot 17; thence westerly along said line to the line between lots 20 and 21; thence southerly along said line to the line between Concessions 3 and 4 W.C.R.; thence westerly along said line to the line between lots 23 and 24; thence northerly along said line to the line between Concessions 2 and 3, W.C.R., thence westerly along said line to the line between lots 26 and 27; thence northerly along said line to the line between lots 16 and 17; thence southerly along said line to the line to the line Setween westerly along said line to the between lots 17 and 18; thence southerly along said line to the line between Concessions 2 and 3, W.C.R., the place of beginning.

- 25 Polling Division No. 4 Commences on the line between Concessions 3 and 4, W.C.R.at the N.E. corner of lot 17; thence easterly along seld line between Concessions 3 and 4 to the waters of Lake Brie; thence following the waters of Lake Brie westerly to the easterly limits of Erie Beach Village; thence westerly along the northeasterly limits of Erie Beach to the Raleigh and Harwich Townline; thence westerly along said townline to the line between lots 18 and 19; thence easterly along the line between said lots to the place of beginning.
- 26 Comprising that part of Polling Sub-Division No. 5 lying north of the centre of Talbot Road.
- 27 Comprising that part of Polling Subdivision No. 5 lying south of Talbot Road.

PROVINCE OF ONTARIO

120 DISTRICT OF KENT

Enumeration

۶

ATPB

28

31

HARVION TOWNSHIP (Con.)

Polling Division No. 6 - Commencing where the road between Concessions 3 and 4, W.C.B. meets the waters of Lake Brie; thence westerly along said line to the line between lots 5 and 6; thence northerly along said line to the line between concessions 1 and 2, W.C.R.; thence easterly along said line to the line between lots 3 and 4; thence northerly along seid line to the cantre of the lot; thence easterly to the line between lote 2 and 3; thence southerly along said line to the line between Concessions 1 and 2 W.C.R.; thence easterly along said line to the centre of lot A; thence northerly along said centre lot A to Communication Road; thence westerly along said road to the line between lots 1 and A; thence northerly along said line to the base line of Concessions E.C.R. and L.E.; thence southerly to the waters of Rondeau; thence following the waters of Rondeau westerly to west limits of Brieau west across to Lake Brie to the point of beginning.

- 29 Polling Division No. 7 Comprising that part of the Township commencing at the River Thames at the line between lots 12 and 13; thence northerly along said river to the eastern town line; thence easterly along the said town line to the line between the 4th and 5th Concessions, R.T.; thence southerly along said Concession line to the line between lots 12 and 13; thence westerly along said line to the River Thames, the place of beginning.
- Polling Division No. 8 Comprising that part of the Township commencing at the easterly town line at the line between the 4th and 5th Concessions, R.T.; thence southerly along said Concession line to the line between lots 12 and 13; thence easterly along said line to the 6th Concession, R.T.; thence mortherly to the centre line; thence easterly on the Centre line to the line between the 11th and 12th Concessions, L.E.; thence mortherly along said line to the Base Line, T.L.R.; thence along the line between 16 and 17, T.L.R., to the eastern town line; thence westerly along said town line to the place of beginning.

Polling Division No. 9 - Commences on the easterly Town Line between lots 16 and 17, T.L.R.; thence southerly along said line T.L.R. and the line between the 11th and 12th Concessions L.E., to the Contre Line; thence easterly along said Centre Line to the line between the Sth and 9th Concessions; thence northerly along said line to line between lots 15 and 16; thence easterly along said line to the line between Concessions 7 and 8 L.R.;

PROVINCE OF ONTARIO

120 DISTRICT OF KENT

Enumeration
Area

HARWICH TOWNSHIP (Con.)

31 (Oom.) thence mortherly along said line and the line between lots 6 and 7, T.L.R., to the easterly town line; thence westerly along said Town Line to the place of beginning.

32

- Polling Division No. 10 Commences at the easterly Town Line et the line between lots 6 and 7, T.L.R.; thence southerly slong said line of 6 and 7 and the line between the 7th and 8th Concessions to the line between lots 15 and 16, to the line between Concessions 3 and 4, L.E.; thence northerly along the said 3rd and 4th Concessions line to the eastern Town Line; thence westerly along said Town Line to the place of beginning.
- Polling Division No. 11 Commences on the Mest Town Line between 33 Concessions 3 and 4, L.E.; thence easterly along said Town Line to the waters of Lake Brie; thence following the boundaries of the Point of Pines along the lake and waters of Rondseu Bay and including Government Park; thence from the point where the base line between the E.C.R. and L.E. surveys meets the waters of Bondesu Bay; thence westerly along the said Base Line to the line between Concessions 2 and 3, L.E.; thence northerly along the line of said Concessions to the line between lots 15 and 16; thence westerly along the said line to the line between Concessions 3 and 4 L.E.; thence northerly along said line to the East Town Line, the place of beginning.

HOWARD TOWNSHIP

- Polling Division No. 1 North Comprising ell thet portion of the 34-39 Township of Howard lying northeast of the line between the range of lots numbered 8 and 9 from the River Themes to and including the Block Concession, to the Town Line between Howard and Oxford. Polling Division No. 1 South - Comprising all that portion of the Township of Howard lying northease of the line between the range of lots numbered 8 and 9 from Block Concession to the centre of the 6th Concession to the Town Line between Howard and Oxford.
- 35

Polling Division No. 2 - North - Comprising all that portion of the Township of Howard lying northwest of lots numbered 8 and 9 from the River Road to the centre of the 2nd Concession line; thence to the Howard, Harwich Townline between lots number 25 and 26. - Polling Division No. 2 South - Comprising all that portion of the Township of Howard lying northwest of lots numbered 8 and 9 from the 2nd Concession line to the centre of the 5th Concession; thence to Howard and Harwich Townline between lots numbers 18 and 19.

PROVINCE OF ONTARIO

120 DISTRICT OF KENT

Area	
	HOWARD TOWNSHIP (Con.)
36	Polling Division No. 3 - Comprising all that portion of the Township of Howard lying southwest of the line between 17 and Town Line Range, the centre of the 5th Concession from lots No to lot No. 9, thence to between lots numbered 8 and 9 in the 6 Concession; thence easterly to the line between range of lots numbered 9 and 10, the centre of the 11th Concession, leaving out the incorporated Town of Midgetown, to the line between lots numbered 3 and 4, Town Line Range.
37	Polling Division No. 4 - Comprising all that portion of the Township of Howard lying southeast of the centre of the 6th Concession line and northeast of the line between lots numbers 9 and 10 (leaving out the Incerporated Town of Bidgetown) and lying northwest of the centre of the 12th Concession of the Townline between Howard and Oxford.
35	Polling Division No. 5 - Comprising all that portion of the Sownship of Howard lying west of the line between the east and west half of lot 8 in the lith and 12th Concessions and betwee the range of lots 91 and 92, T.R.N., and S., and B.F.L.E., and south of the lines between lets numbered 3 and 4, T.L.R., and the line in the centre of the lith Concession.
39	Polling Division No. 6 - Comprising all that portion of the Township of Howard lying east of the line between the east and west helf of lot 8 in the south half 12th Concession and betwee the range of lots numbered 91 and 92, T.R.N. and 8. and B.F.L. lying southeast of the centre of the 12th Concession line.
1 40 - 46	ORFORD TOWNSHIP Polling Division No. 1 - Comprising all the lots or parts of lots numbered 52 to 66 inclusive in the North and South Talbot Road Concessions, excepting the north half of lot 66, North Talbot Road Concession.
¥1	Polling Division No. 2 - Comprising all the lots or parts of 1 numbered 9 to 17 inclusive in the 1st Concession, lots 8 to 13 inclusive in the 2nd Concession, lots 1 to 10 inclusive in the North and South Middle Road Concessions and lots 15 to 18 inclusive in the 3rd Concession.

ł

(8

٠

;

X

PROVINCE OF ONTARIO

120 DISTRICT OF KENT

Enumeration Area

42

ORFORD TOWNSHIP (Con.) Polling Division No. 3 - Comprising all the lots or parts of lots numbered 15 to 26 inclusive in the 12th Concession, lots 16 to 26 inclusive in the 13th, 14th and 15th Concessions, and 16 to 20 inclusive in the 16th Concession. Polling Division No. 3 -Comprising all the lots or parts of lots 12 to 21 inclusive in the 5th Concession, lots 15 to 26 inclusive in the 9th, 10th and 11th Concessions.

- 43 Polling Division No. 4 Comprising all the lots or parts of lots numbered 1 to 6 inclusive in the 15th Concession, lots 1 to 5 inclusive in the 13th and 14th Concessions, and lots 1 to 7 inclusive in the Concession "A". Polling Division No. 4 -Comprising all the lots or parts of lots numbered 1 to 14 inclusive in the 12th, 11th, 10th and 9th Concessions, and lots 1 to 11 inclusive in the 8th Concession.
- 44 Polling Division No. 5 Comprising all the lots or parts of 1 lots numbered 1 to 11 inclusive in the 7th Concession; lots 1 to 9 inclusive in the 5th and 6th Concessions; lots 4 to 8 inclusive in the 4th Concession; lots 11 to 18 inclusive in the North and South Middle Road Concessions, excepting the south helves of lots 12, 13 and 14 in the South Middle Road Concession, exclusive of the Incorporated Village of Highgete.
- 45 Polling Division No. 6 Comprising all the lots or parts of lots numbered 1 to 3 inclusive in the 3rd Concession; lots 1 to 7 inclusive in the 2nd Concession; lots 1 to8 inclusive in the lst Concession; lots 67 to 76 inclusive in the North and South Telbot Road Concession, and the north half of lot 66. North Telbot Boad Concession, and the south halves of lots 12, 13 and 14 in the South Middle Road Concession.
- 46 Polling Division No. 7 Comprising all the lots or parts of lots numbered 9 to 18 inclusive in the 4th Concession; lots 10
 to 18 inclusive in the 5th and 6th Concessions, and lots 12 to 21 inclusive in the 7th Concession.

PROVINCE OF ONTARIO

120 DISTRICT OF KENT

Enumeration Area

RALEIGH TOWNSHIP 47-57 Polling Division No. 1 - Comprising all lots No. 1 from the line between the 3rd and 4th Concessions, lots 2 to 4 inclusive north of the centre of the 4th Concession. Lots 5 to 9 inclusive north of the centre of the 5th Concession, lots 10 to 12 inclusive north of the centre of the 6th Concession, and lots 13, 14 and 15 in the Front Concession.

- 48 Polling Division No. 2 Comprising all that portion of the Township lying east of the 12th and 13th S.B. and north of the centre of the 7th Concession from lots 1 to 19 inclusive, save and except lots 20 and 21 in the Front Concession.
- 49 Polling Division No. 3 Comprising all lots No. 1 north of the line between the 3rd and 4th Concessions to the centre of the Sth Concession; lots 2, 3 and 4 from the centre of the 4th Concession to the centre of the Sth Concession; lots 5 and 6 from the centre of the 5th Concession to the centre of Gore A; lots 7, 8 and 9 from the centre of the 5th Concession to the centre of the 7th Concession; lots 10, 11, and 12 from the centre of the 6th Concession to the centre of the 7th Concession.
- 50 **Polling Division No. 4 Comprising all lots No. 5 and 6 from** the centre of Gore A to the 10th Concession Road, and lots 7 to 14 inclusive from the centre of the 7th Concession to the centre of the 10th Concession.
- 51 Polling Division No. 5 Comprising all lots from No. 15 to the Eastern Townline inclusive, from the centre of the 7th Concession to the centre of the 4th Concession, E.B.L., to the centre of the 10th Concession.
- 52 **Polling** Division No. 6 Comprising all lots 1, 2, 3 and 4 from the centre of the 8th Concession and lot 5 from the 10th Concession Road to the Centre of the 14th Concession, and north helf of lot 6 is the 10th.
- 53 Polling Division No.7 Comprising all lots 6 to 14 inclusive from the centre of the 10th Concession to the centre of the 14th Concession.
- 54 Polling Division No. 8 Comprising all lots 15 to 25 inclusive. from the centre of the 10th Concession to the centre of the 14th Concession.

|.

م

4.

,

, A

,

PROVINCE OF ONTARIO

120 DISTRICT OF KENT

Enumeration	
55	RELEWING TOWNSHIP (Con.) Polling Division No. 9 - Comprising all the lots southwest of the centre of the 14th Concession, and southwest of the line between lots 14 and 15, 143 and 144, Talbot Road Lots.
56	Polling Division No. 10 - Comprising all lots southeast of the centre of the 14th Concession, from the line between lots 14 and 15, and 143 and 144, Talbot Road Lots, to the line between lots 21 and 22 and the Graford Bideroad. Polling Division No. 12 - Comprising all that part of the Township of Raleigh lying east of the line of lots 21 and 22 and the Graford Sideroad, from the Blind Line in the 14th Concession to Lake Brie.
57	Polling Division No. 11 - Comprising lot 22 in the Front Concession and all lots in the 1st, 2nd and 3rd Concessions and north halves of lots 20 to 24 inclusive in the 4th Concession, Eastern Boundary.
58-62	ROMNEY TOWNSHIP Polling Division No. 1 - Comprising all lots east of the west line of lot 206, Talbot Boad; all of the south halves of lots east of the west line of lot 16 in 2nd Concession.
59	Polling Division No. 2 - Comprising all lots in Broken Front, all lots in 1st, 2nd, 3rd and 4th Concessions from the west townline, east to the east line of lot 9 in the said Concessions.
60	Polling Division No. 3 - Comprising all lots in 1st, 2nd, 3rd and 4th Concessions east of the east line of lot 9 to the east line of lot 15, and south halves of lots 16 and 17 in the 3rd Concession; all lots in the 5th and 6th Concessions east of the west line of lot 11 to the east line of lot 14.
61	Polling Division No. 4 - Comprising all the north halves of lots 16 to 21 in the 2md Concession; all lots in the 3rd and 4th Concessions east from the west line of lot 16, to the east line of lot 21, except the south halves of 16 and 17 in 3rd; and all lots in the 5th, 6th and 7th Concessions east from the east line of lot 14 to the east line of lot 22.

, .

PROVINCE OF ONTARIO

120 DISTRICT OF KENT

Enumeration Area

62

63-69

64

REFERENCE TOWNSHIP (Con.)

Polling Division No. 5 - Comprising all the north halves of lots 22 to 30 in the 2nd Concession and Gore lots A and B; all lots east of the east line of lot 21 in the 3rd and 4th Concess signs east of test22, and lots in the 5th Concession, east of. e,st line of 22, easterly to the north Townline. TILBURY EAST TOWNSHIP

Folling Division No. 1 - Comprising south halves of lots 8, 9 and 10, Con. 6; lots 8, 9 and 10 in the 7th and 8th Concessions: See Esser (0.(102) lot 7 in the 9th Concession, and all of Middle Road lots both 102/42,43 Tilbury Town north and south of the Middle Boad from lot \$ to lot 19, both inclusive; lot 20 north of the Middle Road and the north half of lot 20 south of Middle Road; lots 10, 11, 12, 13 and 14, in the 8th, 9th and 10th Concessions; and the north half of lots 9 to 14, both inclusive, in the 11th Concession.

- Polling Division No. 2 Comprising all these portions situated south of Jeannette's Greek, of south halves of lots 5 and 6 in the 3rd Concession, south halves of lots situated to the west half of lot 6 and the north halves of lots 14, 15 and 16 in the 3rd Concession; and all the lots and parts of lots in the 4th Concession west of lot 4 and situated to the west of Jeannette's Greek, the north halves of lots 5 and 6, and all the lots and parts of lots west of lot 6 in the 5th Concession; north halves lots 8, 9 and 10, and lots 11, 12 and 13, Concession 6; lots 11, 12 and 13, Concession 7; and all the lots in the northerly range and the northerly halves of all lots in the southerly range of Hiddle Boad lots situated to the west of lot 20.
- 65 Polling Division No. 3 - Comprising all those portions of lots 1, 2, 3 and 4 in the 4th Concession situate to the south of Jeannette's Greek; lots 1, 2, 3 and 4 and the south halves of lots 5 and 6 in the 5th Concession; all the lands in the 6th. 7th and 8th Concessions east of lot 8, and all the land in the 9th and 10th Concessions east of lot 7.
- Polling Division No. 4 Comprising lots 1, 2, 3, and 4 in the 66 11th Concession, lots 1 and 2 in the 12th Concession, all the lots in both northerly and southerly ranges of the Middle Boad Lands east of lot 8, and all the land in the 13th and 14th Concessions east of low 7, and all the lands in the 15th and 16th Concessions east of lot 8.

PROVINCE OF ONTARIO

120 DISTRICT OF KENT

Enumeration Area

TILBURY EAST TOWNSHIP (Con.)

67

- Polling Division No. 5 Comprising the south halves of all the lots in the southerly range of the Middle Road, lots west of lot **Mo** all the lands in the 6th, 7th, 8th, 9th, 10th and 11th Concessions west of lot 14; and the northerly halves of lots 16 and 17 and the whole of lot 18 in the 12th Concession.
- 68 Polling Division No. 6 Comprising all the lands in the 1st and 2nd Concessions, and all the lands situated to the north of Jeannette's Creek in the 3rd and 4th Concessions; and the north halves of all the lots in the 3rd Concession or parts thereof of Jeanette's Creek and east of lot 14.
- 69 Polling Division No. 7 Comprising all the Talbot Road range of lots in the Township of Tilbury East. Polling Division No. 8 -Comprising the south halves of all the lots in the 11th Concession from lot 8 to lot 14 inclusive; all the lots numbered from 7 to 15, both inclusive, and the south halves of lots 16 and 17 in the 12th Concession; all the lands on the 13th and 14th Concessions west of lot 6, and the lands in the 15th Concession west of lot 7.

CHATHAM CITY

Polling Division No. 14 - The area included within a line-70-82 described as commencing at the intersection of Forest Street and 47-57 St. Clair Street; thence northwesterly along St. Clair Street to the northerly City Limits; thence northeasterly along the northerly City Limits to Victoria Avenue; thence southeasterly elong Victoria Ave., to Amelia Street; thence southwesterly along Amelia Street to Florence Street; thence southeasterly along Florence Street to Forest Street; thence southwesterly along Forest Street to the point of commencement. - Polling Division No. 1B - The area included within a line described as commencing et the intersection of Forest Street and Victoria Avenue; thence southeasterly along St. Clair Street to Grand Avenue; thence northeasterly along Grand Avenue to Victoria Avenue; thence northwesterly along Victoria Avenue to Amelia Street; thence southwesterly along Amelia Street to Florence Street; thence southeasterly along Florence Street to Forest Street; thence southwesterly along Forest Sareet to the point of commencement.

120 DISTRICT OF KENT

Enumeration Area

OHATHAM CITY (Con.)

71

Polling Division No. 2A - The area included within a line described as commencing at the intersection of Forest Street and Victoria Avenue; thence northwesterly along Victoria Avenue to the northerly Gity Limits; thence northeasterly along the northerly Gity Limits to the easterly Gity Limits; thence southeasterly along the easterly Gity Limits to Forest Street; thence southwesterly along Forest Street to the point of commencement. Polling Division No. 2B - The area included within a line described as commencing at the intersection of Forest Street and Victoria Ave.; thence southeasterly along Victoria Avenue to Grand Avenue; thence northeasterly along Grand Avenue to the easterly Gity Limits; thence northwesterly along the easterly Gity Limits to Forest Street; thence southwesterly along Forest Street to the point of commencement.

72

Polling Division No. 34 - The area included within a line described as commencing at the intersection of St. Clair Street and Grand Avenue, thence southwesterly along Grand Avenue; thence southwesterly

elong Grand Avenue to the westerly City Limits; thence southeasterly along the westerly City Limits to the River Thames; thence sortherly along the River Thames to St. Clair Street; thence northwesterly along St. Clair Street to the point of commencement. Polling Division No. 3844 The area included within a line described as commencing at the intersection of Grand Avenue and St. Clair Street; thence southeasterly to the River Thames; thence easterly along the River Thames to Victoria Avenue; thence northwesterly along Victoria Avenue to Grand Avenue; thence southwesterly along Grand Avenue to the point of commencement. - Polling Division No. 30 - The area included within a line described as commencing at the intersection of Grand Avenue and Victoria Avenue; thence southeasterly along Victoria Avenue to the River Thames; thence northerly along the River Thames to the easterly City Limits; thence northwesterly slong the easterly City Limits to Grand Avenue; thence southwesterly along Grand Avenue to the point of commencement.

120 DISTRICT OF KENT

Enumeration Area

CHATHAM CITY (Oon.)

73

74

1

Polling Division No. 4 - The area included within a line described as commencing at the intersection of Murray Street and Adelaide Street; thence easterly along Adelaide Street to the easterly City Limits; thence northwesterly along the easterly City Limits to the River Thames; thence southwesterly along the River Thames to the foot of Stanley Avenue, thence easterly along Stanley Avenue to Adelaide Street; thence southerly along Adelaide Street to the point of commencement. Polling Division No. 5 - The area included within a line commencing at the intersection of Adelaide Street; and Murray Street;

Street to the easterly City Limits; thence southeasterly along Murray the easterly Oity Limits to McGregor's Creek; thence westerly along McGregor's Creek to the River Thames; thence northerly along the River Thames to the foot of Stanley Avenue; thence easterly along Stanley Avenue to Murray Street; thence along Murray Street southerly to the point of commencement.

Polling Division No. 6 - The area included within a line commencing at the intersection of Adelaide Street with McGregor's Creek; thence easterly along McGregor's Creek to the easterly City Limits; thence coutheasterly along the easterly City Limits to Wellington Street; thence westerly elong Wellington Street to Adelaide Street; thence northerly along Adelaide Street to the point of commencement. Polling Division No. 7 - The area included within a line commencing at the intersection of Adelaide Street with McGregor's Creek; thence westerly along McGregor's Creek to Sixth Street; thence southerly along Sixth Street to Wellington Street; thence easterly along Wellington Street to Adelaide Street; thence along Adelaide Street to the point of commencement. Polling Division No. 8 - The area included within a line commencing at the intersection of Sixth Street with McGregor's Greek; thence westerly along McGregor's Creek to the River Thames; thence westerly slong the River Themes to Fourth Street; thence southerly along Fourth Street to Wellington Street; thence easterly along Wellington Street to Sixth Street; thence northeasterly along Sixth Street to the place of commencement.

120 DISTRICT OF KENT

Enumeration Area

CHATHAM CITY (Con.)

75

76

Polling Division No. 94 - The area included within a line commencingst the intersection of Lacroix Street with the River Thames; thence westerly along the River Thames to the westerly Oity Limits; thence southeasterly along the westerly City Limits to the Canadian Pacific Railway; thence mortheasterly along the northerly limits of the Canadian Pacific Railway to Harvey Street to Lacroix Street; thence northwesterly along Lacroix Street to the point of commencement. Polling Division No. 9B -The area included within a line commencing at the intersection of Lacroix Street with the River Thames; thence easterly along the River Thames to Fourth St.; thence southerly along Fourth . Street to Wellington Street; thence northwesterly along Wellington Street to Third Street; thence northwesterly along Wellington Street to Lacroix Street; thence northwesterly along Wellington Street to Lacroix Street; thence northwesterly along Wellington Street to Third Street; thence northwesterly along Wellington Street to the point of commencement.

Polling Division No. 10A - The area included within a line commencing at the intersection of Lacroix Street and Wellington Street; thence northerly along Wellington Street to Releigh Street; thence southeasterly along Raleigh Street to Hervey Street; thence southwesterly along Harvey Street to Lecroix Street; thence northwesterly along Lacroix Street to the point of commencement. Polling Division No. 10B - The area included within a line commencing at the intersection of Lacroix Street and Harvey Street; thence northeasterly elong Hervey Street to Releigh Street; thence southeasterly along Releigh Street to Lorne Avenue; thence southwesterly along Lorne Avenue to Lacroix Street, northwesterly along Lacroix Street to the point of commencement. - Polling Division "No. 109 - The area included within a line commencing at the intersection of Lacroix Street and Lorne Avenue; thence southwesterly along Lorne Avenue and the production thereof in a straight line to the westerly City Limits; thence northwesterly slong the westerly City Limits to the Canadian Pacific Railway; thence easterly along the Canadian Pacific Railway to Harvey Street; thence northeasterly along Hervey Street to Lacroix Street; thence southeasterly along Lacroix Street to the point of commencement.

Polling Division No. 11A - The area included within a line commencing at the intersection of Raleigh Street and Richmond Street; thence northwesterly along Raleigh Street to Wellington Street; thence easterly along Wellington Street to

120 DISTRICT OF KENT

Enumeration Area

CHATHAM CITY (Con.)

77 (Con.) Centre Street; thence southeasterly along Centre Street to Park Street; thence southwesterly along Park Street to Queen Street; thence northwesterly along Queen Street to Richmond Street; thence southwesterly along Richmond Street to the point of commencement. Polling Division No. 11B - The area included within a line commencing at the intersection of Raleigh Street and Richmond Street; thence southeasterly along Raleigh Street to the Canadian National Railway; thence northeasterly along the Canadian National Railway; thence northeasterly along the Canadian National Railway to Queen Street; thence northwesterly along Queen Street to Richmond Street; thence southwesterly along Richmond Street to the point of commencement.

78

Polling Division No. 12A - The area included within a line commencing at the intersection of Raleigh Street and Lorne Avenue; thence southeasterly along Raleigh Street to the Ganadian National Railway; thence southwesterly along the Ganadian National Railway to Lacroix Street; thence northwesterly along Lacroix Street to Lorne Avenue; thence northcasterly along Lacroix Street to Lorne Avenue; thence northcasterly along Lorne Avenue to the point of commencement. Polling Division No. 12B - The area included within a line commencing at the intersection of Lacroix Street and Lorne Avenue; thence southwesterly along Lorne Avenue and the Production thereof in a straight line of the westerly City Limits; thence southeasterly along the westerly Oity Limits to Park Avenue; thence northeasterly along Park Avenue to Lacroix Street; thence northwesterly along Lacroix Street to the point of commencement.

Polling Division No. 134 - The area included within a line commencing at the intersection of William Street and Wellington Street; thence easterly along Wellington Street to Adelaide Street; thence southerly along Adelaide Street to the Canadian Mational Railway; thence southwesterly along the Canadian National Railway to William Street; thence northerly along William Street to the point of commencement. Polling Division No. 13B - The area included within a line commencing at the intersection of William Street and Wellington Street; thence westerly along Wellington Street to Centre Street; thence southwesterly along Centre Street to Park Street; thence southersterly along Queen Street to William Street; thence northerly easterly along Queen Street to William Street; thence northerly along William Street to the point of commencement.

79

PROVINCE OF ONTARIO

120 DISTRICT OF KENT

Enumeration Area

CHATHAM CITY (Oon.)

80

Polling Division No. 14A - The area included within a line commencing at the intersection of Wellington Street and Prince Street: thence easterly along Wellington Street to the easterly City Limits; thence southeasterly along the easterly City Limits to the Canadian National Railway; thence southwesterly along the Canadian National Railway to Foster Street; thence northerly along Toster Street to Park Street; thence westerly along Park Street to Prince Street; thence northerly along Prince Street to the point of commencement. The area included within a line commencing at the intersection of Wellington Street and Prince Street; thence westerly along Wellington Street to Adelaide Street; thence southerly along Adelaide Street to the Canadian National Railway; thence northeasterly along the Canadian National Bailway to Poster Street; thence northerly along Foster Street to Park Street; thence westerly along Park Street to Prince Street; thence northerly along Prince Street to the point of commencement.

Polling Division No. 15 - The area included within a line 81 commencing at the intersection of Queen Street and William Street; thence southeasterly along Queen Street to the southerly City Limits; thence northeasterly along the southerly City Limits to the Easterly City Limits; thence northwesterly along the easterly City Limits to Park Avenue Mast; thence northeasterly along Park Avenue East to the easterly City Limits; thence northwesterly along the easterly City Limits to the Canadian National Railway; thence southwesterly along the Canadian National Bailway to William Street; thence southerly along William Street to the point of commencement. Polling Division No. 16 - The area included within a line commencing at the intersection of Queen Street with the Canadian National Railway; thence southeasterly along Queen Street to the southerly City Limits; thence southwesterly along the southerly City Limits to the westerly City Limits; thence northwesterly slong the westerly City Limits to the Canadian National Bailway; thence northeasterly along the Canadian National Reilway to the point of commencement.

(18

4

120 DISTRICT OF KENT

Enumeration Area

OHATHAM CITY (Con.)

82

Polling Division No. 17A - The area included within a line commencing at the intersection of St. Clair Street with Popler Street; thence northwesterly along St. Clair Street to the northerly City Limits; thence southwesterly along the northerly City Limits to the westerly Oity Limits; thence southeasterly along the westerly City Limits to Poplar Street; thence northeasterly along Poplar Street to the point of commencement. Polling Division No. 17B - The area included within a line commencing at the intersection of St. Clair Street and Poplar Street; thence southeasterly along St. Clair Street to Grand Avenue; thence southwesterly along Grand Avenue to the westerly City Limits; thence northwesterly along the westerly City Limits to Poplar Street; thende northeasterly along Poplar Street to the point of commencement.

BLENHEIM TOWN

83.44 Polling Division No. 1 - Comprises all that portion of the Town lying south of Talbot and Marlborough Street and West of Ohatham Street. Polling Division No. 2 - Comprises all that 22-33 portion of Ward No. Two lying north of Marlborough Street and northwest of Talbot Street, from Marlborough Street to Chatham Street, and northwest of Ohurch Street, including the southeast half of the west half of lot No. 11. 1st Concession, E.C.R.

Sh: Polling Division No. 3 - Comprises all that portion of Ward No. Two lying northerly of Talbot Street from the easterly limits of the said ward to Chatham Street; thence easterly of said Chatham Street from Talbot Street to Church Street and -southerly of said Church Street, and the east half of the west half of lot No. 11, at Concession E.C.R. - Polling Division No. 4 - Comprises all that portion of the Town lying south of Talbot Street, and northeast of Chatham Street,

RIDGETOWN TOWN

85-88 Polling Division No. 1 - Comprising all of the First Ward of the Town of Ridgetown.

86 Polling Division No. 2 - Comprising all of the Second Ward of 34.39 the Town of Ridgetown.

PROVINCE OF OWTARIO

120 DISTRICT OF KENT

Enumeration Area	
	RIDGNTOWN TOWN (Con.)
87	Polling Division No. 3 - Comprising all of the Third Ward of the Town of Ridgetown.
88	Pobling Division No. 4 - Comprising all of the Fourth Ward of the Town of Ridgetown.
	WALLACKBURG TOWN
89-91 1-12	Polling Division No. 1 - Comprising all that portion of St. George's Ward lying south of Sophia Avenue and east of Lafontaine and Forke Streets and north of James Street, including all that part of the said Town known as East Wallaceburg. Polling Division No. 2 - Comprising all that pertion of St. George's Ward lying south of Sophia and west of Lafontaine and Worke Streets and east of Oreek Street.
90	Pelling Division No. 3 - Comprising all that portion of St. James' Ward north of Dufferin Avenue and west of Greek Street. Pelling Division No. 4 - Comprising all that part of St. James' Ward lying south of Dufferin Avenue, and including lot lettered "A" according to plan number 118, Johnson's survey of a part of the said Town.
91	Polling Division No. 5 - Comprising all that portion of St. Andrew's Ward lying west of Herbert Street and the continuation of Herbert Street from Wallace Street to the River Sydenhem and west of the easterly limit of the lots in the Tassie Survey, Plan Number 343, and west of the said easterly limit of the Tassie survey when extended southerly in a straight line to the southerly limit of the Corporate limits of the said Town. Polling Division No. 6 - Comprising all that portion of St. Andrew's WARK lying east of Herbert Street and the continuation of Herbert Street from Wallace Street to the River Sydenham and east of the easterly limit of the lots in the Tassie Survey, Plan Numbered 343, and east of the said easterly limit of the Tassie Survey when extended southerly in a straight line to the southerly limit of the said easterly limit of the Tassie Survey when extended southerly in a straight line to the southerly limit of the said Town.

ł

(20

à

1

4

PROVINCE OF ONTARIO

120 DISTRICT OF KENT

Enumeration Area

?

ļ

ERIEAU VILLAGE

- 92,22.35 Polling Division No. 1 Comprising all of the Village of Ericau. ERIE BEACH VILLAGE
- 93 Polling Division No. 1 Comprising all of the Incorporated Village of Erie Beach.

HIGHGATE VILLAGE

94 70 #6 Polling Division No. 1 - Comprising all of the Incorporated Villege of Highgate.

95 Indian Reserve. - MORAUIAN

THAMESVILLE - LAMBTON Co., 122/67, 15-20

WHEATLEY - 103/52

Anny Barrack Cataraqui Wd Tite di Pont

106 Ip. 28-33 Ip.

CENSUS 1931

PROVINCE OF ONTARIO

121 DISTRICT OF KINGSTON CITY

1-30

Enumeration Area

2

SYDENHAM WARD

Polling Division No. 1 + Comprising the area bounded as follows: Commencing at the point' where the centre line of William Street intersects the water's edge of Kingston Harbor, thence northwesterly along the centre line of William Street to its intersection with the centre line of Ontario Street, thence southwesterly along the centre line of Ontario Street to its intersection with the centre line of Barl Street, thence northwesterly along the centre line of Earl Street to its intersection with the centre line of Barrie Street, thence southerly along the centre line of Barrie Street to its intersection of the centre line of Bagot Street produced, thence northeasterly along the centre line of Bagot Street to its intersection with the centre line of Gore Street, thence southeasterly along the centre line of Gore Street to the water's edge, thence northerly along the water's edge to the point of beginning.

Polling Division No. 2 - Comprising the area bounded as follows: Commencing at the point where the centre line of Gore Street intersects the water's edge of Kingston Harbor, thence northwesterly along the centre line of Gore Street to the intersection of the centre line of Bagot Street, thence southwesterly along the centre line of Bagot Street to the intersection of the centre line of Barrie Street, thence southerly along the centre line of Barrie Street, thence southerly along the centre line of Barrie Street, to the intersection of the centre line of King Street, thence northeasterly along the centre line of King Street to the intersection of the centre line of king Street to the intersection of the centre line of Emily Street, thence southerly along the centre line of Emily Street to the water's edge, thence northerly along the water's edge to the point of beginning.

Polling Division No. 3 - Comprising the area bounded as follows: Commencing at the point where the centre line of Emily Street intersects the water's edge of Kingston Harbor, thence northwesterly along the centre line of Emily Street to the intersection of the centre line of King Street, thence southwesterly along the centre line of King Street to the intersection of the centre line of Barrie Street, thence northerly along the centre line of Barrie Street to the intersection of the centre line of Barrie Street to the intersection of the centre line of the centre line of the intersection of the centre line of the intersection of the centre line of Union Street, thence westerly along the centre line to Union Street, to the intersection of the centre line of Arch Street

inite and the second

PROVINCE OF ONTARIO

121 DISTRICT OF KINGSTON CITY

Enumeration Area

SYDENHAM WARD (Con.)

4

3 (Con.) produced, thence southerly along the centre line of Arch Street to the intersection of the centre line of Stuart Street. thence southwesterly along the centre line of Stuart Street to the intersection of the centre line of University Avenue (Lower Gordon Street), thence southerly along the centre line of University Avenue produced to the water's edge, thence essterly along the water's edge to the point of beginning.

> Polling Division No. 4 - Comprising the area bounded as follows: Commencing at the point where the centre line of Stuart Street intersects the centre line of University Avenue, thence northerly along the centre line of University Avenue to its intersection with the centre line of Earl Street, thence easterly along the centre line of Earl Street to its intersection with the centre line of Division Street, thence southerly along the centre line of Division Street to its intersection with the centre line of Union Street, thence easterly along the centre line of Union Street to its intersection with the centre line of Arch Street, thence southerly along the centre line of Arch Street to its intersection with the centre line of Stuart Street, thence westerly along the centre line of Stuart Street to the point of beginning. Polling Division No. 5 - Comprising the area bounded as follows: Commencing at the point where the centre line of Union Street produced intersects the centre line of Barrie Street, thence northerly along the centre line of Barrie Street to its intersection with the centre line of Rerl Street, thence westerly along the centre line of Earl Street to its intersection with the centre line of Division Street. thence southerly along the centre of Division Street to its intersection with the centre line of Union Street, thence easterly along the centre line of Union Street to point of beginning.

ONTARIO WARD

Polling Division No. 6 - Comprising the area bounded as follows: Commencing at the poing where the centre line of William Street intersects with the centre line of Ontario. thence southwesterly along Ontario Street to its intersection with the centre line of Earl Street, thence westerly along the centre line of Earl Street to its intersection with centre line of Barrie Street, thence northerly along the attre line of Barrie Street to its intersection with the centre line of Williem Street, thence easterly along the centre line of William Street to the point of beginning.

PROVINCE OF ONTARIO

121 DISTRICT OF KINGSTON CITY

Enumeration

- Area
- 6

7

8

ONTARIO WARD (Con.) Polling Division No. 7 - Comprising the area bounded as follows: Commencing at the point where the centre line of William Street intersects the centre line of Bagot Street, thence westerly along the centre line of William Street to its intersection with the centre line of Barrie Street, thence northerly along the centre line of Barrie Street to its intersection with the centre line of Barrie Street to its intersection with the centre line of Brock Street, thence easterly along the centre line of Brock Street to its intersection with the centre line of Bagot Street, thence southwesterly along the centre line of Bagot Street to the point of beginning.

Polling Division No. 8 - Comprising the area bounded as follows: Commencing at a point where the centre line of William Street intersects the water's edge of Kingston Harbor, thence westerly along the centre line of William Street to its intersection with the centre line of Bagot Street; thence northerly along the centre line of Bagot Street to its intersection with the centre line of Clarence Street, thence easterly slong the centre line of Clarence Street to the water's edge, thence southerly along the water's edge to the point of beginning. Polling Division No. 9 - Comprising the area bounded as follows: Commencing at the point where the centre line of Clarence Street intersects the water's edge of Kingston Harbor, thence westerly along the centre line of Clarence Street to its intersection with the centre line of Brock Street, thence easterly along the centre line of Brock Street to the water's edge, thence southerly along the water's edge to the point of beginning.

Polling Division No. 10 - Comprising the area bounded as follows: Commencing at a point where the centre line of Barrie Street intersects the centre line of Earl Street? thence northerly along the centre line of Barrie Street to its intersection with the centre line of Johnston Street, thence westerly along the centre line of Johnston Street to its intersection with the centre line of Aberdeen Street, thence southerly along the centre line of Aberdeen Street to its intersection with the centre line of Earl Street, thence easterly along the centre line of Earl Street to the point of beginning. Polling Division No. 11 - Comprising the area bounded as follows: Commencing at a point where the centre line of Barrie Street intersects the centre line of Johnston Street, thence northerly along the centre line of Barrie Street to its intersection with the centre line of Brock Street, thence westerly along the centre line of Brock St., to its intersection with the centre line of University Avenue, thence

PROVINCE OF ONTARIO

121 DISTRICT OF KINGSTON CITY

Enumeration Area

CNTARIO WARD (Oon.)

g (Con.)

southerly along the centre line of University Avenue to its intersection with the centre line of Earl Street, thence easterly along the centre line of Earl Street to its intersection with the centre line of Aberdeen Street, thence northerly along the centre line of Aberdeen Street to its intersection with the centre line of Johnston Street; thence easterly along the centre line of Johnston Street; thence of beginning.

ST. LAWRENCE WARD

Polling Division No. 12 - Comprising the area bounded as follows: Commencing at the point where the centre line of Brock Street intersects the water's edge of Kingston Harbor, thence westerly elong the centre line of Brock Street to its intersection with the centre line of Bagot Street, thence northerly along the centre line of Bagot Street to its intersection with the centre line of Princess Street, thence easterly along the centre line of Princess Street to the water's edge, thence southerly along the water's edge to the point of beginning. Polling Division No. 13 - Comprising the area bounded as follows: Commencing at the point where the centre line of Brock Street intersects the centre line of Bagot Street, thence westerly along the centre line of Brock Street to its intersection with the centre line of Barrie Street, thence northerly along the centre line of Barrie Street to its intersection with the centre line of Princess Street, thence easterly along the centre line of Princess Street to itd intersection with the centre line of Bagot Street, thence southerly along the centre line of Bagot Street to the point of beginning. /No.14 - Comprising the area bounded as follows: Commencing at a point where the centre line of Brock street intersects the centre line of Barrie Street, thence westerly along the cantre line of Brock Street to its intersection with the centre line of University Avenue, thence northerly along the centre line of University Avenue to its intersection with the centre line of Princess Street, thence easterly along the centre line of Princess Street to its intersection with the centre line of Barrie Street; thence southerly along the centre line of Barrie Street to the point of beginning.

PROVINCE OF ONTARIO

121 DISTRICT OF KINGSTON CITY

Enumeretion Area

ST. LAWRENCE WARD (Con.)

10

11

Polling Division No. 15 - Comprising the area bounded as follows: Commencing at a point where the centre line of Princess Street intersects the centre line of Clergy Street, thence westerly along the centre line of Princess Street to its intersection with the centre line of Division Street, thence northerly along the centre line of Division Street to its intersection with the centre line of Colborne Street, thence easterly along the centre line of Colborne Street to its intersection with the centre line of Clergy Street, thence southerly along the centre line of Mergy Street to the point of beginning. Polling Division No. 16 - Comprising the area bounded as follows: Commoncing at a point where the centre line of Colborne Street intersects with the centre line of Main Street, thence westerly along the centre line of Colborne Street to its intersection with the centre line of Division Streety thence northerly along the centre line of Division Street to its intersection with the centre line of York Street? thence southeasterly along the centre line of York Street to its intersection with the centre line of Raglan Road, thence westerly along the centre line of Raglan Road to its intersection with the centre line of Main Street, thence southeasterly and southerly along the centre line of Main Street to the point of beginning.

Polling Division No. 17 - Comprising the area bounded as follows: Commencing at a point where the centre line of Colborne Street intersects the centre line of Sydenham Street, thence northerly along the centre line of Sydenham Street to its intersection with the centre line of Ordnance Street, thence westerly and northwesterly along the centre line of Ordnance Street to its intersection with the centre line of Raglan Road, thence westerly along the centre line of Raglan Road to its intersection with the centre line of Main Street; thence southeasterly and southerly along . the centre line of Main Street to its intersection with the centre line of Colborne Street, thence easterly along the centre line of Colborne Street to the point of beginning.

Division pt. see 22-26.

PROVINCE OF ONTARIO

121 DISTRICT OF KINGSTON CITY

Enumeration

Area

ST LAWRENCE WARD (Oon.)

12

Polling Division No. 18 - Comprising the area bounded as follows: Commencing at a point where the centre line of Princess Street intersects the centre line of Montreal Street. thence westerly along the centre line of Princess Street to its intersection with the centre line of Olergy Street, thence northerly along the centre line of Clergy to its intersection with the centre line of Colborne Street, thence easterly along the centre line of Colborne Street to its intersection with the centre line of Sydenham Street, thence northerly along the centre line of Sydenham Street to its intersection with the centre line of Ordnance Street, thence easterly along the centre line of Ordnance Street to its intersection with the centre line of Montreal Street, thence southerly along the centre line of Montreal Street to the point of beginning. Polling Division No. 19 - Comprising the area bounded as follows: Commencing at a point where the centre line of Princess intersects the water's edge of Kingston Harbor, thence westerly along the centre line of Princess Street to its intersection with the centre line of Montreal Street, thence northerly along the centre line of Montreel street to its intersection with the

centre line of Queen street, thence easterly along the centre line of Queen street to the water's edge, thence southerly along the water's edge to the point of beginning.

CATARAQUI WARD

13 / 15

Tete & Jont Bereck

Polling Division No. 20 - Comprising the area bounded as follows: Commencing at a point where the centre line of Queen Street intersects the water's edge of Kingston Harbor, thence westerly slong the centre line of Queen Street to its intersection with the centre line of Montreal street, thence northerly along the centre line of Montreal street to its intersection with the centre line of Ordnance street, thence easterly along the centre line of Ordnance street, thence southerly along the centre line of Ordnance street, thence southerly along the centre line of Bagot street, thence southerly along the centre line of Bagot street to its intersection with the centre line of Bagot street to its intersection with the centre line of Barrack street, thence easterly along the centre line of Barrack street, thence easterly along the centre line of Barrack street to its intersection with the centre line of Barrack street to its intersection with the centre line of Barrack street to its intersection with the centre line of Wellington street, thence northerly along the centre line of Bay Street, thence easterly along the centre line of Bay Street, thence easterly along the centre line of Bay Street

PROVINCE OF ONTARIO

121 DISTRICT OF KINGSTON CITY

Enumeration Area

CATARAQUI WARD (Con.)

(13) Oon.

to the water's edge, thence southerly along the water's edge to the point of beginning. Polling Division No. 21 - Comprising the eres bounded as follows: Commencing at a point where the centre line of Wellington street intersects with the centre line of Barrack street, thence northerly along the centre line of Wellington street to its intersection with the centre line of Bay street, thence westerly along the centre line of Bay street to its intersection with the centre line of Montreal Street, thence southerly along the centre line of Montreal street to its intersection with the centre line of Ordnance street, thence easterly along the centre line of Ordnance street to its intersection with the centre line of Begot street. thence southerly along the centre line of Bagot street to its intersection with the centre line of Barrack street, thence easterly along the centre line of Barrack street to the point of beginning.

Polling Division No. 22 - Comprising the area bounded as follows: Commencing at a point where the centre line of Bay street intersects the water's edge of theGreat Catarequi River, thence westerly along the centre line of Bay street to its intersection with the centre line of Montreal street, thence northerly along the centre line of Montreal street to its intersection with the centre line of Raglan Road, thence easterly along the centre line of Raglan Road, thence easterly along the centre line of Raglan Road to its intersection with the centre line of Rideau street, thence southerly along the centre line of Rideau street, thence southerly along the centre line of Rideau street, thence southerly elong the centre line of Rideau street to its intersection with the centre line of North street, thence easterly along the centre line of North Street to the water's edge of the Great Cetarequi River, thence southerly along the water's edge to the place of beginning.

Polling Division No. 23 - Comprising the area bounded as follows: Commencing at a point where the centre line of Raglan Road intersects the centre line of Rideau street, thence westerly along the centre line of Raglan Road to its intersection with the centre line of Montreal street, thence northerly along Montreal street to its intersection with the centre line of Charles street, thence easterly along the centre line of Charles street to its intersection with the centre line of Charles street to its intersection with the centre line of Rideau street, thence southerly along the centre line Rideau street to the place of beginning.

 $\sum_{i=1}^{n}$

15

14

PROVINCE OF ONTARIO

121 DISTRICT OF KINGSTON CITY

Enumeration Area

CATARAQUI WARD (Con.)

16

Polling Division No. 24 - Comprising the area bounded as follows: Commencing at a point where the centre line of North street produced intersects with the water's edge of the Great Cataraqui River, thence westerly along the said centre line of North street to its intersection with the centre line of Rideau street, thence northerly along the centre line of Charles street, thence westerly along the centre line of Charles street, thence westerly along the centre line of Charles street to its intersection with the centre line of Charles street to its intersection with the centre line of Charles street, thence northerly along the centre line of Montreal street, thence northerly along the centre line of Montreal street to its intersection with the northerly limits of the City of Kingston, thence easterly along said limit to its intersection with the water's edge of the Great Cateraqui River, thence southerly along the water's edge to the point of beginning.

FRONTENAC WARD

17~ 21

Polling Division No. 25 - Comprising the area bounded as follows: Commencing at a point where the centre line of Stephen street intersects with the centre line of Montreal street. thence westerly along the centre line of Stephen street to its intersection with the westerly limits of the City of Kingston on Division Street, thence northerly along the said westerly limits of the City of Kingston on Division street to its intersection with the northerly limit of the said city, thence easterly along the northerly limit of the said city to its intersection with the centre line of Montreal street, thence southerly along the centre line of Montreal street to the point of beginning. Polling Division No. 26 - Comprising the area bounded as follows: Commencing at a point where the centre line of Montreal street integeects the centre line of Charles street, thence northerly along the centre line of Montreal street to its intersection with the centre line of Stephen street, thence westerly along the centre line of Stephen street to its intersection with the centre line of Division street, thence southerly along the centre line of Division street to its intersection with the centre line of Adelaido street produced, thence easterly along the centre line of Adelaide street to its intersection with the centre line of Patrick street, thence southerly along the centre line of Patrick street to its intersection with the centre line of Charles street produced, thence casterly along the centre line of Charles street to the place of beginning.

MINSUS 1931

PROVINCE OF ONTARIO

121 DISTRICT OF KINGSTON CITY

humeration Area	
	• FRONTENAC WARD (Con.)
18	Polling Division No. follows: Commencing Montreal street inte thence northerly alo
	its intersection with westerly along the co- where the centre line the centre line of Patric centre line of Patric centre line of Raglan line of Raglan Road
· 19	Polling Division No. follows: Commencing Montreal Street inter thence northerly alor its intersection with westerly along the con- section with the cent southerly along the con-

20

No. 27 - Comprising the area bounded as ing at a point where the centre line of atersects the centre line of Raglan Road. along the centre line of Montreal street to with the centre line of Charles street, thence e centre line of Charles street to a point line of Charles street produced intersects f Patrick street, thence southerly along the trick street, to its intersection with the glan Road, thence easterly along the centre ed to the point of beginning.

División per 10, 22-26

Polling Division No. 28 - Comprising the area bounded as follows: Commencing at a point where the centre line of Montreal Street intersects the centre line of Ordnance street, thence northerly along the centre line of Montreal street to its intersection with the centre line of Raglan Road, thence westerly along the centre line of Raglan Road to the intersection with the centre line of Patrick street, thence southerly along the centre line of Patrick street, thence southerly along the centre line of Balaclava street, thence its intersection with the centre line of Balaclava street, thence southers along the centre line of Balaclava street, thence its intersection with the centre line of Sydenham street, thence southerly along the centre line of Sydenham street, thence street along the centre line of Ordnance street, thence easterly along the centre line of Ordnance street to its intersection with the centre line of Ordnance street to its intersection with the centre line of Ordnance street, thence easterly along the centre line of Ordnance street, thence southerly along the centre line of Ordnance street to its intersection with the centre line of Ordnance street,

Polling Division No. 29 ~ Comprising the area bounded as follows: Commencing at a point where the centre line of Ordnance street intersects the centre line of Sydenham street, thence northerly along the centre line of Sydenham street, thence northwesterly along the centre line of Balaclava street, thence northwesterly along the centre line of Balaclava street to its intersection with the centre line of Patrick street, thence northwesterly along the centre line of Patrick street, thence northerly along the centre line of Patrick street, thence northerly along the centre line of Patrick to its intersection with the centre line of Quebec street, thence westerly along the centre line of Quebec Street to its intersection with the centre line of Barrie street, thence southerly along the centre line of Barrie street to its intersection with the centre line of Barrie street to its intersection with the centre line of Barrie street to its

PROVINCE OF ONTARIO

121 DISTRICT OF KINGSTON CITY

Enumeration Area

21

FRONTENAC WARD (Con.)

- 20 (Con.) westerly along the centre line of Raglan Road to its intersection with the centre line of York streat, thence southeasterly along the centre line of York street to its intersection with the centre line of Ordnance street, thence easterly along the centre line of Ordnance street to the point of beginning.
 - Polling Division No. 30 Comprising the errer bounded as follows: Commencing at a point where the centre line of Quebec street intersects the centre line of Petrick street. thence westerly along the centre line of Quebec street to its intersection with the centre line of Division street, thence northerly along the westerly line of the city of Kingston on Division street to its intersection with the centre line of Adelaide street, thence easterly along the centre line of Adelaide street to its intersection with the centre line of Patrick street, thence southerly along the centre line of Patrick street to the point of beginning, Pelling Division No. 31 - Comprising the area bounded as follows: Commencing at a point where the centre line of Barrie street intersects the centre line of Raglan Road, thence northerly elong the centre line of Barrie street to its intersection with the centre line of Quebec street, thence westerly along the centre line of Quebec street to its intersection with the centre line of Division street, thence southerly along the centre line of Division street to its intersection with the centre line of York street, thence southeseterly along the centre line of York street, to its intersection with the centre line of Raglan Road, thence easterly along the centre line of Raglan Road to the point of beginning.

Kidean Ward 22 - 26

Polling Division No. 32 - Comprising the area bounded as follows: Commencing at a point where the centre line of Division street intersects the centre line of Sixth street, thence northerly along the centre line of Division street to its intersection with the northerly limits of the city of Kingston produced, thence westerly along the said limit of said city to its intersection with the centre line of Alfred street produced, thence southerly along the centre line of Alfred street to its intersection with the centre line of Pine street produced, thence easterly along the centre line of Pine street

PROVINCE OF ONTARIO

121 DISTRICT OF KINGSTON CITY

Enumeration Area

23

24

٦

FROMTHINAC MARD (Con.)

Division see 19-

22 (Con.)

Son.) to its intersection with the centre line of Ohatham street produced, thence southerly along the centre line of Ohatham street to its intersection with the centre line of Sixth street, thence easterly along the centre line of Sixth to the point of beginning. Polling Division No. 34 - Comprising the area bounded as follows: Commencing at a point where the centre line of Alfred street intersects the centre line of Princess street, thence northerly along the centre line of Alfred street to its intersection with the centre line of Pine Street produced, thence easterly along the centre line of Pine street to its intersection with the centre line of Ohatham street produced, thence southerly along the centre line of Ohatham street produced to its intersection with the centre line of Pine street produced, thence southerly along the centre line of Ohatham street produced to its intersection with the centre line of Pine street produced, thence southerly along the centre line of Ohatham street produced to its intersection with the centre line of Pine street Princess Street, thence westerly along the centre line of Princess street to the point of beginning.

Polling Division No. 33 - Comprising the area bounded as follows: Commencing at a point where the centre line of Division street intersects the centre line of Princess street, thence northerly along the centre line of Division street to its intersection with the centre line of Sixth street produced, thence westerly along the centre line of Sixth street to its intersection with the centre line of Chatham street, thence southerly along the centre line of Chatham street to its intersection with the centre line of Chatham street, thence southerly along the centre line of Chatham street to its intersection with the centre line of Princess street, thence easterly along the centre line of Princess street to the point of beginning.

Polling Division No. 35 - Comprising the area bounded as follows: Commencing at a point where the centre line of Alfred Street intersects the centre line of Princess street, thence northerly along the centre line of Alfred street to its intersection with the northerly limits of the city of Kingston, thence westerly along said northerly limit of said city to its intersection with the centre line of Nelson street produced, thence southerly along the centre line of Nelson street do its intersection with the centre line of Nelson street do its intersection with the centre line of York street produced, thence easterly along the centre line of York street to its intersection with the centre line of Albert street produced, thence southerly along the centre line of Albert street to its intersection with the centre line of Albert street to its intersection with the centre line of Princess street, thence easterly along the centre line of Princess street, thence easterly along the centre line of Princess street, thence easterly along the centre line of Street to the point of beginning. Polling Division No. 36 -Comprising the area bounded as follows: Commencing at a point

PROVINCE OF ONTARIO

121 DISTRICT OF KINGSTON CITY

Enumeration Area

25

FRONTENAC WARD (Oon.)

24 (Con.) where the centre line of Albert Street intersects the centre line of Princess Street, thence northerly along the centre line of Albert street to its intersection with the centre line of York street, thence westerly along the centre line of York street to its intersection with the centre line of Nelson street, thence northerly along the centre line of Nelson street to its intersection with the northerly limits of the city of Kingston (concession street), thence westerly along the said northerly limits of said city to its intersection with the centre line of Princess street, thence southeasterly along the centre line of Princess street to the point of beginning.

> Polling Division No. 37 - Comprising the area bounded as follows; Commencing at a point where the centre line of Johnston street intersects with the centre line of Victoria street, thence northerly along the centre line of Victoria street to its intersection with the centre line of Princess street, thence northwesterly along the centre line of Princess street to its intersection with the western limits of the city of Kingston, thence southerly along the western limits of the said city to its intersection with the centre line of Johnston street, thence easterly along the centre line of Johnston street to the point of beginning. Polling Division No. 38 - Comprising the area bounded as follows: Commencing at a point where the centre line of Albert street intersects the centre line of Brock street. thence northerly along the centre line of Albert street to its intersection with the centre line of Princess street, thence westerly along the centre line of Princess street to its intersection with the centre line of Victoria street, thence southerly along the centre line of Victoria street to its intersection with the centre line of Brock Street, thence easterly along the centre line of Brock street to the point of beginning.

26

Polling Division No. 39 - Comprising the eres bounded as follows: Commencing at a point where the centre line of Brock street intersects the centre line of University Avenue, thence westerly along the centre line of Brock street to its intersection with the centre line of Albert street, thence northerly clong the centre line of Albert street to its intersection with the centre line of Princess street, thence easterly along the

γł

121 DISTRICT OF KINGSTON CITY

Enumeration Area

FRONTENAC WARD (Con.)

26 (Oon.)

(.) centre line of Princess street to its intersection with the centre line of University avenue, thence southerly along the centre line of University avenue to the point of beginning. Polling Division No. 40 - Comprising the area bounded as follows: Commencing at a point where the centre line of University avenue intersects centre line of Johnston street, thence northerly along the centre line of University avenue to its intersection with the centre line of Brock street, thence westerly along the centre line of Brock street; thence southerly along the centre line of Victoria street; thence southerly along the centre line of Victoria street; thence southerly along the centre line of Victoria street; thence southerly along the centre line of Johnston street, thence southerly along the centre line of Johnston street, thence southerly along the centre line of Johnston street, thence easterly along the centre line of Johnston street, thence cost of the centre line of Johnston street to the point of beginning.

VICTORIA WARD

27 _ 30

Polling Division No. 41 - Comprising the area bounded as follows: Commencing at a point where the centre line of University evenue (Lower Gordon street) intersects the water's edge of Kingston Harbor, thence northerly along the centre line of University avenue to its intersection with the centre line of Stuart street, thence westerly along the centre line of Stuart street to its intersection with the centre line of University avenue, thence northerly along the centre line of University avenue, thence northerly along the centre line of University avenue to its intersection with the centre line of University avenue to its intersection with the centre line of University avenue to its intersection with the centre line of Union street, thence westerly along the centre line of Union street to its intersection with the centre line of Albert street, thence southerly along the centre line of Albert street and the centre of Albert street produced to the water's edge, thence along the water's edge to the point of beginning.

28

Polling Division No. 42 - Comprising the area bounded as follows: Commencing at a point where the centre line of Albert street produced intersects the water's edge, thence northerly along the centre line of Albert street to its intersection with the centre line of Union street, thence westerly along the centre line of Union street to its intersection with the centre line of Centre street to its intersection with the centre line of Centre street, thence southerly along the centre line of Centre street to its intersection with the centre line of Centre street to its intersection with the centre line of Centre street to its

PROVINCE OF ONTARIO

121 DISTRICT OF KINGSTON CITY

Enumeration Area

29

VICTORIA WARD (Con.)

westerly along the centre line of King Street to its inter-28 (Oon.) section with the centre line of Morton street produced, thence southerly along the centre line of Morton street to the water's edge, thence easterly along the water's edge to the point of beginning. Polling Division No. 43 - Comprising the area bounded as follows: Commencing at a point where the centre line of Morton street intersects the water's edge of Kingston Herbor, thence northerly along the centre line of Morton street to its intersection with the centre line of King street, thence easterly along the centre line of King Street to its intersection with the centre line of Centre streat, thence northerly along the centre line of Centre Street to its intersection with the centre line of Union street, thence westerly along the centre line of Union street to the westerly limits of the city of Kingston, thence southerly along said westerly limits of said city to the water's edge, thence easterly along the water's edge to the point of beginning.

> Polling Division No. 44 - Comprising the area bounded as follows: Commencing at a point where the centre line of Collingwood street intersects the centre line of Union street. thence northerly along the centre line of Collingwood street to its intersection with the centre line of Marl Street, thence easterly along the centre line of Marl street to it * intersection with the centre line of Albert street, thence northerly along the centre line of Albert street to its intersection with the centre line of Johnston street, thence westerly along the centre line of Johnston street to its intersection with the westerly limits of the city of Kingston, thence southerly along the western limit of said city to its intersection with the centre line of Union street, thence essterly along the centre line of Union street to the point of beginning. Polling Division No. 45 - Comprising the area bounded as follows: Commencing at a point where the centre line of Earl street intersects the centre line of University avenue, thence northerly along the centre line of University evenue to its intersection with the centre line of Johnston street, thence westerly along the centre line of Johnston street to its intersection with the centre line of Albert. thence coutherly along the centre line of Albert street to its intersection with the centre line of Earl street, thence easterly elong the centre line of Barl street to the point of beginning.

CINSUS 1931

PROVINCE OF ONTARIO

121 DISTRICT OF KINGSTON CITY

Enumeration Area

VICTORIA WARD

30

31

33 34 Polling Division No. 46 - Comprising the area bounded as follows: Commencing at a point where the centre line of University avenue intersects with the centre line of Union street, thence northerly along the centre line of University avenue to its intersection with the centre line of Earl street, thence wasterly along the centre line of Earl street to its intersection with the centre line of Collingwood street, thence southerly along the centre line of Oollingwood street to its intersection with the centre line of Union street, thence easterly along the centre line of Union street, thence easterly along the centre line of Union street to the point of beginning.

PORTSMOUTH VILLAGE

Comprising all the village of Portsmouth.

32 Ontar

Ontario Hospital.

St. Marys-On-The-Bake. orphanage $\frac{106}{63}$ Penitentiary. 3, Knypton Germal Hayfital - Declinia Wed (Atuait & Resards) Hotel Dien Hospital 13 - Army Barracks (Tite de Pont) Catariqui erd. 6